



# Official Plan

Approved in Part by the Ontario Municipal Board by Order dated October 7, 2008 (Including Region of Peel's modifications and deferrals set out in the Region's Notice of Decision dated January 24, 2008 and appeals to the Ontario Municipal Board)

Office Consolidation September 2020

www.brampton.ca TTY 905-874-2130



# SEPTEMBER 2020 OFFICE CONSOLIDATION OF THE CITY OF BRAMPTON 2006 OFFICIAL PLAN

This is an office consolidation of the City of Brampton 2006 Official Plan, updated to include Region of Peel, Ontario Municipal Board (OMB) and Local Planning Appeal Tribunal (LPAT) decisions and City Council approved Official Plan Amendments as of September 2020.

It is prepared for the purpose of convenience only. For accurate reference, the original Plan as approved by the Region, OMB/LPAT decisions and amendments to the Plan should be consulted.

Parts of the Plan under appeal to the Ontario Municipal Board/Local Planning Appeal Tribunal are outlined on Schedules and/or are identified by a notation in the margin of the Plan with the text highlighted.



### 2006 CITY OF BRAMPTON OFFICIAL PLAN September 2020 Office Consolidation

Brampton City Council adopted this Official Plan on October 11, 2006. The Regional Municipality of Peel partially approved the Plan on January 24, 2008, and it was subsequently partially approved by the Ontario Municipal Board on October 7, 2008.

The Official Plan has been subsequently modified since the October 7, 2008 decision as follows:

- through a series of Decisions that have resolved several of the appeals to the OMB and the LPAT;
- In accordance with Section 5.3.1 of the Official Plan and Section 26(1) of the Planning Act, the Places to Grow Act and input received at Council, City Council directed City staff to undertake a review of the Official Plan to conform to Places to Grow Growth Plan for the Greater Golden Horseshoe; and,
- Amendments made to reflect Council approved Official Plan Amendments.

### **Approvals**

This Office Consolidation of the Official Plan incorporates the following amendments:

OPA#	Section Amended	Date in Effect
2006-003	Amends Schedules A2 and E	March 13, 2007
2006-004	Amends Schedule A2	April 30, 2007
	Amends Secondary Plan 28 (Sandringham-Wellington)	
2006-005	Amends Section 4.3.1.9	June 13, 2007
	• Amends Secondary Plan 2 (Northwest Sandalwood)	
2006-006	Amends Schedule A2	August 30, 2007
	Amends Secondary Plan 45 (Credit Valley)	
	Adds Part III Block Plan Sub Area 45-4	
2006-008	Amends Schedules B and B1	October 15, 2007
	Amends Secondary Plan 45 (Credit Valley)	
2006-009	Adds a new Section 4.7.4.10	November 8, 2007
	• Amends Sections 4.7.5.1, 4.7.5.7, 4.7.5.8, 4.7.5.10, 5.2 and 5.9.1	
2006-011	Adds new Section 5.31 to Table of Contents	March 27, 2008
	Adds a new Section 5.31	
2006-012	• Amends Sections 5.29.1, 5.29.3 and 5.29.4 (iv)	March 27, 2008
2006-013	Amends Secondary Plan 28 (Sandringham-Wellington)	October 23, 2008



2006-014	Amends Schedule SP28(a) of Secondary Plan 28 (Sandringham-Wellington)	October 23, 2008
2006-015	Adds new Section 4.13.3.11	December 16, 2008
2000-013	Adds flew Section 4.15.3.11     Amends Schedules A and E	December 10, 2000
2006-016	Amends Secondary Plan 41 (Bram East)	January 12, 2000
2000-010	• Amends Schedules A, A1 and G	January 12, 2009
	Amends Secondary Plan 49 (Vales of Castlemore North)	
	• Creates a new Secondary Plan 40 c	OMB Orders dated
	• Amends Schedules 1, A, A2, B, B1, C1, D, and G	March 4, 2009 and May 15, 2009
OP2006-017	Amends Secondary Plan 7 (Downtown Brampton)	January 6, 2009
	Amends Appendix A of Chapter 7 of Secondary	
	Plan 7 (Downtown Brampton)	
OP2006-018	Amends Secondary Plan 42 (Vales of Castlemore)	March 2, 2009
OP2006-019	Amends Secondary Plan 40(a) (Bram West)	March 30, 2009
OP2006-020	Amends Secondary Plan 1 (Snelgrove)	March 30, 2009
OP2006-021	Adds Part III Block Plan Sub Area 44-1	April 13, 2009
	Amends Schedule A2	
OP2006-022	Amends Secondary Plan 41 (Bram East)	June 16, 2009
OP2006-023	<ul> <li>Amends Secondary Plan 28 (Sandringham-Wellington)</li> <li>Amends Appendix A Table 3</li> </ul>	July 15, 2009
OP2006-024	Amends Secondary Plan 1 (Snelgrove)	July 15, 2009
OP2006-025	Adds Part III Block Plan Sub Area 40-1	July 29, 2009
OP2006-026		July 29, 2009
OP2006-027	11440 1411 111 111001 1 1411 000 11104 10 2	July 29, 2009
Of 2000-027	Amends Secondary Plan 36 (Queen Street Corridor)	July 29, 2009
OP2006-028	Amends Secondary Plan 28 (Sandringham-Wellington)	September 1, 2009
OP2006-029	Amends Secondary Plan 41 (Bram East)	November 9, 2009
OP2006-030	Amends Secondary Plan 41 (Bram East)	November 10, 2009
OP2006-031	<ul> <li>Amends Schedule A, 1, C1, D, E</li> <li>Amends Secondary Plan 36 (Queen Street Corridor)</li> </ul>	January 12, 2010
OP2006-032	Amends Schedule G, H	January 11, 2010



	<ul> <li>Changes the name of Secondary Plan 48 from Sandringham-Welllington North to Countryside Villages</li> <li>Adds Secondary Plan 48(a)</li> </ul>	
OP2006-033	<ul> <li>Amends Schedule 1, A, A2, B, B1, D, E, G, H</li> <li>Changes the name of Secondary Plan 48 from Sandringham-Welllington North to Countryside Villages</li> <li>Adds Secondary Plan 48(b)</li> </ul>	January 11, 2010
OP2006-034	Amends Secondary Plan 41 (Bram East)	January 12, 2010
OP2006-035	Amends Secondary Plan 45 (Credit Valley)	February 24, 2010
OP2006-036	Amends Secondary Plan 42 (Vales of Castlemore)	March 15, 2010
OP2006-037	Amends Secondary Plan 41 (Bram East)	March 15, 2010
OP2006-038	<ul> <li>Amends Schedule 1, A, A2, B, B1, C, C1, D, E, F, G, H</li> <li>Amends Cultural Heritage Map</li> <li>Amends Section 4.4.2.13</li> <li>Deletes Section 4.13.3.7</li> <li>Adds Secondary Plan 51 (Mount Pleasant)</li> </ul>	March 15, 2010
OP2006-039	Amends Secondary Plan 39 (Goreway Drive Corridor)	May 31, 2010
OP2006-040	Amends specific sections of the Official Plan related to Supportive Lodging Houses to delete the definition and use.	June 1, 2010
OP2006-041	Amends secondary Plan 32 (Parkway Belt West Industrial)	June 15, 2010
OP2006-043	Growth Plan Conformity Amendment	OMB granted partial approval of OPA 43 on July 26, 2013
OP2006-044	<ul> <li>Place of Worship Amendment</li> <li>Amends Schedule A</li> <li>Amends Sections 4.1, 4.2, 4.3, 4.8, 4.13, 5.0</li> </ul>	October 28, 2010
OP2006-045	Amends Secondary Plan 22 (Bramalea South Industrial)	July 27, 2010
OP2006-046	Amends Secondary Plan 45 (Credit Valley)	September 8, 2010
OP2006-047	Amends Secondary Plan 28 (Sandringham-Wellington)	October 19, 2010
OP2006-048	Amends Secondary Plan 18 (Brampton East Industrial)	October 19, 2010
OP2006-049	Amends Secondary Plan 43 (Fletcher's Creek Village)	October 14, 2010



OP2006-050	Adds Part III Block Plan Sub Area 45-6	October 19, 2010
OP2006-051	• Amends Secondary Plan 37 (Airport	February 28, 2011
	Road/Highway Number 7 Business Centre)	
OP2006-052	Amends Secondary Plan 41 (Bram East)	March 1, 2011
OP2006-053	Amends Secondary Plan 14 (The Gore Industrial North)	March 2, 2011
OP2006-054	Amends Secondary Plan 45 (Credit Valley)	March 24, 2011
OP2006-055	Adds Part III Block Plan 51-1	March 24, 2011
	Amends Secondary Plan 51 (Mount Pleasant)	
OP2006-056	Amends Secondary Plan 41 (Bram East)	May 4, 2011
OP2006-057	Amends Section 4.10 Cultural Heritage to require	PL11079
	a Heritage Building Protection Plan	October 30, 2012
OP2006-058	Delete Number "8" from Schedule A	August 11, 2011
	• Delete Section 4.14.3.8 in its entirety	
	Amends Secondary Plan 4 (Heart Lake East)	
OP2006-059	Amends Secondary Plan 48 (Countryside)	September 12, 201
OD2004.040	Villages)	0 1 40 204
OP2006-060	• Amends Secondary Plan 24 (Fletcher's Creek South)	September 12, 2013
OP2006-061	Amends Section 4.1	January 3, 2012
	• Amends Schedule A, A2, B, B1, F	
	Adding Secondary Plan 50 (Vales of Humber)	
	Adds Part III Block Plan 50-1 and 50-2	
OP2006-062	Amends Secondary Plan 48 (Countryside Villages)	February 23, 2012
OP2006-063	Amends Schedule A, A2	March 26, 2013
	Amends Secondary Plan 42 (Vales of Castlemore)	
OP2006-064	<ul> <li>Original number assigned as OP2006-074 in error</li> <li>Adds Part III Block Plan 45-4</li> </ul>	May 2, 2012
OP2006-065	Amends Schedule A2	May 2, 2012
	Amends Secondary Plan 24 (Fletchers Creek)	
	South)	
OP2006-066	Amends Secondary Plan 39 (Goreway Drive Corridor)	May 23, 2012
OP2006-067	Amends Secondary Plan 43 (Fletchers Creek Village)	June 4, 2012
OP2006-068	Amends Schedule A2	July 4, 2012
	Amends Secondary Plan 48 (Countryside Villages)	



	Implement Block Plan 48-1	
OP2006-069	Amends Secondary Plan 41 (Bram East)	July 19, 2012
OP2006-070	Amends Secondary Plan 40(C) (Bram West)	July 19, 2012
OP2006-071	Amends Secondary Plan 4 (Heart Lake East)	September 4, 2012
OP2006-072	<ul> <li>Amends Schedule A2</li> <li>Amends Secondary Plan 15 (Fletcher's West)</li> </ul>	September 10, 2012
OP2006-073	Development Permit System	Appealed to OMB PL121100. Approved December 4, 2015
OP2006-074	Supplemental Growth Plan Conformity     Amendment	PL130040 OMB appeals to OPA 74 were subsequently withdrawn, OPA 74 is in effect as of August, 28, 2013.
OP2006-075	Amends Secondary Plan 10 (Westgate)	January 2, 2013
OP2006-076	<ul> <li>Amends Schedule A2</li> <li>Amends Secondary Plan 45 (Credit Valley)</li> </ul>	PL130082 April 4, 2013
OP2006-077	<ul> <li>Amends Schedule A</li> <li>Amends Secondary Plan 21 (Southgate)</li> </ul>	January 10, 2013
OP2006-078	Amends Secondary Plan 28 (Sandringham-Wellington)	January 8, 2013
OP2006-079	<ul> <li>Amends Schedule B</li> <li>Amends Secondary Plan 44 (Fletchers Meadow)</li> </ul>	March 18, 2013
OP2006-080	<ul><li>Amends Schedule A2</li><li>Amends Secondary Plan 41 (Bram East)</li></ul>	April 3, 2014
OP2006-081	• Amends Secondary Plan 7 (Downtown Brampton)	April 3, 2013
OP2006-082	Amends Secondary Plan 36 (Queen Street Corridor)	April 3, 2013
OP2006-083	<ul> <li>Amends Secondary Plan 51 (Mount Pleasant)</li> <li>Implements Block Plan 51-2</li> </ul>	May 9, 2013
OP2006-084	Amends Secondary Plan 36 (Queen Street Corridor)	May 9, 2013
OP2006-085	<ul> <li>Amends Secondary Plan 49 (Vales North)</li> <li>Deletes Sections 4.14.1.1 and 4.14.1.2</li> <li>Amends Schedule H, deleting Block Plan Area49-1</li> </ul>	PL130082 July 17, 2014



OP2006-086	<ul> <li>Amends Schedule A2, Retail Structure</li> <li>Amends Secondary Plan 45 (Credit Valley)</li> </ul>	June 24, 2013
OP2006-087	Amends Secondary Plan 54 (Kennedy Road South Revitalization)	June 24, 2013
OP2006-088	<ul> <li>Amends Schedule B (City Road Hierarchy)</li> <li>Amends Schedule B1 (City Road Right-of-Way Widths)</li> </ul>	July 2, 2013
OP2006-090	Amends Secondary Plan 44 (Fletchers Meadow)	September 10, 2013
OP2006-091	<ul> <li>Amends Schedule A (General Land Use Designations)</li> <li>Amends Schedule E (Major Recreational Open Space)</li> <li>Add Special Land Use Policy Area Section 4.13.3.13</li> </ul>	September 10, 2013
OP2006-092	Amends Schedule G (Secondary Plan Areas)	September 10, 2013
OP2006-093	<ul> <li>Amends Schedule A2</li> <li>Amends Secondary Plan 51 (Mount Pleasant)</li> </ul>	November 27, 2013
OP2006-094	Amends Sections 5.21 and 5.22 of the Official Plan pertaining to Parkland Dedication policies.	December 20, 2013
OP2006-095	<ul> <li>adding "Special Land Use Policy Area 16" on Schedule "A"</li> <li>adding Section 4.14.3.16</li> </ul>	December 16, 2013
OP2006-096	<ul> <li>Amends Schedule A2</li> <li>Amends Secondary Plan 41 (Bram East)</li> </ul>	December 16, 2013
OP2006-097	Amends Secondary Plan 7 (Downtown Brampton Secondary Plan)	January 6, 2014
OP2006-098	Amends Secondary Plan 1 (Snelgrove Secondary Plan)	May 14, 2014
OP2006-099	Amends Schedule D	June 11, 2014
OP2006-100	Amends Secondary Plan 16 (Brampton South Secondary Plan)	July 23, 2014
OP2006-101	moves the Osmington lands from the area of Huttonville North (52) where no secondary plan exists, to the area of Mount Pleasant (51) where a secondary plan is in place	Appealed to OMB PL140817, PL150527, PL150258 Date to OMB:
		OMB Order Issued February 16, 2017



		Decision: Approved
OP2006-102	Amends Section 5.29.5 Public Meetings(to reduce notification area)	July 23, 2014
OP2006-103	Amends Secondary Plan 41 (Bram East Secondary Plan)	September 4, 2014
OP2006-104	Amends Secondary Plan 54 (Kennedy Road South Revitalization)	October 6, 2014
OP2006-105	Create new Secondary Plan 47 (Highway 427 Industrial)  Amond Official Plan Schodules 1, A, A2, B, B1	Appealed to OMB PL141189
	• Amend Official Plan Schedules 1, A, A2, B, B1, C, D, E, F, G, and H	Date to OMB: January 27, 2017 April 18, 2018 November 1, 2019
		OMB Order Issued: March 28, 2017 August 10, 2018 February 4, 2020
		Decision: Partially Approved (partially in effect)
OP2006-106	Amends Secondary Plan 41 (Bram East Secondary Plan)	October 6, 2014
OP2006-107	implement the approved recommendations of the Infill Development in Mature Areas Policy Review	October 8, 2014
OP2006-108	Amends Secondary Plan 40 (Bram West Secondary Plan)	January 8, 2015
OP2006-109	Amends Secondary Plan 18 (Brampton East Industrial Secondary Plan)	May 4, 2015
OP2006-110	Adds policies to Section 3.0 to implement the recommendations of the Second Units Policy Review	Not Subject to Appeals as per the Planning Act
OP2006-111	Amends Secondary Plan 25 (Steeles Industrial Secondary Plan) to include the lands at the southeast corner of Steeles Avenue East and Torbram Road and to add a 'Special Policy Area' designation for the purpose of permitting commercial uses complementary to the permitted industrial uses.	July 2, 2015
OP2006-112	• Amends Schedules A, A1, B, D and G; and amends Section 4.5	July 22, 2015



1			
	•	Adds text and schedules for the Huttonville Secondary Plan in two chapters.	
		Chapter 29(a) establishes a policy framework to	
		recognize the existing Huttonville Estate	
		Community Community	
	•	Chapter 29(b) guides new development on lands	
		that are to be included within an expanded	
		Huttonville Secondary Plan Area to the north of	
		the existing Huttonville Estate Community	
OP2006-113	•	Amends Schedule B and B1	July 22, 2015
	•	Amends Secondary Plan 42 (Vales of Castlemore)	
		by amending Schedule SP42(a) and Schedule B	
	•	Removes the Collector Road designation to	
		permit the construction of a pedestrian bridge in	
		place of a vehicular crossing	
OP2006-114	•	Amends Secondary Plan 42 (Vales of Castlemore)	September 8, 2015
		by removing the Upscale Executive Housing	
		Special Policy Area, Low Density and Low	
		Density 1 designations and changing them to	
		Executive Residential on Schedule SP42(a) for	
		the lands located on the southwest corner of	
OD000445		Countryside Drive and Burlwood Road.	0 1 04 004 5
OP2006-115	•	Amends Secondary Plan 28 (Sandringham-	October 21, 2015
		Wellington) by amending Schedule SP28(a) to	
		change the land use designation from Residential-	
		Low Density to Service Commercial for the lands	
		located south of Countryside Drive, on the west side of Bramalea Road.	
	•	Adds text and new Section 5.3.16 (Service	
		Commercial) to the Sandringham-Wellington Secondary Plan.	
		Revises references to Section 5.3.19 in 5.3.16 to	
		5.3.20	
		Renumbers Section 5.3.16 through to 5.3.19 to	
		5.3.17 to 5.3.20 respectively.	
OP2006-116	•	Amends Secondary Plan 48 (Countryside	December 17, 2015
		Villages) to add permissions in the Office Centre	
		Designation for ancillary warehouse and	
		distribution uses in conjunction with the	
		development of offices for the subject lands	
		located west of Highway 410 and south of	
		Mayfield Road.	
	•	Deletes and adds text to Section 5.2.3.2	
	•	Adds text to Section 5.2.3.4	
OP2006-117	•	Amends Secondary Plan 7 (Downtown	Appealed to OMB:
		Brampton) by amending Schedule SP7(a) by	PL160335
		changing the land use designation from Low	D 015
		Density Residential to Medium Density	Date to OMB:



	Residential to provide specific policies to guide	October 24, 2016
	development on the lands located at 17, 19, 21,	October 24, 2010
	23, 25, 27 and 29 Clarence Street.	OMB Order Issued:
	• Expands boundaries of Special Policy Area 8 to	November 24, 2016
	include the subject lands.	D
	• Deletes and adds text to policy (i) of Section 5.6.7	Decision: Approved
OD2007 110	Special Policy Area 8.	* *
OP2006-118	<ul> <li>Amends Schedule A (General Land Use) by deleting portions of the Open Space designation east of Bramalea Road on the south side of Inspire Boulevard, and replacing them with Residential.</li> </ul>	May 26, 2016
	<ul> <li>Amends Schedule E (Major Recreational Open Space) to delete the Open Space designation east of Bramalea Road on the south side of Inspire Boulevard.</li> </ul>	
	<ul> <li>Amends Schedule A2 (Retail Structure) to delete the Neighbourhood Retail designation from the south-east corner of Torbram Road and Inspire Boulevard.</li> </ul>	
	<ul> <li>Amends Secondary Plan 48 (Countryside Villages) by adding text to Section 5.2.5 (Medium- High Density Residential).</li> </ul>	
	• Replaces in section 5.3.6 references to Section 4.10.3.4 of the Official Plan to Section 4.11.3.4 in the Countryside Villages Secondary Plan.	
	<ul> <li>Adds policies to Section 5.3.6 (Mixed Use) in the Countryside Villages Secondary Plan.</li> </ul>	
	<ul> <li>Deletes and Replaces land use designations from Schedule SP48(a), Countryside Villages Secondary Plan Area 48.</li> </ul>	
	<ul> <li>Adds Chapter 48-2: Countryside Villages Secondary Plan Part III Block Plans.</li> </ul>	
OP2006-119	• Amends Secondary Plan 25 (Steeles Industrial) by adding Sections 3.2.15 and 3.2.15.1 to permit a hotel use on the subject lands.	July 11, 2016
OP2006-120	• Renumbers the duplicate Section 3.2.13 to 3.2.14.	July 20, 2016
***	<ul> <li>Amends Schedule B (City Road Hierarchy), Schedule B1 (City Road Right-of-Way-Widths).</li> </ul>	July 20, 2010
	• Amends Secondary Plan 2 (Sandalwood Industrial East) by deleting Plate Number 38, the north-south portion of the Adjusted Road Alignment designation as it applies to the subject lands.	
OP2006-121 ***	• Removes the Collector Road designation of Royce Avenue from Schedule B and B1.	Appealed to OMB: PL160821



	•	Amends Secondary Plan 7 (Downtown Brampton) by amending Schedule SP7 (a) and (b)	Date to OMB: October 5, 2018
		by removing the Collector Road designation of Royce Avenue.	OMB Order Issued:
	•	Delete and replace policy 6.2.4 (iii).	Appeal Dismissed
	•	Amends Secondary Plan 16 (Brampton South) by changing on Plate 7 the land use designation Residential Low Density to Service Commercial and Park and Open Space.	December 13, 2018
	•	Adds policy 4.7 regarding Service Commercial designation.	
OP2006-122	•	Amends Secondary Plan 6 (Brampton West) by deleting Section 3.5 (OPA 63), Section B.2.0, Sub-Section B.2.3 to no longer require lands designated Residential Medium Density in Neighbourhood 6B be part of a single integrated project with the adjacent lands.	November 15, 2016
OP2006-123	•	Amends Secondary Plan 42 (Vales of Castlemore) by adding a policy to Section 3.1 (following policy 3.1.31) to permit two 15.5 metre wide single detached dwelling lots specific for a property that is designated Executive Residential at 10632 Goreway Drive.	January 5, 2017
OP2006-124	•	Amend Schedule G (Secondary Plan Areas) to implement new Secondary Plan Area (Hurontario-Main Corridor)	April 12, 2017
OP2006-125	•	Amends Schedule A (General Land Use) by revising Industrial, Open Space and Business Corridor designations to permit the development of a retail warehouse, offices, light industrial and commercial uses, including retail in excess of a 1,000 sq. m. on the lands located south of Sandalwood Parkway West and on the west side of Hurontario Street.	Repealed by By-law 218-2018 (not in effect)
	•	Amends Section 4.4 Employment and adds subsection 4.4.1.11.	
OP2006-126	•	Amends Schedule 1 (City Concept) by changing the designations of Employment Areas to Communities for the lands located on the east of Humberwest Parkway, north of Queen Street East.	Appealed to OMB PL170674 (Withdrawn)
	•	Amends Schedule A (General Land Use) by changing the designations of Business Corridor to Residential for the lands located on the east of Humberwest Parkway, north of Queen Street East.	
	•	Amends Section 4.2 (Residential) to add subsection 4.2.1.17 and renumber the subsequent subsections.	



OP2006-127	<ul> <li>Amends Schedule 1 by changing the designations of Employment Areas to Communities for the lands located on the east side of Clarkway Drive between Old Castlemore Road and Castlemore Road.</li> <li>Amends Schedule A by changing the designations of Business Corridor to Residential for the lands located on the east side of Clarkway Drive between Old Castlemore Road and Castlemore Road.</li> <li>Expands the boundary of the Highway 427</li> </ul>	Appealed to OMB PL170675 (Withdrawn) In force
OP2006-128	<ul> <li>Secondary Plan (Area 47) on Schedule G.</li> <li>Amends Schedule 1 by changing the designations of Employment Areas to Communities for the lands located on the north-east corner of Fogal Road and Nexus Avenue.</li> </ul>	Appealed to OMB PL170676 (Withdrawn)
	<ul> <li>Amends Schedule A by changing the designations of Business Corridor to Residential for the lands located on the north-east corner of Fogal Road and Nexus Avenue.</li> <li>Deletes subsection 4.14.3.13 Special Land Use</li> </ul>	In force
	Policy Area 13 in its entirety.	
OP2006-129	Amends Schedule 1 by changing the designations of Employment Areas to Communities for the lands located on the north side of Queen Street East, west of The Gore Road	Appealed to OMB PL170677 (Withdrawn)
	<ul> <li>Amends Schedule A by changing the designations of Business Corridor and Office to Residential and Special Land Use Policy Area 15.</li> <li>Adds the Special Land Use Policy Area 15 designation.</li> </ul>	In force
	<ul> <li>Amends subsection 4.14.3 Special Land Use Policy Areas to add subsection 4.14.3.15: "Special Land Use Policy Area 15: Queen Street East and Palleschi Drive".</li> </ul>	
OP2006-130	• Amends Schedule 1 by changing the designation of Employment Areas to Communities for the lands located on the east side of The Gore Road, between Fogal Road and Queen Street East.	Appealed to OMB PL170678 (Withdrawn)
	<ul> <li>Amends Schedule A by changing the designation of Business Corridor to Residential, Office and Special Land Use Policy Area 19.</li> </ul>	In force
	• Amends subsection 4.14.3 to add subsection 4.14.3. 19: "Special Land Use Policy Area 19: North-east Corner of Queen Street East and The Gore Road".	



OP2006-131 ***	Amends Section 4.4 (Employment) of the Official Plan to delete subsection 4.4.1.4 in its entirety and renumber the subsequent subsections.	May 31, 2017
OP2006-132	• Amends Secondary Plan 51 (Mount Pleasant) by amending Schedule SP51(a) to change the land use designation from Low/Medium Density Residential to Medium Density Residential for the lands located at the south-west quadrant of Chinguacousy Road and Mayfield Road.	June 13, 2017
	Amends Schedule SP51(a) to change the land use designation from Medium Density Residential to Low/Medium Density Residential for the lands located at the south-west quadrant of Chinguacousy Road and Mayfield Road.	
	Amends Schedule SP51(a) to change the land use designation from Vest Pocket Park to Low/Medium Density Residential for the lands located at the south-west quadrant of Chinguacousy Road and Mayfield Road.	
	Amends Schedule SP51(a) to change the land use designation from Low/Medium Density Residential to Vest Pocket Park for the lands located at the south-west quadrant of Chinguacousy Road and Mayfield Road.	
	• Amends Section 5.1.3 Medium Density Residential by adding Section 5.1.3.1.	
OP2006-133 ***	• Amends Schedule 1 (City Concepts) by changing the designation of Employment Areas to Communities for the lands located at the northeast corner of East Drive and Bramalea Road.	Appealed to OMB PL170865 (Withdrawn)
	• Amends Schedule A (General Land Use) by changing the designation of Office to Residential and Special Land Use Policy Area 20 for the lands located at the northeast corner of East Drive and Bramalea Road.	
	<ul> <li>Amends subsection 4.14.3 Special Land Use Policy Areas to add subsection 4.14.3.20: "Special Land Use Policy Area 20: 69 Bramalea Road".</li> </ul>	
OP2006-134 ***	• Amends Official Plan to add policy 4.6.15.1.10a to permit a school on the property located at 21 Coventry Road.	September 13, 2017
	• Amends Secondary Plan 22 (Bramalea South Industrial) by adding Special Policy Area 4 to Plate 18 and adding Special Policy Area 4 to the policies in subsection 2.0 (b) of SPA22.	
OP2006-135	• Amends Secondary Plan 41 (Bram East) by adding subsections 3.2.5.1, 3.2.5.2 and 3.2.5.3 to	October 25, 2017



	T	1
	permit a gas bar and motor vehicles washing establishment on the lands located at the southeast corner of Queen Street East and The Gore Road.	
OP2006-136 ***	• Amends Section 4.5 Transportation to add subsection 4.5.2.2 (v) and renumbers the existing subsection 4.5.2.2 (v) as 5.5.2.2 (vi).	October 25, 2017
	<ul> <li>Amends Schedule B (City Road Hierarchy) and B1 (City-Road Right of Way Widths) by adding the urban collector road network alignments and rights-of-way respectively.</li> </ul>	
	• Amends Secondary Plan 36 (Queen Street Corridor) by adding section 6.2.4 (viii) and 6.2.4 (ix).	
	• Amends Secondary Plan 36 (Queen Street Corridor) by amending Schedule SP36 (b) and adding Transportation Elements, urban collector road network alignments and deleting the Proposed Collector Road.	
	Adds Appendix D: Laneway Network.	
OP2006-137 ***	Amends Section 5.21 and 5.22 pertaining to Parkland Dedication policies.	November 15, 2017
OP2006-138	<ul> <li>Amends Secondary Plan 41 (Bram East) to re- designate the lands located on the west side of The Gore Road, north of Cottrelle Boulevard, from Low and Medium Density Residential to Cluster and High Density Residential.</li> </ul>	November 29, 2017
	• Amends Section 3.0 Development Principles – Cluster and High Density Residential by adding Section 3.1.8a.	
OP2006-139	Amends Schedule A2 (Retail Structure) by deleting District Retail for the lands at the northwest corner of Conestoga Drive and Sandalwood Parkway East.	July 3, 2018
	• Amends Heart Lake West Secondary Plan (SPA3).	
OP2006-140	• Amends Schedule A of Brampton West Secondary Plan (SPA6) to redesignate lands located on the west side of Hurontario Street, north of Williams Parkway, and south of Bovaird Drive West, from Institutional and Low Density Residential to Urban Public Open Space and Institutional.	July 12, 2018
OP2006-141	Amends Chapter A21 of Section A of Part C of Secondary Plan 25 (Steeles Industrial) Section 3.2 Development Principles Industrial Area by adding Section 3.2.14	July 25, 2018



OP2006-142	•	Delete and replace Section 4.14.3.14.1.	July 25, 2018
	•	Amends Schedule A of the Bram East Secondary Plan (SPA41) to redesignate lands located on the	
		northeast corner of McVean Drive and Queen	
		Street East, from Mixed/Commercial/Industrial,	
		Convenience Retail and Special Policy Area 11	
		(Mixed Commercial/Industrial) to Office Node	
		and Special Policy Area 17 (Office/Mixed Use)	
		and deleting the Storm Water Management	
		Facility designation.  Amends Secondary Plan 41 (Bram East) Section	
		3.2 Employment by adding Sections 3.2.33 to	
		3.2.38.	
OP2006-148	•	Amends Secondary Plan 36 (Queen Street	August 13, 2018
		Corridor) to delete and replace Section 5.1.2.4.	
	•	Amends Appendix A: Central Area Mixed Use	
		Density Limits by adding site-specific density	
OP2006-149		minimums and maximums.	Oatobor 17, 2019
OF 2000-149	•	Deleting from Part Two, Secondary Plans, the following Secondary Plans in their entirety:	October 17, 2018
		Snelgrove Area 1, Sandalwood Industrial East	
		Area 2, Heart Lake West Area 3 and Heart Lake	
		East Area 4. Replace plans with new Snelgrove-	
		Heart Lake Secondary Plan (SPA1) added to Part	
		Two Secondary Plans, Schedule "SP1" and	
OP2006-150	•	Schedule 'G'.  Deleting from Part Two Secondary Plans the	October 17, 2018
012000 190		Deleting from Part Two, Secondary Plans, the following Secondary Plans in their entirety:	000000177,2010
		Sandringham-Wellington Area 28, the residential	
		portion of Bramalea North Industrial Area 13,	
		and the residential portion of Gore Industrial	
		North Area 14. Replace plans with new	
		Springdale Secondary Plan (SPA2) added to Part Two Secondary Plans, Schedule "SP2" and	
		Schedule 'G'.	
OP2006-151	•	Deleting from Part Two, Secondary Plans, the	October 17, 2018
		following Secondary Plans in their entirety:	
		Westgate Area 10, Central Park Area 11,	
		Northgate Area 12, Avondale Area 20, and	
		Southgate Area 21. Replace plans with new Bramalea Secondary Plan (SPA3) added to Part	
		Two Secondary Plans, Schedule "SP3" and	
		Schedule 'G'.	
OP2006-152	•	Deleting from Part Two, Secondary Plans, the	Appealed to LPAT
		following Secondary Plans in their entirety:	PL180840
		Brampton East Industrial Area 18, Bramalea	(Withdrawn)
		West Industrial Area 19, and Steeles Industrial	October 17, 2018
		Area 25. Replace plans with new Highway 410 and Steeles Avenue Secondary Plan (SPA5) added	In effect
		and otecies invende occordary main (or mo) added	011000



	to Part Two Secondary Plans, Schedule "SP5"	
OP2006-153	<ul> <li>and Schedule 'G'.</li> <li>Deleting from Part Two, Secondary Plans, the following Secondary Plans in their entirety: Northwood Park Area 5, Brampton West Area 6, Brampton North Area 8, Madoc Area 9, Fletchers West Area 15, Brampton South Area 16, except as it applies to lands municipally known as 30 McLaughlin Road South, and Block 42 of</li> </ul>	October 17, 2018
	Registered Plan 43M-1627, and Brampton East Area 17. Replace plans with new Brampton Flowertown Secondary Plan (SPA6) added to Part Two Secondary Plans, Schedule "SP6" and Schedule 'G'.	
OP2006-154	<ul> <li>Amends Schedule A of the Brampton South Secondary Plan (SPA16) to redesignate lands located on the southwest corner of McMurchy Avenue South and Fair Oaks Place, from Service Commercial to Medium Density Residential.</li> <li>Amends Secondary Plan 16 (Brampton South) Section 3.0 Residential Development Principles</li> </ul>	October 11, 2018
OP2006-155	<ul> <li>by adding Section 3.10.</li> <li>Amends Schedule A of the Credit Valley Secondary Plan (SPA45) to redesignate lands located on the west side of Chinguacousy Road, north of Bonnie Braes Drive, south of Queen Street West, from Low Density 2 Residential to Medium Density 2 Residential and Parkette.</li> <li>Amends Secondary Plan 45 (Credit Valley) Section 5.2 Residential by adding a new designation Section 5.2.3 Medium Density 2 Residential.</li> <li>Amends Secondary Plan 45 (Credit Valley)</li> </ul>	October 15, 2018
OP2006-156	<ul> <li>Section 5.4 Open Space by adding Section 5.4.6.7.</li> <li>Amends Schedule A of the Springdale Secondary Plan (SPA2) to redesignate lands located south of Countryside Drive and on the west side of Bramalea Road from Secondary School to Medium Density Residential.</li> </ul>	February 27, 2019
OP2006-157	Amend Queen Street Corridor Secondary Plan (SPA36) by adding site specific provision.	April 4, 2019
OP2006-158	Amend Huttonville North Secondary Plan (SPA52) to remove lands and add the lands to Huttonville Secondary Plan (SPA29(b)).	June 4, 2019
	<ul> <li>Amend Secondary Plan 29(b) to redesignate lands from Low Density Residential and Natural Heritage System.</li> </ul>	



OP2006-159	Amend Highway 41	0/Steeles Secondary Plan	July 10, 2019
	(SPA5) to add site splands located south of	pecific special site area for f Steeles Avenue East, east	
	of Kennedy Road Sou	ıth.	
OP2006-160	southwest corner of G Road, as Neighbourho		August 12, 2019
		stlemore North Secondary redesignate lands from bourhood Retail.	
OP2006-163	redesignate portions o side of Queen Street \	Secondary Plan (SPA45) to of lands located on the south West, west of James Potter reditview Road from Low Density Residential.	October 16, 2019
OP2006-164 OP2006-165 OP2006-166 OP2006-167 OP2006-168	Secondary Plan (SPA Plan (SPA2), Bramale Highway 410/Steeles and Brampton Flov	ans: Snelgrove-Heart Lake A1), Springdale Secondary ea Secondary Plan (SPA3), Secondary Plan (SPA5), Wertown Secondary Plan Low Density 1 Residential ct mapping errors.	October 16, 2019
OP2006-169	the southwest corner Goreway Drive Neighbourhood Retai		October 16, 2019
	(SPA42) to redesignat Retail.	Castlemore Secondary Plan te lands to Neighbourhood	
	42.	of the Secondary Plan Area	
OP2006-170	Amend Countryside	Villages Secondary Plan a special policy area on add new section 6.5.	October 16, 2019
OP2006-171		o identify lands located east I south of Mayfield Road as ter Area"	Appealed to LPAT PL190543 (Withdrawn)
	and 4.2.3.6.	Residential Character Area	In effect October 22, 2019
	• Amend Section 4.2 subsection.	.3.3 to add new policy	2000001 22, 2017
OP2006-173	Delete Secondary Plan	n Area 38 and portions of s 3 and 5 and replace with	Appealed to LPAT PL190557 and PL190558
	•	art Two Secondary Plans,	(not in effect)



OP2006-175	Add policies to Downtown Brampton Secondary Plan Area 7.	November 27, 2019
OP2006-176	Add Sustainable Community Development Guideline policies to the Official Plan.	November 27, 2019
OP2006-177	Amend Schedule A2 of the Official Plan, Mount Pleasant Secondary Plan Area 51 and Mount Pleasant Block Plan Area 51-1 to redesignate lands on the southeast corner of Mayfield Road and Mississauga Road.	November 19, 2019
OP2006-179	<ul> <li>Amend Schedule A1 to identify 'Special Policy Area 3A' at the southwest corner of Mayfield Road and Kennedy Road.</li> <li>Amend Section 4.2.2 Upscale Executive Housing to add new subsection 4.2.2.9</li> <li>Amend Snelgrove-Heartlake Secondary Plan (SPA1) to add Special Site Area 2 and redesignate lands.</li> </ul>	Appealed to LPAT PL200070 & PL200071 (not in effect)
OP2006-180	Amend the Vales of Castlemore Secondary Plan (SPA42) for lands municipally known as 10612 Goreway Drive.	January 9, 2020
LPAT OPA 1- 2019	<ul> <li>Amend Section 4.2 of the Official Plan to add subsection 4.2.1.19 Special Land Use Policy Area 21.</li> <li>Amend Schedule A to add a Special Land Use Policy Area 21 for the lands located on the west side of Kennedy Road South approximately midway between Steeles Avenue East and Highway 407.</li> </ul>	Appealed to OMB PL171426  Date to OMB: July 12, 2019  OMB Order Issued: September 26, 2019  Decision: Partially Approved  In force
BP47-1.001 BP47-2.002	To implement Block Plans 47-1 and 47-2 land use policies.	Appealed to LPAT PL180276 & PL180277 (not in effect)
LPAT OPA 9- 2020	<ul> <li>Amend Credit Valley Secondary Plan (SPA45) to redesignate portions of lands located on the south side of Queen Street West and east of Mississauga Road from Low Density 1 to Medium Density Residential.</li> <li>Amend Credit Valley Secondary Plan (SPA45) to delete and replace Section 6.2.2 Special Policy Area 2 and add new Section 6.2.5.</li> </ul>	Appealed to LPAT PL171304, PL171305 & PL171306  LPAT Order Issued: March 26, 2020  Decision:



		Approved
		In force
LPAT OPA 7- 2020	Amend Credit Valley Secondary Plan (SPA45) to redesignate portions of lands located on the south side of Queen Street West and east of Mississauga	Appealed to LPAT PL171311
	Road at 1951 Queen Street West from Low Density 1 to Medium Density Residential and Open Space Primary Valleyland to Medium Density.	LPAT Order Issued: August 18, 2020
	Amend Credit Valley Secondary Plan (SPA45)     Section 6.2.2 Special Policy Area 2 to add new     Section 6.2.6.	Decision: Approved
		In force
C09E10.006	<ul> <li>Amend Bram East Secondary Plan (SPA41) to redesignate lands located on the northwest corner of Fitzpatrick Drive and The Gore Road from</li> </ul>	Appealed to LPAT PL190428
	Estate Residential to Special Policy Area 18 (Service Commercial)	(not in effect)
OP2006-181	Amend Section 4.4 Industrial and Section 5.0 Implementation	July 27, 2020
	Add Policies 4.4.2.19 and 4.4.2.20 and new definition "Local Office Uses"	
OP2006-182	Amend Schedule A of the Bram East Secondary Plan Area 41 to redesignate lands located on the west side of Highway 50, north of Old Clarkway Drive to Highway/Service Commercial and Valleyland	July 27, 2020
	Add site-specific Subsection 3.2.28 to the Bram East Secondary Plan Area 41	
	Amend Schedule SP41-1 of the Bram East Block Plan to redesignate lands to Commercial Highway/Service Commercial.	





### Policies under Appeal

There are policies within the 2006 Brampton Official Plan which are under appeal, as follows:

- Appeals to the 2006 Official Plan;
- Appeals to OP2006-43, the City's Growth Plan Conformity Amendment; and,
- Appeals to Official Plan Amendments.

The following table lists 2006 Brampton Official Plan policies under appeal. Appeals are identified in the margin of the 2006 Brampton Official Plan (with a text box noting the appellant) and within the text as follows:

- Policies appealed as part of the original 2006 Brampton Official Plan are noted with grey highlighting;
- Policies appealed as part of OP2006-43 are noted with yellow highlighting; and,
- Policies appealed as part of Official Plan Amendments are noted with blue highlighting.

Policies	Extent of the Appeal
Section 3.0	Extent of the Appear
3.2.6 Intensification Corridors	OP2006-43 (PL120151), Site specific OMB appeal,
	Shoppers World Brampton, 805062 Ontario Ltd. and 857529 Ontario Ltd.
3.2.7 Employment Areas	OP2006-74 (PL120151), Site specific OMB appeal, 805062 Ontario Ltd. and 857529 Ontario Ltd.
Section 4.2	
4.2.2.9	Appeal of OP2006-179 (PL200070 & PL200071), add new section 4.2.2.9 site specific provision for lands identified as Special Policy Area 3A on Schedule A1 for lands located on the southwest corner of Mayfield Road and Kennedy Road (Tiere Eftalea Sharma)
Section 4.4	
4.4.1.2	OP2006-43 (PL120151), Site specific OMB appeal by 805062 Ontario Ltd. (2550 Steeles Avenue) and 857529 Ontario Ltd. (3 Walker Drive)
4.4.1.8	OP2006-43 (PL120151), Site specific OMB appeal by 805062 Ontario Ltd. (2550 Steeles Avenue) and 857529 Ontario Ltd. (3 Walker Drive)
4.4.2.2 and 4.4.2.3	OP2006-43 (PL120151), Site specific OMB appeal of Sections 4.4.2.2 and 4.4.2.3 by 805062 Ontario Ltd. (2550 Steeles Avenue) and 857529 Ontario Ltd. (3 Walker Drive)



4.4.3.2	OP2006-43 (PL120151), Site specific OMB appeal by 805062 Ontario Ltd. and 857529 Ontario Ltd.
4.4.3.8	OP2006-43 (PL120151), Site specific OMB appeal by 805062 Ontario Ltd. and 857529 Ontario Ltd.
4.4.8	OP2006-43 (PL120151), Site specific OMB appeal by 805062 Ontario Ltd. and 857529 Ontario Ltd.
Section 4.5	
4.5.2.1	Appeal of 2006 Brampton Official Plan (PL080248), Appealed to the OMB (Ivy Manor/Destoria, Lorwood Holdings Inc., 1212949 Ontario Inc.)
4.5.2.4	Appeal of 2006 Brampton Official Plan (PL080248), Appealed to the OMB (Ivy Manor/Destoria, Lorwood Holdings Inc., 1212949 Ontario Inc.)
4.5.2.13	Appeal of 2006 Brampton Official Plan (PL080248), Appealed to the OMB (Maple Lodge Farms, Ivy Manor/Destoria, Lorwood Holdings Inc., 1212949 Ontario Inc.)
4.5.2.15, 4.5.2.16, 4.5.2.17, 4.5.2.18	Appeal of 2006 Brampton Official Plan (PL080248), Appealed to the OMB (Maple Lodge Farms, Ivy Manor/Destoria, Lorwood Holdings Inc., 1212949 Ontario Inc.)
4.5.2.19, 4.5.2.20	OP2006-43 (PL120151), Appealed to the OMBMinistry of Municipal Affairs and Housing)
4.5.7.8	OP2006-43 (PL120151), Appealed to the OMB, North West Brampton Landowners Group and Ministry of Municipal Affairs and Housing
Section 4.6	
4.6.7.1	Appeal of 2006 Brampton Official Plan (PL080248), Appealed to the OMB (North West Brampton Landowners Group)
Section 4.14	
4.14.2	Appeal of the 2006 Brampton Official Plan (PL080248), Appealed to the OMB (Ivy Manor/Destonia, Lorwood Holdings, Maple Lodge Farms, 1212949 Ontario Inc.) All of Section 4.14.2



4.14.2 preamble, certain sections	Appeal of the 2006 Brampton Official Plan (PL080248), Appealed to the OMB (North West Brampton Landowners Group)
4.14.2.1	Appeal of the 2006 Brampton Official Plan (PL080248), Appealed to the OMB (Ivy Manor/Destonia, Lorwood Holdings, 1212949 Ontario Inc., Maple Lodge Farms and North West Brampton Landowners Group)
4.14.2.2	Appeal of the 2006 Brampton Official Plan (PL080248), Appealed to the OMB (Ivy Manor/Destonia, Lorwood Holdings, 1212949 Ontario Inc. and Maple Lodge Farms) All of Section 4.14.2.2
4.14.2.2.6, 4.14.2.2.7	Appeal of the 2006 Brampton Official Plan (PL080248), Appealed to the OMB (Ivy Manor/Destonia, Lorwood Holdings, 1212949 Ontario Inc., Maple Lodge Farms, North West Brampton Landowners Group)
4.14.2.3.1	Appeal of the 2006 Brampton Official Plan (PL080248), Appealed to the OMB (North West Brampton Landowners Group)
4.14.2.3.4	Appeal of the 2006 Brampton Official Plan (PL080248), Appealed to the OMB (North West Brampton Landowners Group)
Section 4.15	
4.15.9	OP2006-43 (PL120151), Appealed to the OMB by MMAH
4.15.12	OP2006-43 (PL120151), Appealed to the OMB by Morguard Investments Inc., Brampton Area 52 and 53 Landowners Group Inc. and Shoppers World Brampton
Schedules	
Schedule 1	Appeal of 2006 Brampton Official Plan (PL080248), Bram West Corridor Protection Area (Ivy Manor/Destonia, Lorwood, 1212949 Ontario Inc.)
	Appeal of 2006 Brampton Official Plan (PL080248), environmental features west of Mississauga Road, (North West Brampton Landowners Group)
	OP2006-43 (PL120151), Site specific OMB appeal by 805062 Ontario Ltd. and 857529 Ontario Ltd. (2550 Steeles Avenue and 3 Walker Drive)



	OP2006-43 (PL120151), extending the Primary Intensification Corridor along Bovaird Drive, westerly from Mississauga Road (Morguard Investments Ltd.)
	OP2006-43 (PL120151), deferral lands at the intersection of Queen Street and McVean Drive
	OP2006-43 (PL120151), it is not appropriate to include policies and map changes related to proposed Osmington Regional Commercial centre, which is being considered in a separate process (Shoppers World Brampton)
	Appeal of OP2006-007 (PL070797), site-specific appeal for lands within the Churchville Heritage Conservation District (Baljinder and Harjinder Soor).
Schedule A	Appeal of 2006 Brampton Official Plan (PL080248), Bram West Corridor Protection Area (Ivy Manor/Destonia, Lorwood, 1212949 Ontario Inc., Maple Lodge)
	OP2006-43 (PL120151), Site specific OMB appeal by 805062 Ontario Ltd. and 857529 Ontario Ltd. (2550 Steeles Avenue and 3 Walker Drive)
	OP2006-43 (PL120151), deferral lands at the intersection of Queen Street and McVean
	Appeal of OP2006-007 (PL070797), site-specific appeal for lands within the Churchville Heritage Conservation District (Baljinder and Harjinder Soor).
Schedule A1	Appeal of OP2006-179 (PL200070 & PL200071), adding a "Special Policy Area 3A" at the southwest corner of Mayfield Road and Kennedy Road (Tiere Eftalea Sharma)
Schedule B	Appeal of 2006 Brampton Official Plan (PL080248), Bram West Corridor Protection Area, (Ivy Manor/Destonia, Lorwood, 1212949 Ontario Inc., Maple Lodge)
	OP2006-43 (PL120151), depiction of the North South Transportation Corridor (Brampton Areas 52, 53 Landowners Group Inc.)
	OP2006-43 (PL120151), adding a minor arterial extension to the western terminus of Sandalwood Parkway, west of the CNR only (North West Brampton Landowners Group)



	OP2006-43 (PL120151), depiction of Lagerfeld Drive (Osmington Inc.)
	Appeal of OP2006-007 (PL070797), site-specific appeal for lands within the Churchville Heritage Conservation District (Baljinder and Harjinder Soor).
Schedule B1	Appeal of 2006 Brampton Official Plan (PL080248), Bram West Corridor Protection Area, (Ivy Manor/Destonia, Lorwood, 1212949 Ontario Inc., Maple Lodge)
	OP2006-43 (PL120151), depiction of the North South Transportation Corridor (Brampton Areas 52, 53 Landowners Group Inc.)
	OP2006-43 (PL120151), depiction of Lagerfeld Drive (Osmington Inc.)
	OP2006-43 (PL120151), adding a minor arterial extension to the western terminus of Sandalwood Parkway, west of the CNR only (NWBLG)
	Appeal of OP2006-007 (PL070797), site-specific appeal for lands within the Churchville Heritage Conservation District (Baljinder and Harjinder Soor).
Schedule C	Appeal of 2006 Brampton Official Plan (PL080248), alignment of the Secondary Transit Corridor between Winston Churchill Boulevard and Mississauga Road (Maple Lodge Farms Ltd.)
	OP2006-43 (PL120151), depiction of Lagerfeld Drive (Osmington Inc.)
Schedule C1	Appeal of 2006 Brampton Official Plan (PL080248), Citywide Pathway Network as it applies to designation on lands within Concession 6 W.H.S, south of the Credit River (Maple Lodge Farms Ltd.)
	Appeal of 2006 Brampton Official Plan (PL080248), Bram West Corridor Protection Area, (Ivy Manor/Destonia, Lorwood, 1212949 Ontario Inc., Maple Lodge)
Schedule G	Appeal of 2006 Brampton Official Plan (PL080248), Bram West Corridor Protection Area (Ivy Manor/Destonia, Lorwood, 1212949 Ontario Inc.)



	Appeal of OP2006-173 (PL190557 and PL190558), delete Secondary Plan Area 38 and portions of Secondary Plan Areas 3 and 5 and replace with Bramalea Mobility Hub Secondary Plan Area 9 (69 Bramalea Holdings Ltd. And Mac Mor of Canada)
Appendix C	Appeal of 2006 Brampton Official Plan (PL080248), Bram West Corridor Protection Area (Ivy Manor/Destonia, Lorwood, 1212949 Ontario Inc.)







### Our Brampton, Our Future - The Vision

Brampton is planned to be a dynamic urban municipality with a strong live-work ratio, accommodating 727,000 residents and 314,000 workers by 2031. Brampton will be a sustainable community with superior infrastructure and services and will be planned and developed based on accountable decision making and full public participation. Growth will be managed in a manner that protects our environment, enhances our heritage as a Flower City, contributes to the economy and enhances the quality of life.

In the heart of the City is a thriving and vibrant Central Area which represents the centre for business, retail, entertainment, tourism, cultural and institutional activities as well as a range of housing, truly a place for people to live, play and work. In addition to the Central Area, other mixed-use corridors and nodes are located near major transit and transportation infrastructure, where people can easily access, in many cases without the need to drive. Other more local facilities and amenities such as schools, libraries, parks and shopping are planned to be within close proximity to home where residents can walk or cycle to.

There will be other reasons to reduce our reliance on the automobile with the City's extensive open space network of parks, and trails, natural heritage systems including valley and landscapes, trees, clean rivers and streams to enjoy. The built environment will be equally attractive as shaped by the City's endeavour to achieve a superior built form which adds to Brampton's vibrancy and sense of civic pride. Cultural heritage will be preserved and forms part of the functional components of the daily life. As promoted by the Flower City Strategy, Brampton will be a place where "families can stop and smell the roses and companies can put down roots of their own".

Brampton will continue to be a multi-dimensional, full service urban economy that will cater to the local as well as the global markets with its excellent infrastructure, highly skilled work force and proactive Official Plan. The strong economy will provide residents with ample employment and therefore the opportunities to live and work in the City. The shorter commute coupled with modal choices will contribute to a cleaner environment, better air quality and an overall sustainable lifestyle for Brampton residents.

Our Brampton, Our Future, The Vision







### Our Brampton, Our Future, The Vision

### **TABLE OF CONTENTS**

### PART ONE: THE GENERAL PLAN

### 1. OUR BRAMPTON, OUR FUTURE

- 1.1 Purpose of the Official Plan
- 1.2 The Official Plan Review
- 1.3 Format of the 2006 Official Plan
- 1.4 Interpretation of the Official Plan

### 2. CONTEXT OF THE 2006 OFFICIAL PLAN

- 2.1 Physical and Environmental Considerations
- 2.2 Social and Cultural Considerations
- 2.3 Economic Factors and the Role of Brampton
- 2.4 The Strategic Plan: Six Pillars Supporting Our Great City
- 2.5 Policies of Other Levels of Government

### 3. SUSTAINABLE CITY CONCEPT

- 3.1 Sustainable Planning Framework
- 3.2 Sustainable City Structure
- 3.3 Flower City Strategy
- 3.4 Sustainable Community Development Guidelines

Schedule "1"-City Concept

Schedule "1A"-Urban Growth Centre

Schedule "2"-Flower City Strategy Street Corridor Master Plan

### 4. POLICIES

Schedule "A"- General Land Use Designations

### 4.1 CENTRAL AREA

### 4.2 RESIDENTIAL

### Objectives

- 4.2.1 General Policies
- 4.2.2 Upscale Executive Housing



### **Table of Contents**



4.2.3	Estate Residential
4.2.4	Village Residential
4.2.5	Affordable Housing
4.2.6	Special Housing Needs
4.2.7	Design
4.2.8	Residential Land Supply
4.2.9	Residential Phasing

4.2.10 Monitoring

Schedule "A1"- Upscale Executive Housing Special Policy Areas

### 4.3 COMMERCIAL

$\sim$ 1	•	•
( )h	10ct	ives
くハ	ıccı	IVCS

4.3.1	General	Commercia	l Policies

4.3.2 Retail

4.3.3 Regional Retail

4.3.4 District Retail

4.3.5 Local Retail

4.3.6 Small Scale Commercial in Secondary Plans

4.3.7 Motor Vehicle Commercial

4.3.8 Live-Work Units

Schedule "A2"- Retail Structure

### 4.4 EMPLOYMENT LANDS

### Objectives

4 4 4	ъ.			
4.4.1	Business	•	rendon	۴
T.T.1	Dusiness	$\sim$	muu	L

4.4.2 Industrial

4.4.3 Office

4.4.4 The Mississauga Road Corridor (Bram West)

4.4.5 Bramalea South Gateway

4.4.6 South Fletcher's Courthouse Area

4.4.7 Bram East

4.4.8 Green Business/Eco-Business

### 4.5 TRANSPORTATION

### Objectives

- 4.5.1 Transportation System
- 4.5.2 Road Network
- 4.5.3 Transportation System and Demand Management Measures
- 4.5.4 Public Transit
- 4.5.5 Parking Management









4.5.6 Pathways System
-----------------------

- 4.5.7 Trucking and Goods Movement
- 4.5.8 Railways
- 4.5.9 Airport
- 4.5.10 Adverse Impacts
- 4.5.11 Implementation and Monitoring

Schedule "B"- City Road Hierarchy

Schedule 'B1"- City Road Right-of-Way Widths

Schedule "C" - Transit Network

Schedule "C1" - Major Pathway Network

### 4.6 NATURAL HERITAGE AND ENVIRONMENTAL MANAGEMENT

### Objectives

- 4.6.1 Watershed Plans and Subwatershed Studies
- 4.6.2 Environmental Implementation Reports
- 4.6.3 Storm Water Management
- 4.6.4 Groundwater Resources
- 4.6.5 Soils Conservation
- 4.6.6 Natural Heritage System
- 4.6.7 Valleylands and Watercourse Corridors
- 4.6.8 Woodlands and The Urban Forest
- 4.6.9 Wetlands
- 4.6.10 Environmentally Sensitive/Significant Areas
- 4.6.11 Areas of Natural and Scientific Interest
- 4.6.12 Fish and Wildlife Habitat
- 4.6.13 Environmental Buffers, Setbacks and Linkages
- 4.6.14 Greenbelt
- 4.6.15 Protecting Public Health and Safety

Schedule "D"- Natural Heritage Features and Areas

### 4.7 RECREATIONAL OPEN SPACE

### Objectives

- 4.7.1 General Recreational Open Space Policies
- 4.7.2 Public Parkland
- 4.7.3 Parks Hierarchy
- 4.7.4 Natural Heritage Features
- 4.7.5 Conservation Areas
- 4.7.6 Private Commercial Recreation
- 4.7.7 Secondary Plan Considerations
- 4.7.8 Community Block Plan Considerations
- 4.7.9 Open Space Linkages
- 4.7.10 Specific Needs of Residents



### **Table of Contents**





Schedule "E"- Major Recreational Open Space

### 4.8 INFRASTRUCTURE AND UTILITIES

### Objectives

- 4.8.1 Sanitary Sewerage
- 4.8.2 Water Supply
- 4.8.3 Gas and Oil Transmission Pipelines
- 4.8.4 Hydro-Electric Power, Telecommunications and other Cabled Services
- 4.8.5 Integrated Waste Management

Schedule "F" - Infrastructure, Utilities and Resources

### 4.9 INSTITUTIONAL AND PUBLIC USES

### Objectives

- 4.9.1 General Policies
- 4.9.2 Design
- 4.9.3 Accessibility
- 4.9.4 Long Term Care Centres
- 4.9.5 Health Care Facilities
- 4.9.6 Educational Facilities
- 4.9.7 Public Recreation Facilities
- 4.9.8 Places of Worship
- 4.9.9 Libraries
- 4.9.10 Police, Fire and Emergency Services
- 4.9.11 Day Care Centres
- 4.9.12 Other Public Uses
- 4.9.13 Cemeteries

### 4.10 CULTURAL HERITAGE

### Objectives

- 4.10.1 Built Heritage
- 4.10.2 Cultural Heritage Landscape
- 4.10.3 Heritage Conservation District
- 4.10.4 Areas with Special Heritage Character
- 4.10.5 Heritage Cemeteries
- 4.10.6 Archaeological Resources
- 4.10.7 Flower City Strategy
- 4.10.8 City-owned Heritage Resources
- 4.10.9 Implementation

Cultural Heritage Map









### 4.11 URBAN DESIGN

### Objectives

- 4.11.1 Physical Design and the City Concept
- 4.11.2 The Public Realm
- 4.11.3 Elements of Built Form
- 4.11.4 Implementation

### 4.12 FINANCIAL AND PHASING

- 4.12.1 Financial
- 4.12.2 Phasing

### 4.13 PARKWAY BELT WEST

### 4.14 SPECIAL STUDY AREAS, CORRIDOR PROTECTION AREAS AND SPECIAL LAND USE POLICY AREAS

- 4.14.1 Special Study Areas
- 4.14.2 Corridor Protection Areas
- 4.14.3 Special Land Use Policy Areas

### 4.15 NORTH WEST BRAMPTON URBAN DEVELOPMENT AREA

### 4.16 AGRICULTURE

### Objectives

- 4.15.1 Agriculture
- 4.15.2 Promotion of Agricultural Uses
- 4.15.3 Environment
- 4.15.4 Phasing: Availability/Long Term Sustainability of Agricultural Land
- 4.15.5 Site Specific Designations

### 5. IMPLEMENTATION

- 5.1 Interpretation of the Plan
- 5.2 Definitions
- 5.3 Official Plan Management
- 5.4 Secondary Plans
- 5.5 Community Block Plans
- 5.6 Subdivision Approval
- 5.7 Site Plan Control
- 5.8 Zoning By-laws



### Table of Contents



5.9	Holding By-laws
5.10	Temporary Use By-laws
5.11	Interim Control By-laws
5.12	Density Bonus By-laws or Density Transfers
5.13	Community Improvement
5.14	Minimum Maintenance and Occupancy By-law
5.15	Committee of Adjustment
5.16	Land Division
5.17	Consent Policy
5.18	Legal Non-Conforming Uses
5.19	Demolition Control
5.20	Central Area Revitalization
5.21	Parkland Dedication
5.22	Permitted Exemptions and Reductions
5.23	•
5.24	Development Charges By-law
5.25	Conservation Authorities
5.26	Other Legislation
5.27	Other Levels of Government
5.28	Private Sector
5.29	Public Participation
5.30	Public Meetings
5.31	Budgeting and Development Phasing
5.32	Pre-Consultation and Complete Submission Requirements
5.33	Impact Studies
5.34	Development Permit System Areas
5.35	Tertiary Plans
C.L. J. 1	"C" CI DI 4
seneaute	"G" – Secondary Plan Areas

PART TWO: SECONDARY PLANS

Schedule "H" - Community Block Plan Areas

Secondary Plans 1-55

### PART THREE: BLOCK PLANS

### **APPENDICES**

Appendix A Relationship between Density Measures

Appendix B Peel Region Official Plan Schedule A - Core Areas of the Greenlands System in Peel

Appendix C Development, Interference with Wetlands and Alterations to Shorelines and Watercourses Regulation Mapping









### 1. OUR BRAMPTON, OUR FUTURE

The City of Brampton has grown to be one of the largest and most prosperous cities of the Greater Toronto Area - Hamilton (GTAH). Supported by a culturally diverse population and a strong economy, the City has emerged to become an exciting municipality with a growing sense of civic pride.

Our Brampton Our Future epitomizes the view and approach used by the City in formulating this document along with the sense of stewardship that has evolved in the City of Brampton. The Official Plan review process proactively engaged Brampton citizens, business and stakeholder groups to acquire feedback and to foster a sense of ownership of the new Official Plan. It is clear that today's Bramptonians expect a lot more from their community in all facets of life.

The intent of this Official Plan is to build on this sense of civic pride and to move more aggressively towards a sustainable community that caters to the needs and desires of its residents now and in the future. By maintaining the dialogue of the Official Plan review and engaging Brampton's stakeholders, we will shape the future of Brampton as we strive together to reach our full potential, and develop a distinct community.



The City of Brampton Official Plan charts the course for land use decision-making within the municipality to 2031. The Plan is used to guide many development and infrastructure decisions on issues such as land use, built form, transportation and the environment. This Official Plan sets the groundwork for addressing the challenges of growth and positioning Brampton's future as a preferred choice to live, work and play.

The purpose of the Official Plan is to give clear direction as to how physical development and land-use decisions should take place in Brampton to meet the current and future needs of its residents. It is also intended to reflect their collective aims and aspirations, as to the character of the landscape and the quality of life to be preserved and fostered within Brampton. The Plan also provides policy guidance to assist business interests in their decision to invest and grow in the City of Brampton. Finally, the Plan clarifies and assists in the delivery of municipal services and responsibilities.

The Official Plan is a document authorized under Part I of the *Planning Act*, which constitutes a legal document upon adoption, by the City of Brampton and approval by the Region of Peel. The Plan is more than just a statement of goals, and objectives but also represents the collective vision of the City Council, which indicates the proposed form, extent, direction and rate of growth for the City of Brampton.



### Our Brampton, Our Future

City of Brampton Official Plan 2006 September 2020 Consolidation



The Official Plan has the legal effect of prohibiting the municipality from undertaking public works or passing by-laws, which do not conform to the Official Plan. The Plan specifies and references policies and guidelines for new residential and employment development, urban improvement, and protection of natural and cultural heritage. In a broader context, the Plan incorporates approved planning policies of senior levels of government and is an integral part of a multiple-interest planning process.

### 1.2 THE OFFICIAL PLAN REVIEW

Brampton City Council adopted this Official Plan on October 11, 2006. The Regional Municipality of Peel partially approved the Plan on January 24, 2008, and it was subsequently partially approved by the Ontario Municipal Board on October 7, 2008.

The Official Plan has been subsequently modified through a series of amendments since its approval. In accordance with Section 5.3.1 of the Official Plan and Section 26(1) of the Planning Act, the Places to Grow Act and input received at a Council meeting held in April 2007, City Council directed City staff to undertake a review of the Official Plan to conform to Places to Grow – Growth Plan for the Greater Golden Horseshoe.

The objective of periodic reviews of the Official Plan is to maintain a contemporary Official Plan, which reflects community interests while fulfilling its primary role of directing the physical development of the City, and accounting for social, economic, environmental and other relevant considerations.

### 1.3 FORMAT OF THE 2006 OFFICIAL PLAN

This Brampton Official Plan document consists of three parts:

Part I: The General Plan (hereafter referred to as "the Plan" or "this Plan"): establishes the general direction for planning and development in Brampton by prescribing goals, objectives, and policies for land use planning in the City. It includes Sections 1 to 5 of this Plan.

Part II: The Secondary Plans: implement and adapt the direction of the General Plan in response to the specific circumstances of individual planning districts. In many cases, the policies of Secondary Plans will be more detailed and/or restrictive, but consistent with the policies of the General Plan.

Community Block Plans: implement the policies of Secondary Plans on a sub-area basis by coordinating completion of detailed environmental, servicing, transportation, urban design and growth management analysis and approvals.

OP2006-43

Our Brampton,
Our Future



Part III:



The formally approved sections within these three parts (General Plan, Secondary Plans and Community Block Plans) and Schedules "1" to "H" constitute the approved part of the Official Plan. Photographs and illustrations are provided to assist understanding of the Plan but they do not form an official part of this Plan.

### 1.4 INTERPRETATION OF THE OFFICIAL PLAN

The Council of the City of Brampton is responsible for interpreting any objective, policy, general provision or map contained within the Official Plan. The boundaries between various land uses, specific quantities, proportions, dates and locations of this Plan represent the desired intent of the municipality but are not to be considered as rigid, absolute standards. Sufficient flexibility is intended to permit minor variations without the necessity of a formal amendment to the Plan.

Schedules "1" to "H" of this Plan are graphical expressions or representations of various policies of this Plan. To ascertain the policies applying to a particular area, all of the Schedules of the Plan must be consulted. Schedule "A" indicates the General Land Use Designations committing the use of land. The remaining Schedules should be considered overlays that impose further restrictions or indicate additional detail. The text will take precedence in the case of any discrepancy between the text and the schedules of the Official Plan.

The Appendix provides background information related to the interpretation and implementation of policies, but is not part of the approved Plan.

The Secondary Plans (Part II of the Official Plan), more particularly described in Part II for each Secondary Plan Area, consist of unrepealed portions of the 1978 Consolidated Official Plan of the City of Brampton Planning Area and amendments thereto, unrepealed Chapters of Part IV of the 1984 Official Plan and amendments thereto, and Chapters to Part II of the 1997 Official Plan and amendments thereto. These Secondary Plans are incorporated into and form part of the Official Plan.

Where there is conflict or inconsistency between a provision in the current Official Plan and a provision in a Secondary Plan (whether directly in the text or included by reference), the current Official Plan shall prevail. When such a conflict is identified, efforts shall be made to revise the plans to correct the conflict.

Reference to any provision of an Official Plan or a Secondary Plan (whether directly in the text or included by reference) that is superseded by a more recently adopted equivalent provision shall be deemed to be reference to the more recently adopted equivalent provision.

When a provision in a Secondary Plan refers to an apparently repealed provision in a repealed Official Plan (e.g. the 1984 Official Plan, the 1993 Official Plan or the





1978 Consolidated Official Plan), the referenced provisions shall be considered to be an active applicable part of the secondary plan unless,

- a) The reference provision is in conflict with the current Official Plan;
- b) The referenced provision is superseded by a more recently adopted equivalent provision; or
- c) It is evident that it was the intention of Council at the time of the repeal of the preceding Official Plan that the referenced provision was not to be considered active and applicable for such Secondary Plan purposes in the future.

Our Brampton, Our Future







### 2. CONTEXT OF THE 2006 OFFICIAL PLAN

The Greater Toronto Area-Hamilton (GTAH) is one of the fastest growing regions in North America. It is the destination of choice for many people looking to relocate from other parts of Canada and around the world because of its high quality of life and economic opportunities. Communities within the GTAH will continue to experience the benefits that come with growth including vibrant, diversified economies, higher education institutions, arts, culture and recreation.

Within the GTAH, the City of Brampton is located northwest of Toronto in the Regional Municipality of Peel. The City of Brampton was formed in 1974 by the amalgamation of the former Town of Brampton, parts of the former Town of Mississauga and the former Townships of Toronto Gore and Chinguacousy. The City of Brampton Planning Area, as defined in Bill 138, an Act to establish the Regional Municipality of Peel, as amended, represents a landmass of approximately 26,900 hectares (66,469 acres).

Over the past several decades, growth in the GTAH, especially employment growth, has been increasingly concentrated in the western half of the region. Today, the centre of gravity of the GTAH is as likely to be considered Lester B. Pearson International Airport as opposed to downtown Toronto. Brampton is well placed in this context, both to attract employment and residential growth within the western part of the GTAH. While housing markets are always cyclical, the attractiveness of the western half of the GTAH is unlikely to change significantly.

This Official Plan recognizes that the City of Brampton will absorb much of the growth that is forecasted for the GTAH region over the life of this plan, especially for ground related housing development. As the land supply dwindles in other areas of the GTAH, the City of Brampton provides opportunities to accommodate future residential and employment growth within the built boundary and its designated Greenfield areas. According to Provincial forecasts set out in the Growth Plan for the Greater Golden Horseshoe, the GGH, including the GTAH is forecast to grow from 7.8 million people in 2001 to 11.5 million in 2031. In 2011, Brampton's population was at 524,000 people. Brampton's population is forecast to reach 727,000 people by 2031.

Brampton will experience increased demands for employment lands in the coming years due to the long term outlook for economic growth in the GTAH, the building out of Mississauga's supply of greenfield employment lands, and the availability of employment land in the City near major transportation facilities. The employment level for Brampton is forecast to reach 314,000 jobs by 2031.

With new growth, the City depends on its Official Plan to not only direct growth but to also provide the flexibility that is essential for mature neighbourhoods and business parks to adapt in the face of changing economic, social, physical and environmental considerations.

OP2006-43





OP2006-43



Peel Region and Surrounding Areas

# Context of the 2006 Official Plan

City of Brampton Official Plan 2006 September 2020 Consolidation The following population, housing and employment forecasts are being used by this Official Plan to guide policy and land-use decision making to 2031.

# Population, Household and Employment Forecasts

	2011	2021	2031
Population*	510,000	635,000	727,000
Housing Units	143,000	184,000	214,500
Employment	182,000	280,000	314,000

\*The Population forecasts include the 4.2% census undercount

These forecasts have been incorporated into the Official Plan to comply with the Regional forecasts as set out in Regional Official Plan Amendment 24 (ROPA 24) and will be used to plan and manage growth within the Region to 2031. These forecasts will be reviewed from time to time, commensurate with the Province's review of the forecasts in the Growth Plan and changing Provincial Plans. It is acknowledged that alternate forecasts are needed and following the Provincial update to the Growth Plan, an amendment will be brought forward dealing with revised forecasts.

### 2.1 PHYSICAL AND ENVIRONMENTAL CONSIDERATIONS

The City of Brampton is located about 45 kilometres from downtown Toronto. The inter-city links already include several major highways (Highway (Hwy) Nos. 401, 410, 407 and 427) as well as GO train/bus services. Both Canadian National Railway (C.N.R.) and Canadian Pacific Railway (C.P.R.) lines traverse Brampton and provide spur line access to industrial areas. The C.N.R. Brampton Intermodal Terminal is situated between Airport Road and Goreway Drive to the north of Steeles Avenue, while the C.P.R. Intermodal Terminal is located to the east of Highway 50 in the City of Vaughan. Lester B. Pearson International Airport, is within a 30-minute drive from Brampton's Central Area, and is an additional factor making the City attractive for commercial and industrial investment. Within the life of this Plan, it is anticipated that Hwy 410 and Hwy 427 will both be extended further north beyond Brampton's municipal border. An additional major north-south transportation corridor through the west side of Brampton or parts thereof is also anticipated to be developed within the timeframe of this Plan. As well, Brampton Civic Hospital opened in 2007.

The physiography of the City of Brampton is dominated by the gently rolling Halton-Peel till plain, with overlay areas of clay and silty sand, lacustrine till, moraine topographic features, and sand plain. The principal vegetation corridors are the valley systems, predominated by the Credit River and the western tributaries of the Humber River. Groundwater generally follows the trend of surface water movement and topography. The Brampton esker represents a distinct hydrogeological feature extending over 8 kilometres in a southeasterly direction from Heart Lake to south of Bovaird Drive with substantial reserves of sand and gravel forming a major aquifer and important regional groundwater supply. The after-use of these pits for primarily recreational and residential purposes is an important part of the Plan.



Two major conservation areas (Claireville and Heart Lake), together with additional lands owned by the Toronto and Region Conservation Authority are significant permanent open space resources. Also contributing to open space resources are the City's park system and the natural heritage features and areas acquired and secured through the development approvals process.

The major waterways traversing Brampton - the Etobicoke Creek, Fletchers Creek, Mimico Creek, Credit River and Humber River - represent the backbone of the City's natural heritage system. These land and water ecosystems provide both constraints and opportunities to development – natural environmental hazards and the biodiversity and beauty from sensitive lands. The protection of the natural heritage system provides environmental, ecological and social values that will improve the quality of life in the City including passive recreational opportunities and natural aesthetic relief and buffering from built form.

Approximately 500 acres (200 ha.) adjacent to the Credit River Valley have been identified as Protected Countryside, and the remaining length of the Credit River, as well as the Etobicoke Creek and three tributaries of the West Humber River System have been identified as River Valley Connections in the Provincial Greenbelt Plan. These watercourse and valley systems connect Brampton to lands included in the Niagara Escarpment Plan and Oak Ridges Moraine Conservation Plan to Lake Ontario.

This Plan promotes the principles of sustainability and an ecosystem approach to planning where the environment is considered on a level with social, economic and cultural concerns. The approach recognizes the dynamic interrelationship of all elements of a biophysical community, which require long-term management to achieve a sustainable, healthy ecosystem. An ecosystem approach works on multiple levels of system-based planning, from higher order Official Plan policies, to subwatershed studies, to site specific implementation policies and requirements are a component of this approach.

### **Objectives**

It is the objective of this Official Plan to:

- Maximize the City's strategic position within the GTAH by developing, managing and enhancing our environmental, cultural, social and economic links with the balance of the GTAH including the development of sustainable infrastructure and a multi-modal transportation system of transit, roads and pathways;
- b) Conserve and protect the City's natural heritage system and quality of life through sustainable development practices, sound natural hazard management, and a systems-based ecosystem approach to land-use planning and development; and
- c) Fostering a culture of conservation to address water and energy conservation, air quality protection and waste management that will assist to mitigate and adapt to climate change.

OP2006-74

OP2006-74

Context of the 2006 Official Plan





OP2006-74

### 2.2 SOCIAL AND CULTURAL CONSIDERATIONS

According to the 2011 Census, the City of Brampton reached a population of 524,000. This represents an increase of 94,000 people since 2006. It is anticipated that Brampton will continue to experience a high growth rate, attracting a large share of Peel Region's growth, particularly since the City of Mississauga's greenfields are just about developed and Brampton continues to have a supply of developable land within its municipal boundaries.

Brampton's population will reflect the aging trend of the Canadian population as a whole. In anticipation of the needs of older people as well as the need to conserve energy, the Plan emphasizes an integrated, pedestrian oriented urban structure with community services and shopping readily accessible in the Downtown and throughout the City. This Plan aims to facilitate the mobility of our aging population so that they may take full advantage of the many community services and programs available in Brampton such as assisted living, dietary services, and health care. The aging population must be able to optimize the enjoyment and independence of their lives free of any impediments.

Creating a barrier free municipality is an important theme of this Official Plan. The City is committed to ensuring that people of all ages and abilities enjoy the same opportunities as they live, work, play, visit and invest in our City. The prevention of new barriers and the reduction and removal of existing barriers for people with disabilities is essential for providing increased accessibility in a fiscally responsible manner. The City recognizes that enhancing accessibility is sound public policy that provides increased opportunities, inclusion and dignity for people of all ages and abilities.

This Plan also recognizes that Brampton's population consists of many cultures and that the City has become a point of destination for new immigrants. Brampton's diverse population has enriched the City with cultural amenities and new ways of thinking. It is essential that this Plan remains flexible and adaptive to the changing face of Brampton, by keeping communication channels open and actively engaging residents and businesses.

Brampton's rich cultural heritage also provides a foundation for planning the future of the City as our heritage resources and assets contribute to the identity, character, vitality, economic prosperity, quality of life and sustainability of the community as a whole. Cultural heritage is more than just buildings and monuments, and includes a diversity of tangible and intangible resources, including structures, sites, natural environments, artifacts and traditions that have historical, architectural, archaeological, cultural and contextual values, significance or interest.

A wide mixture and range of housing within neighbourhood districts represents a key objective of the Official Plan. Within this framework, a variety of neighbourhoods each with its own individual character can exist side-by-side and share community services. The focus of the Official Plan's housing policy is to provide the opportunity to accommodate the entire housing continuum to meet the needs of a diverse community.

OP2006-74

Context of the 2006 Official Plan



Creating a barrier free environment and dealing with the changing face of Brampton, including an aging population, new immigrants and a growing lower income group in the urban area, will require a multi-faceted social services system. This Plan recognizes that cooperation from all levels of government, the general public and business will be an integral part of dealing with growth and the demographic changes that brought about, typical of other GTAH communities.

## **Objectives**

It is the objective of this Official Plan to:

- a) Remain flexible to the changing face and needs of Brampton by fostering an open dialogue through active citizen participation with Brampton residents and employers;
- b) Promote a barrier free municipality that provides increased opportunities, inclusion and dignity for people of all ages and abilities in all aspects of design, planning and policy development;
- c) Work with all levels of government and City residents to facilitate the provision of social services systems that empower Bramptonians to strive and reach their full potential; and,
- d) Recognize that Brampton's cultural heritage is an integral element of a sustainable community, together with the City's natural heritage system, the community's social development and its physical design.

OP2006-74

### 2.3 ECONOMIC FACTORS AND THE ROLE OF BRAMPTON

Brampton's current economy has evolved from the growth processes that have been at work in the GTAH economy over the past three decades and will continue to evolve in response to changing economic forces.

From an independent agricultural community to a major centre of commerce serving the surrounding rural areas, to a major residential satellite of Toronto, to a major industrial suburb, to a multi-dimensional full service urban economy, these are the growth phases, which represent Brampton's economic history and near future.

Large-scale industrial development started in Brampton only 40 years ago, but today this sector represents the major employer for Brampton residents. Office and service facilities have followed manufacturing but at a slower pace. This Plan aims to encourage an appropriate mix of industrial and manufacturing employment with office development opportunities in strategic locations.



The Auto Industry is a major employer in the City

# Context of the 2006 Official Plan





Industrial Lands - Biscayne Crescent



Coca Cola Bottling Company



# Context of the 2006 Official Plan

City of Brampton Official Plan 2006 September 2020 Consolidation Excellent existing and future access via road, rail and air ensures a good competitive position for Brampton in attracting commercial, office and industrial establishments. A strong, non-residential assessment together with sound financial management are essential to support a desirable quality of life as the City continues to grow. As a result, the rate of growth must be related and linked to the City's ability to maintain a favourable financial position.

Brampton's ability to compete in the global marketplace over the next two decades will be determined by how responsive the local economy can be to accommodate new world-wide patterns of business development: the new information industries, business services, growth in personal and leisure services, technological advances in production processes, the home occupation phenomenon, changes in the composition of population, labour force and employment, and the rapid evolution of a global economy.

### **Objectives**

It is the objective of this Official Plan to:

- Encourage an appropriate mix of industrial and manufacturing employment with office development opportunities in strategic locations;
- b) Ensure that overall job growth is appropriately balanced with population growth; and,
- c) Facilitate employment opportunities by providing the land and infrastructure to remain flexible to the influences of the global economy and the changing needs of business.

# 2.4 THE STRATEGIC PLAN: SIX PILLARS SUPPORTING OUR GREAT CITY

Through sound administration and responsible government, the City has initiated and completed a number of programs aimed at providing citizens with the highest quality of life. Guiding all City initiatives is a vision formulated with extensive input from the public, business and the City's employees. It is a vision that is carved out of the City's past experiences and evolving relationship with the rest of the GTAH. That vision is to form "a vibrant, safe and attractive city of opportunity where efficient services make it possible for families, individuals including persons with disabilities and the business community to grow, prosper and enjoy a high quality of life".

The City's Strategic Plan represents a blueprint of the City's overall development and management, and is the foundation upon which all future City plans, including the Official Plan will be based. The Six Pillars i.e., the main components of the Strategic Plan include Modern Transportation Systems; Managing Growth; Protecting our Environment, Enhancing Our Neighbourhoods; A Dynamic and Prosperous Economy; Community Lifestyle and, Excellence in Local Government. It is the intent of this Official Plan to advance the objectives of the Strategic Plan in all matters of land-use planning and policy development.







### 2.4.1 Modern Transportation Systems

Through the City's Transportation and Transit Master Plan and other servicing plans, Brampton will develop a safe, efficient and accessible transportation system for moving people, including persons with disabilities, and goods, as well as provide improved and efficient linkages within the Greater Toronto Area.

# 1.0 Modern Transportation Systems

### **Objectives**

It is the objective of this Official Plan to:

- a) Create an integrated and expanded transportation network to provide a high level of service tied to the rate of distribution of growth within the City and to enhance accessibility for all residents including persons with disabilities;
- b) Expand public transit service for Brampton's residents including persons with disabilities and employers and to provide seamless connections to popular destinations within the GTA; and,
- c) Build a pathway system that is accessible to all including persons with disabilities through a series of walking, cycling and multi-use trails that connects Brampton's major destinations and links with other trails systems outside Brampton.



Highway 410

## 2.4.2 Managing Growth

Brampton administers a Growth Management Program that coordinates and stages the level and distribution of new development in relation to the delivery of specific infrastructure (roads, sewers and water) and community services (schools, fire stations, parks and recreation facilities and transit) required to support such growth in a manner that minimizes public costs and optimizes service levels to both residents and business.





# Context of the 2006 Official Plan



OP2006-43



OP2006-43

# Context of the 2006 Official Plan

City of Brampton Official Plan 2006 September 2020 Consolidation

# **Objectives**

It is the objective of this Official Plan to:

- a) Maintain an effective development approval process that optimizes the public and economic benefits of growth, while working to provide the necessary services and infrastructure to serve residents and businesses today and in the future;
- b) Promote balanced land-use development that will accommodate population, housing and employment growth to 2031, through community block planning, higher density and mixed-use development in the Central Area, including the Urban Growth Centre, along intensification corridors and around mobility hubs and major transit station areas and by designating sufficient commercial lands;
- c) Direct a portion of new residential development annually to within the built- up area;
- Reinforce Downtown Brampton and the Central Area as a primary location for a significant amount of housing and employment growth, including business, shopping, dining, entertainment, recreation and cultural uses and significant transportation infrastructure;
- e) Promote economic prosperity, improve live/work ratios and enhance the economic integrity of the municipality by ensuring that an appropriate amount of land is designated for employment uses, and mixed-use development; and,
- f) Promote the efficient use of existing City and Regional services and infrastructure.

### 2.4.3 Protecting Our Environment, Enhancing Our Neighbourhoods

Brampton is committed to conserving and protecting the natural heritage system for the citizens of Brampton to enjoy and building a community that preserves Brampton's cultural heritage and achieves a high standard of civic design for the whole City. When planning and designing transportation corridors to achieve transit-oriented, mixed-use development, the City recognizes the importance of accessibility and pedestrian-friendly streetscapes. The City further recognizes that healthy, sustainable communities integrate natural systems that provide for an accessible parks and recreation system that is based within a cohesive and comprehensive natural heritage system.

Brampton also recognizes that climate change is an issue that will affect the entire community and the City's corporate operations and management. The City will work to foster a culture of conservation to address water and energy conservation, air quality protection and waste management through strengthening and coordinating the City's land use planning, natural heritage and environmental management, and recreational and cultural heritage practices.





The City Council has adopted the Development Design Guidelines to guide the development and planning of Brampton to promote high physical design standards for civic and private projects; and to implement sustainable development objectives including the creation of highly liveable, compact, integrated and transit-supportive communities and to ensure interfacing the urban built form with the natural heritage system to contribute to natural features, functions and linkages.

# **Objectives**

It is the objective of this Official Plan to:

- a) Preserve the City's diverse natural and cultural heritage for generations to come by ensuring development is sensitively located, integrated and compatible with the natural environment and existing cultural landscapes;
- b) Promote the development of attractive, well-functioning and accessible communities through design guidelines including the City of Brampton Accessibility Technical Standards and to recognize the importance of accessible, pedestrian-friendly and transit oriented development;
- c) Conserve and protect the long term ecological function and biodiversity of the natural heritage system;
- d) Ensure that the community is protected from environmental pollution and nuisance;
- e) Promote development and land use patterns that do not pose a risk to public health and safety in areas that are affected by either human and/or natural hazards;
- f) Promote the accommodation of projected growth while reducing the environmental impact of urbanization through the use of green infrastructure, green development incentives and sustainable best management measures;
- g) Foster a culture of conservation that will advocate corporate and community responsibilities for the application of practical and progressive energy, soil, water and air conservation standards;
- h) Develop strategies and programs that address identification, management and monitoring of natural heritage features and recreational open space to restore, enhance and link the natural heritage system; and,
- i) Enhance the image of Brampton through the promotion of the Flower City Strategy in all aspects of development.

OP2006-43









Italpasta Limited, Nuggett Court



5.0 Community Lifestyle



Brampton Soccer Leagues

# Context of the 2006 Official Plan

City of Brampton Official Plan 2006 September 2020 Consolidation

# 2.4.4 A Dynamic and Prosperous Economy

The City is committed to sustaining Brampton's position as one of Canada's most dynamic and prosperous local economies by attracting and retaining targeted employment growth in strategic locations, including Brampton's Downtown and Central Area; supporting a competitive business infrastructure; achieving excellence in advanced manufacturing and design technology; promoting local job growth through entrepreneurship; and by promoting Brampton's identity to key decision makers throughout the world.

### **Objectives**

It is the objective of this Official Plan to:

- Attract Brampton's share of the Province's growth in terms of population and employment through a balanced and diverse local economy and the promotion of cultural diversity that is supported by the appropriate infrastructure;
- Support a competitive business structure through efficient transportation and telecommunications infrastructure, and making it easier for business to obtain strategic economic development information and professional resources;
- c) Promote sustainable green business and eco-business zones that encourage and demonstrate environmentally responsible corporate programs and contribute to a sustainable, healthy community; and,
- d) Promote Brampton as a tourist destination in partnership with Brampton business associations, City departments, senior levels of government, and community stakeholders.

### 2.4.5 Community Lifestyle

It is the City's goal to continue to provide a high level of service excellence in areas that Brampton residents are most proud of, namely: parks, recreation and sports; police and emergency services; cleanliness; multiculturalism; arts and culture; and Brampton's rich history.

OP2006-43





### **Objectives**

It is the objective of this Official Plan to:

- a) Foster a unique sense of civic pride and local identity that caters to the City's cultural diversity and unique amenities;
- b) Ensure that people of all ages and abilities enjoy the same opportunities as they live, work, play, visit and invest in our City;
- c) Provide safe, integrated communities that are supported by exceptional emergency services and risk management programs;
- d) Provide natural heritage and recreational open space systems and related resources for residents including those with disabilities to enjoy and pursue environmental, recreational and other leisure activities; and,
- e) Conserve and integrate cultural heritage resources with the development of the City's natural heritage and recreational open space systems, its social development and its physical design, as appropriate.

OP2006-74

### 2.4.6 Excellence in Local Government

Brampton strives to be a leader in responsible government that caters to the needs and desires of its residents and employers. The City is committed to delivering the services that the community values most in an effective and efficient manner.

### **Objectives**

It is the objective of this Official Plan to:

- a) Foster a high level of citizen participation and maintain an environment of open communication that invites the public to participate in open decision-making process concerning City services and operations;
- b) Provide service plans that are sustainable and responsive to the changing community needs;
- c) Facilitate long-range financial strategies that maintain a competitive level of municipal taxation and user fees; and,
- d) Provide increased accessibility in a fiscally responsible manner through the prevention of new barriers and the reduction and removal of existing barriers for persons with disabilities.





Mayor's Town Hall Meeting





#### 2.5 POLICIES OF OTHER LEVELS OF GOVERNMENT

A variety of planning, regulatory and financial policies of other levels of government have an impact on the preparation of a new Official Plan for Brampton. Some of these constitute statutory requirements which the City's policies must conform. Others, particularly financial assistance programmes, are of a supportive nature.

### 2.5.1 Federal Government

In the year 2000, the Federal Government created the Infrastructure Canada Program aimed at improving infrastructure in Canada's urban and rural communities and to improve quality of life through investments that protect the environment and support long-term community and economic growth. This Official Plan recognizes the Federal Government's renewed support on matters related to urban municipalities and anticipates taking full advantage of the resources offered through the Infrastructure Canada Program for several Brampton infrastructure and sustainable development initiatives.

Other regulatory policies under Federal jurisdiction with an impact on planning in Brampton are those relating to the Lester B. Pearson International Airport. This major transportation facility offers excellent accessibility to Brampton's employment areas but also represents a significant constraint within noise sensitive zones. The federal government also maintains regulatory policies under the Federal Fisheries Act for the protection of fish habitat.

### **Objectives**

It is the objective of this Official Plan to:

- a) Work together with the Federal Government on matters affecting urban development in Brampton and take full advantage of the Federal Infrastructure Program in terms of funding and support;
- b) Work with the Greater Toronto Airport Authority (GTAA) to facilitate their operations and delivery of air services to serve Brampton residents and businesses; and,
- c) Ensure compliance with all the relevant federal regulations and policies.



#### 2.5.2 Provincial Government

The Provincial Government is a planning authority in Ontario. Under the Planning Act, the Province delegates some of its planning authority to the municipalities while retaining control through the approval process. Municipalities must conform to approved policies of the Provincial government and its agencies. The Ministry of Municipal Affairs and Housing has delegated much of the planning authority to the regional and local municipalities. The Region of Peel has been delegated this authority. The Province has also implemented a "one-window" approach for providing comments on provincial matters. This "one-window" approach streamlines and coordinates the input of information that was previously provided individually by the Provincial Ministries of Municipal Affairs and Housing; Natural Resources; Transportation; Citizenship, Culture and Recreation; Agriculture, Food and Rural Affairs; Environment and Infrastructure; and Northern Development and Mines.

Matters of Provincial interest, as set out in the *Planning Act*, include among other matters, the protection of the natural environment, public health and safety, the provision of educational, health, transportation services, the financial well being of the municipalities and the provision of a range of housing types. The major Provincial policies affecting Brampton are those concerning the effective and efficient use of land, resources, infrastructure, public services and facilities, and the long term protection of ecological function and biodiversity of the natural heritage system.

Among other matters, the Province has embarked upon a number of planning policy initiatives during this Official Plan Review which will have an impact on the City:

- Greenbelt Act, 2005 and Greenbelt Plan
- Strong Communities Act, 2004
- The Planning and Conservation Land Statute Law Amendment (Bill 51)
- Provincial Policy Statement 2005
- Places to Grow Act, 2005 and Places to Grow Better Choices, Brighter Future - Growth Plan for the Greater Golden Horseshoe, 2006
- Accessibility for Ontarians with Disabilities Act, 2005

#### Greenbelt Plan

The Greenbelt Plan is prepared under the *Greenbelt Act, 2005*. It identifies where urbanization should not occur in order to provide permanent protection to the agricultural land base and the ecological features, functions and linkages of the natural heritage system. The Greenbelt Plan includes lands within, and builds upon the ecological protections provided by the Niagara Escarpment Plan (NEP) and the Oak Ridges Moraine Conservation Plan (ORMCP). It also complements and supports other provincial initiatives such as the Parkway Belt West Plan and the Rouge North Management Plan.





OP2006-43

About 200 hectares (500 acres) of land in Northwest Brampton are affected by the Greenbelt Plan and are identified as "Protected Countryside". This land predominantly follows the Credit River Valley and includes a protective buffer on the north side of the valley. Several layers of policy provide protection for Credit River Valley in addition to the policies of this Official Plan, the Region of Peel Official Plan and Credit Valley Conservation policies. In addition to lands in the Protected Countryside, the remaining length of the Credit River, as well as the Etobicoke Creek and three tributaries of the West Humber River system have been identified as River Valley Connection in the Greenbelt Plan. These watercourse and valley systems connect Brampton to land included in the Niagara Escarpment Plan and Oak Ridges Moraine Conservation Plan to Lake Ontario.

The City is undertaking a Greenbelt Plan conformity exercise to bring the Official Plan into full conformity with the Greenbelt Plan, including mapping. Until such time as the conformity exercise is complete, the applicable policies in the Greenbelt Plan, the Region of Peel Official Plan and the policies in Section 4.5.14 of this Plan apply.

## Strong Communities (Planning Amendment) Act, 2004

On November 30, 2004, the Strong Communities (Planning Amendment) Act, 2004, (Bill 26) received Royal Assent. This Act gives municipalities additional time to review and approve development applications and prevents appeals to the Ontario Municipal Board of urban expansions opposed by municipal governments. The Act allows the Province to declare certain matters under appeal to the Ontario Municipal Board to be of provincial interest. The Strong Communities (Planning Amendment) Act, 2004, also requires that planning decisions "shall be consistent with" the Provincial Policy Statement, which provides direction for all land use planning decisions. The "shall be consistent with" provision came into effect on March 1, 2005 to coincide with the new Provincial Policy Statement (2005) and will apply to those applications and matters commenced on or after March 1, 2005.

### The Planning and Conservation Land Statute Law Amendment (Bill 51)

The Planning and Conservation Land Statute Law Amendment Act, generally referred to as Bill 51, implements numerous amendments to the Planning Act and the Conservation Land Act. Bill 51 modifies aspects of the land use planning process, provides additional tools for implementing provincial policies and gives further support to sustainable development, intensification and brownfield sites.

It is anticipated that further updates as experienced with Bill 51 provisions may

occur as municipalities throughout Ontario identify opportunities to best implement the new Planning Act provisions. To date, the updated requirements for public meeting, pre-consultation and complete submissions have been implemented

as part of this Plan.

OP2006-43

# Context of the 2006 Official Plan



# Our Future

### **Provincial Policy Statement**

The Provincial Policy Statement (PPS) is issued under the authority of Section 3 of the *Planning Act*. It provides direction on matters of provincial interest related to land use planning and development, and promotes the provincial "policy-led" planning system that recognizes and addresses the complex inter-relationship among environmental, economic and social factors in land use planning. In particular, the new PPS contains improved policies for environmental protection. The policies provide for enhanced protection of the environment by identifying the significance of the natural heritage system and water resources, including natural hazards and water quality, air quality and energy use. As well, the PPS provides policies for protecting public health and safety which promote the reduction of the potential for public cost or risk to residents from natural or human-made hazards.

The new Provincial Policy Statement came into effect on March 1, 2005. This coincides with the effective date of Section 2 of the *Strong Communities (Planning Amendment) Act, 2004*, which requires that planning decisions on applications that are subject to the new PPS "shall be consistent with" the new policies.

The new Provincial Policy Statement provides a higher degree of protection for employment lands against conversions to residential uses. The new policies also provide for intensifications and brownfields development to ensure the maximum use of sewer, water and energy systems, roads and transit.


The new PPS also provides for more transit-friendly land-use patterns using intensification and more compact, higher density development, as a means of bringing more people closer to the transit routes.


# Places to Grow (Growth Plan)

On June 13, 2005, Bill 136, the *Places to Grow Act, 2005* received Royal Assent. The *Act* provides a legal framework necessary for the government to designate any geographic area of the Province as a growth area and develop a growth plan in collaboration with local officials and stakeholders to meet specific needs across the Province.

Places to Grow – Growth Plan for the Greater Golden Horseshoe was approved on June 16, 2006 in accordance with the Places to Grow Act, 2005. The Growth Plan establishes a framework for implementing the Provincial Government's vision for building stronger more prosperous communities by managing projected growth to the year 2031.

The *Places to Grow Act* enables the government to plan for population growth, economic expansion and the protection of the environment, agricultural lands and other valuable resources in a coordinated and strategic way. The legislation is provincial in scope and allows for growth plans in any part of Ontario.





OP2006-43

Context of the 2006 Official Plan



OP2006-43

The Growth Plan designates Downtown Brampton as an Urban Growth Centre. Urban Growth Centres are required to accommodate more growth than other Greater Golden Horseshoe municipalities without such a designation.

Overall, the Growth Plan sets the stage for Peel to absorb a larger portion of the growth projected for the western half of the GTAH. The forecasts used for the Growth Plan allocate about 1.64 million people to the Region of Peel by 2031.

Through the City's Growth Plan conformity exercise, the provisions of the Growth

Plan have been implemented in this Official Plan and reflect the City's commitment to continuing to manage its growth to build a strong and prosperous Brampton. The City will review and update the secondary plans to ensure conformity with the Growth Plan and Official Plan. Until then where there is inconsistency between a provision in the current Official Plan and provision in a Secondary Plan (whether directly in the text or included by reference), the Official Plan shall prevail. When such a conflict is identified, efforts shall be made to revise the plans to correct the

Accessibility for Ontarians with Disabilities Act, 2005

The Accessibility for Ontarians with Disabilities Act, 2005 is intended to improve access and opportunities for persons with disabilities. As a result of the passage of the Act, complementary amendments were made to several statutes including the Planning Act. Planning approval authorities are to have regard to accessibility for persons with disabilities in their land use planning, development decisions and when considering a draft plan of subdivision. The scope of the Accessibility for Ontarians with Disabilities Act 2005 includes the private sector as well as government and the broader public sector.

In accordance with the Act, the City prepares the annual Municipal Accessibility Plan to set out accessibility programs and initiatives for the coming year and measure performance for the previous year. In 2005, City Council adopted the City of Brampton Accessibility Technical Standards to implement universal design in properties owned, operated or leased by the City and to encourage the private sector and others to follow.

### **Objectives**

conflict.

It is the objective of this Official Plan to:

a) Work together with the Province to implement the Provincial Policy Statement and other Provincial legislation as amended from time to time including recent legislation, the *Greenbelt Act, Strong Communities* (Planning Amendment) Act, Places to Grow Act, and the Accessibility for Ontarians with Disabilities Act.

OP2006-43



Context of the 2006 Official Plan







## 2.5.3 The Region of Peel

The Regional Municipality of Peel came into existence on January 1, 1974, under the Province of Ontario's Regional Municipality of Peel Act. The legislation also established the lower tier constituent municipalities of the City of Brampton, the City of Mississauga, and the Town of Caledon. The Region of Peel provides a wide range of services to those living and working in Peel. These include: construction and maintenance of regional roads, waste managements, water and sanitary sewers, regional planning, social assistance, assisted child care, homes for the aged, transit for the disabled, community health, non-profit housing, heritage, an emergency 911 taking service to those living and working in Peel, policing, conservation authorities oversight, hospitals and the Children's Aid Society.

The Regional Municipalities Act and the Planning Act direct Regional Council to prepare and adopt a Region Official Plan for Peel. The Region of Peel Official Plan is the primary long-range strategic land use policy document for the Region of Peel. The Official Plans of Mississauga, Brampton and Caledon must conform to the Regional Official Plan.

# **Objectives**

It is the objective of this Plan to:

a) Comply with the policies and procedures of the Regional Official Plan and continue to work with the Region to ensure the appropriate and timely delivery of infrastructure and services necessary to support Brampton residents and business.

### 2.5.4 Neighbouring Municipalities

The City of Brampton planning area is affected by growth patterns and policies of all of its neighbours: the City of Mississauga, the Town of Caledon, the Town of Halton Hills, the City of Vaughan and the City of Toronto. Only Mississauga and Toronto are fully urbanized communities while the City of Vaughan will be predominantly urbanized within the timeframe of this Plan. Caledon is largely characterized by its rural character, but contains a number of rural services centers like Bolton, Caledon East and Mayfield West. Caledon and the Town of Halton Hills are expected to be allocated some of the population and employment growth attributed to the GTAH but to a much lesser degree than Brampton.

During the term of this Plan, Brampton will continue to expand largely by virtue of its location within the GTAH and the fact that Mississauga will have fully developed its supply of greenfield lands. The planning choices that shape the City of Brampton also have a profound effect on the adjacent municipalities as









Implementation of the AcceleRide Program

boundaries become less obvious given the nature of settlement patterns external to the City of Toronto.

Within the period of this Plan, the expansion of Brampton's transportation network will further strengthen links with Brampton's neighbours. The City's Transportation and Transit Master Plan sets the basis for integrating the City's transportation system with the evolving inter-regional transportation capacity in the City of Mississauga, Region of York and the Greater Toronto Area. Programs such as Brampton's innovative AcceleRide Bus Rapid Transit (BRT) initiative together with increased and expanded GO Transit services will continue to strengthen Brampton's relationship with the rest of the GTAH.

# **Objectives**

It is the objective of this Plan to:

- a) Cooperate with neighbouring municipalities on matters of land-use planning and policy development, infrastructure planning and the long term protection and enhancement of the natural heritage system; and.
- b) Build stronger relationships with adjacent municipalities through the logical extension of transportation services and compatible growth patterns.

# Our Future

#### 3.0 SUSTAINABLE CITY CONCEPT

The principle of sustainable development represents the foundation of this Official Plan as it continues to guide Brampton's growth. Sustainable development promotes a holistic approach to planning to achieve a balance between the social and economic needs of the community, and environmental and cultural conservation. It is critical that the City, its residents and businesses make wise use of non-renewable resources, strive to protect, enhance and restore the natural heritage system and environmental resources such as air, water and land to protect the health of the City and ensure that future generations will be able to continue to enjoy and use them.

To ensure that Brampton will grow in a sustainable manner, the City is committed to plan for compact and transit supportive communities that use resources efficiently and are sensitive to the natural environment. This vision is grounded in the overall planning framework of the Official Plan.



### 3.1 SUSTAINABLE PLANNING FRAMEWORK

The City's sustainable planning framework provides a holistic approach to planning that integrates economic, social, environmental and cultural elements and is built on:

- The City's long standing ecosystem approach to land use planning that recognizes the dynamic interrelationship of all elements of the biophysical community that are necessary to achieve a sustainable, healthy natural heritage system;
- A culture of conservation that is expressed through the coordinated implementation of the City's land use development, natural heritage and environmental management, and recreational and cultural heritage policies;
- The conservation, restoration and enhancement of the integrity of Brampton's air, water and land resources;
- Complete communities that are compact, transit-oriented and pedestrian-friendly with a mix of uses and a variety of housing choices, employment and supporting services and facilities;
- An integrated land use and multi-modal transportation plan that provides a balanced transportation system giving priority to public transit and pedestrians;
- A robust commercial and employment land use strategy that promotes economic stability, vitality, and diversity and caters to the changing needs of the market and the residents of Brampton;



Downtown Brampton Transit Terminal

OP2006-74





OP2006-74

OP2006-43

OP2006-43

OP2006-43

Sustainable City Concept

City of Brampton Official Plan 2006 September 2020 Consolidation

- Fostering vibrant residential neighbourhoods that provide a variety of housing options for people at various stages of their life cycle;
- Priority to preserving and enhancing the City's rich cultural heritage and existing social fabric that is integral to the City's urban design and community revitalisation strategies including the Flower City Strategy;
- A Growth Management Program that ensures growth takes place in a coordinated and fiscally responsible manner; and,

• The preparation and management of strategic documents that guide development and/or operational decisions, such as environmental master plans and sustainable development guidelines, to ensure that the City's land use planning and corporate management programs are sustainable.

Within this planning framework, the principle of sustainability is addressed by and incorporated throughout this Plan. The main sustainability policies are:

### Residential

- Direct at least 26,500 new dwelling units, between 2006 and 2031, to the built up area, with a focus on higher intensity in the Central Area, the Urban Growth Centre, intensification corridors, mobility hubs and major transit station areas.
- Provide for a range of housing opportunities in terms of dwelling types, densities, tenure and cost to meet the diverse needs of people from various social, cultural and economic background including persons with disabilities.
- Conserve land resources by optimizing opportunities for infill, intensification, revitalization and mix of uses.
- Develop healthy, sustainable complete communities that are compact, transit-oriented and pedestrian-friendly with a mix of uses and a variety of housing choices, employment, and supporting services and facilities.
- Promote high physical design standards to create distinctive and attractive communities with a strong sense of place.
  - Respect and enhance the existing built, social, and environmental context to instil a sense of pride and identity and contribute to the stability and vitality of the community.
- Promote sustainable management practices and green building design standards (such as the principles of Leadership in Energy and





Environmental Design (LEED)) which supports a framework for environmentally sustainable development.

### **Economic Development**

- Reinforce and promote the Central Area, including the Urban Growth Centre, as the premier location for business, shopping, living, entertainment, cultural activities and investment in the City of Brampton;
- Establish a robust planning strategy, including maintaining a steady supply of employment lands to meet the needs of the existing and future populations, recognizing emerging global economic trends, supporting the City's economic competitiveness, and providing sustainable employment opportunities for its residents;
- Integrate economic development with the existing and planned infrastructure and transportation facilities to achieve economy of scale and sustainable goods and people movement;
- Promote place making and human scale development that is also environmentally sustainable; and,
- Develop a green economic development strategy that will promote the sustainable green businesses and eco-business zones that encourage and demonstrate environmentally responsible corporate programs and contribute to a healthy community.

## **Transportation**

OP2006-43

- Provide a balanced and integrated multi-modal transportation system that gives priority to transit and pedestrians contributes to the efficient movement of goods and services and connects seamlessly to inter-municipal and inter-regional transportation opportunities;
- Integrate multi-modal transportation closely with land uses to minimize the need for and length of travel to help conserve energy and reduce potential impacts on the environment;
- Promote high standard of aesthetic quality, environmental design and management in the routing, design, and construction of transportation and associated infrastructure including roads, pathways, sidewalks and other infrastructure; and,



Brampton Transit





**Environmental Features** 

OMB Order February 5, 2015 PL120151

OP2006-43

Sustainable City Concept

City of Brampton Official Plan 2006 September 2020 Consolidation • Promote the use of active transportation such as walking and cycling as safe, sustainable and healthy modes of travel.

## Natural Heritage and Environmental Management

- Adhere to the City's established ecosystem approach to land use planning that recognizes the dynamic interrelationship of all elements of a biophysical community to achieve a sustainable, healthy ecosystem;
- Identify, protect, and restore or where possible, enhance natural ecosystem features, functions and linkages;
- Work closely with the Conservation Authorities, the Region of Peel and adjacent municipalities, where required, on planning matters at all levels including watershed and subwatershed plans and strategies to provide a comprehensive, systems approach to natural heritage system planning and environmental management;
- Promote conservation of resources, particularly non-renewable resources, through reduction of unnecessary consumption, recycling and reuse; and the use of sustainable management practices that promote air, water, soil and energy conservation restoration and enhancement;
- Protect and enhance environmental and public health and improve the overall quality of life for residents by protecting and enhancing the natural heritage system through the ecosystem approach to land use planning and identifying climate change adaption and mitigation strategies and measures;
- Protect the community from potential natural and man made hazards and reduce the risk of the loss of human life and property damage;
- Minimize environmental impacts to public health through partnerships with all levels of government and the private sector;
- Promote public and private stewardship and partnerships directed to securing, restoring, linking and enhancing the natural heritage system and the adjacent lands;
- Work closely with adjacent local municipalities, the Regions of Peel, Halton and York, conservation agencies, residents and businesses to foster a culture of conservation to address water and energy conservation, air quality protection and integrated waste management; and,
- Prepare an Environmental Master Plan that will define a sustainable environmental framework within its spheres of responsibility and



identify responsible, achievable, educational and financially feasible, environmental programs and activities for the City.

# **Recreational Open Spaces**

- Provide sufficient open space to meet the needs of residents of all ages and abilities and from different social, economic and cultural backgrounds;
- Provide an integrated recreational open space and natural heritage system for active and passive recreational and leisure pursuits as well as functional uses including walking, cycling and access to public transit; and,
- Identify opportunities to manage, restore, or where possible, enhance recreational open space to support and link elements of the natural heritage system.

### Physical and Social Infrastructure

- Ensure adequate and timely provision of physical and social infrastructure and services to meet the community's needs and to support future growth through the City's Growth Management Program.
- Ensure equitable allocation and integration of institutional and community facilities throughout the City such that all members of the society will have access to these resources.

## Cultural Heritage

- Promote retention, integration and adaptive reuse of heritage resources through proactive designation of significant resources in accordance with the Ontario Heritage Act and the use of all available financial incentives.
- Integrate heritage conservation objectives including the natural heritage system into the planning process at the earliest possible stage.
- Promote public awareness, enjoyment and stewardship of Brampton's heritage, notably the Flower City tradition.





Gage Park – Downtown Brampton

OMB Order PL120151 August 7, 2015



St Andrews Presbyterian -Church Street

Sustainable City Concept





**Built Form Transitions** 

# Urban Design

- Achieve and sustain a physical environment that is attractive, safe, functionally efficient, sensitive to the City's evolving character, environmentally responsible and that instils a sense of civic pride.
- Reinforce Brampton's image as a modern, dynamic, beautiful and liveable City that is built on its rich heritage, including its Flower City roots, and a sustainable, compact and transit-oriented urban form.
- Encourage innovative, diverse and high quality urban design committed to sustainable management practices which supports a framework for environmentally sustainable development.
- Assume a leading role in creating well-functioned and attractive urban spaces.

### Financial Phasing and Implementation

- Integrate sustainability objectives in all policy decisions and programs.
- Ensure the provision of services in a fiscally, socially and environmentally sustainable manner through the use of development phasing mechanisms through such means as the City's Growth Management Program, and comprehensive cost effectiveness analyses that considers all associated costs and benefits of development including social and environmental.
- Promote collaboration among all sectors including government, business, stakeholders and residents in implementing the Official Plan.

### 3.2 SUSTAINABLE CITY STRUCTURE

Brampton is positioned to thrive as a prosperous major urban center in the Greater Toronto Area-Hamilton (GTAH) that is dynamic, liveable, sustainable and beautiful. The decision on where and how the City will grow will have important bearing on sustainability as it determines how land, social, economic, environmental and cultural resources are used. Brampton's City Structure is the fundamental basis for building a compact and transit-supportive city where growth will be concentrated within its Urban Growth Centre, along intensification corridors, around mobility hubs and major transit station areas. Development that maintains the City Structure is the focus of this Plan.

Intensification represents an essential component of the City's growth management strategy to reduce the rate of growth in the Designated Greenfield Area, minimize

OP2006-43 Section 3.2





Our Future

the infrastructure requirements of new development and to make more efficient use of existing services and infrastructure, such as transit, schools and open space. Intensification is generally defined as the development of a property or area at a density higher than that existing. Intensification can be achieved through several means, including the development of vacant property, redevelopment of built sites, brownfield and greyfield sites; residential conversions and infill, all of which result in an increase in built densities and the creation of more compact urban form. The term intensification is used to apply to both residential and non-residential development at increased densities. Intensification of land use also assists in preserving sensitive environmental and other natural areas.

To sustain the principles of the City Structure and ensure that stable residential neighbourhoods are maintained, it is essential that higher densities be directed to key areas which support higher order transit, and are appropriately situated to accommodate more intensity.

The physical structure of the City is characterized by the following elements:

- A **Built Boundary** delineating the limits of existing developed urban areas as of 2006
- A vibrant Central Area which includes the Urban Growth Centre with a strong image and character which functions as the heart of the City and embodies a broad range of high density uses;
- Major Transit Station Areas, which are areas around existing or
  planned high order transit, providing a focus for intensification for
  employment, residential, civic, cultural and recreational uses;
- An intense concentration of employment, living and shopping around Mobility Hubs which are focused around the intersection of two or more regional rapid transit lines
- Intensification Corridors providing opportunities for intensive, transitsupportive land uses along roads that link districts/communities with key destinations;
- Employment Areas which represent the main areas for employment and related economic uses;
- A network of attractive, integrated and sustainable **Communities** that are the basic living units of the City;
- Unique Communities that preserve and enhance historical, cultural, natural, and landscape characteristics that are valued by the Brampton community; and,



Ideal Queen Street Transformation - City of Toronto Example

OP2006-43

Sustainable City Concept



OP2006-43 Section 3.2.1 • An extensive, interconnected **Open Space and Natural Heritage System** which represents the City's green spaces and green links.

Schedule "1" City Concept provides a conceptual depiction of the City Structure and the interrelationships of the various elements. Policies related to certain structural components are included in this section and throughout this Plan.

#### 3.2.1 General Policies

- 3.2.1.1 Development of greatest mass and highest densities must be located within the Urban Growth Centre and Central Area, along intensification corridors and within Mobility Hubs and Major Transit Station Areas. These areas shall:
  - (i) Accommodate a significant portion of population and employment growth;
  - (ii) Provide a diverse and compatible mix of land uses, including residential and employment uses;
  - (iii) Provide high quality public open spaces;
  - (iv) Support transit, walking and cycling for everyday activities;
  - (v) Develop in a compact form that will efficiently use land and resources,
  - (vi) Optimize the use of existing and new infrastructure and services;
  - (vii) Contribute to minimizing potential impacts on air quality and promoting energy efficiency; and,
  - (viii) Achieve an appropriate transition of built form to adjacent areas.
- 3.2.1.2 In addition to the areas set out in policy 3.2.1.1 and as shown on Schedule "1", the City may consider the designation of additional areas of intensification as part of the City's five year Official Plan review and Secondary Planning processes provided such areas continue to maintain the City Structure.
- 3.2.1.3 To mandate the principles of the City Structure and to ensure that stable residential neighbourhoods are maintained, development proposals deemed by Brampton City Council to be incompatible with the City Structure upon thorough examination of City-wide land uses, infrastructure, and environmental, municipal and financial considerations, shall not be approved, notwithstanding any site specific mitigation that may be proposed with respect to localized impacts.



OP2006-43 Section 3.2.2

## 3.2.2 Built Boundary and Designated Greenfield Area

Brampton's Built Boundary distinguishes between the existing built up area and the Designated Greenfield Area (Schedule1). Lands within the built up area are comprised of the majority of Brampton's existing developed area as of 2006 as defined by the Province and will also be the location of a significant portion of Brampton's new growth.

Brampton's Designated Greenfield Area is comprised of lands outside of the Built Boundary. New communities within the Designated Greenfield Area will contribute to the creation of complete communities by providing a diverse mix of land uses and creating an urban form that supports walking, cycling and transit.

#### **Policies**

- 3.2.2.1 By 2015 and for each year to 2025, a minimum of 40% of all new residential development will occur within the built-up area of the Region of Peel. By 2026 and for each year thereafter, the Region of Peel Official Plan plans for a minimum of 50% of all new residential development within the built-up area of the Region of Peel. Brampton shall contribute at least 26,500 residential units between 2006 and 2031 to the built-up area.
- 3.2.2.2 Brampton's Designated Greenfield Area forms part of the Region of Peel's Designated Greenfield Area which is planned to achieve a density of 50 residents and jobs combined per hectare by 2031. Brampton shall contribute to this target by planning to achieve a density of 51 persons and jobs per hectare over its Designated Greenfield Area by 2031, in accordance with the Growth Plan policies for measuring density.

#### 3.2.3 Central Area and Urban Growth Centre

Brampton's Central Area comprises the historic Downtown core and the area adjoining Queen Street Corridor, stretching from McLaughlin Road to Bramalea Road as depicted in Schedule "1" City Concept. Given its scale, concentration and diversity of uses, and the City's continuous proactive planning and investment over the years, Brampton's Central Area is unique amongst the GTA communities. It plays a very important role at both the City and Regional level. Within Brampton, the Central Area is the major location for a number of important civic, institutional, cultural and entertainment facilities as well as major commercial, retail and employment activities. It is also home to a number of established neighbourhoods.

The Province has defined a significant portion of the Central Area as an Urban Growth Centre (UGC) as depicted on Schedule "1A" generally extending from McLaughlin Road to Highway 410 along Queen Street, and along Main Street from Vodden Street to Wellington Street, covering that part of the Central Area planned for the highest densities. The Urban Growth Centre is also shown in the Region of

OP2006-43 Section 3.2.3



Downtown Brampton Rose Theatre

Sustainable City Concept



Peel Official Plan, which attests to the importance of Brampton's Central Area in both the Regional and Provincial urban structure. Urban Growth Centres are regionally significant and able to accommodate new population and employment growth, becoming continuously more vibrant as meeting places and home to cultural, public and institutional uses and major transit infrastructure.

The vision for the Central Area and Urban Growth Centre is to continue reinforcing its role as a focal area for investment in institutional and region-wide public services, as well as commercial, recreation, cultural and entertainment uses. Major office as well as other high density employment uses, including Provincially, Nationally, or Internationally significant uses will be encourage in the Urban Growth Centre. A vibrant mixed use Urban Growth Centre will include planning to achieve a minimum gross density of 200 people and jobs combined per hectare, in a healthy balance that allows residents to live and work in close proximity. Major intensification will be directed away from stable low density neighbourhoods to ensure a compatible mix of land uses within the Central Area and Urban Growth Centre.

The Urban Growth Centre is accessed by all modes of transportation including walking, cycling and automobiles, however, high order transit anchors the network and allows access from within and outside the City, including inter-regional travel. Significant regional rapid transit provided by both GO and the City's higher order transit program connects the Urban Growth Centre to all part of the City and to outside regions. The Metrolinx Regional Transportation Plan (RTP) has designated the area around the Downtown GO station within Brampton's Urban Growth Centre as an Anchor Mobility Hub, a special mobility hub having strategic regional and interregional importance in its ability to anchor the regional transportation system, providing interregional, regional and local transit connections to the City's Urban Growth Centre and other Urban Growth Centres across the GTAH. With this high level of transit service, the priority is for transit-supportive densities, uses and built form designed to foster a pedestrian-friendly environment.

The Central Area is comprised of three distinct precincts with their own unique functions and characters:

- The Downtown Core represents the heart of the City containing rich built
  and cultural heritage and characters that will be preserved and enhanced to
  reinforce its place-making role, as the place with its civic, institutional,
  cultural and entertainment facilities supported by residential, commercial
  and employment functions.
- The Queen Street Corridor between Centre Street and Highway 410 has the potential to transform into a mixed-use, transit-oriented pedestrianfriendly environment.
- The Bramalea City Centre Precinct is considered to be from Highway 410 to Bramalea Road and will evolve into a vibrant and modern mixed-use



urban centre, building on its existing function as a regional retail centre, with inter and intra-regional transit infrastructure already in place.

The City will continue to stimulate and support a strong and vibrant Central Area through the Community Improvement Plan, the Official Plan, updating of the corresponding secondary plans, the Capital Works Program and by taking advantage of funding programs from senior levels of government. One of these implementation tools is the establishment of a Development Permit System in key areas of the Central Area to support the City's objectives.

In addition to policies in other sections of this plan, the following specific policies shall apply to lands within the Central Area:

- 3.2.3.1 Development within Major Transit Station Areas, Primary Intensification Corridors and Secondary Intensification Corridors located within the Central Area are not subject to policies 3.2.4.1, 3.2.6.2 and 3.2.6.5.
- 3.2.3.2 The Urban Growth Centre shall be planned to achieve a minimum density of 200 person and jobs combined per hectare by 2031 or before, measured over the entire gross area of the Urban Growth Centre.
- 3.2.3.3 Development within the Urban Growth Centre shall generally be designed to achieve development at 4 storeys and greater.
- 3.2.3.4 Opportunities to exceed the maximum height and/or density currently permitted within the Secondary Plan or Zoning By-law within the Central Area and Urban Growth Centre shall be considered subject to the provisions of section 5.12.

### 3.2.4 Major Transit Station Areas

Major Transit Station Areas are centres planned to accommodate a concentration of higher density residential and/or commercial, institutional or employment development around an existing or future higher order transit station. They will be planned to accommodate an appropriate mix of uses that support the role of the area as a transit station area, and have a built form that is pedestrian friendly and easily accessible by all modes of travel. These centres have City-wide significance as part of the City's transit network.

Major Transit Station Areas will be planned to accommodate appropriate uses and densities depending on their location. The Major Transit Station Area in Bram West will be developed and reinforced as the City's major office centre outside of the Central Area where the highest densities of office development are planned. Other Major Transit Station Areas include Fletcher's South at the Courthouse, Bram East, Bramalea City Centre and Trinity Commons. At some of these nodes, integrated office development is envisaged with a number of supporting uses including hotels, convention facilities, retail, institutional, recreational, and in appropriate locations, residential. Each node will have its own development

PL121100 December 4, 2015

OP2006-74 Section 3.2.4



Provincial Court House – Hurontario Street

Sustainable City Concept



OP2006-43 Section 3.2.5 and 3.2.5.1

> OMB Decision February 5, 2015 PL120151 Section 3.2.5.1

Sustainable City Concept

City of Brampton Official Plan 2006 September 2020 Consolidation parameters in terms of uses, scale, mix and densities, as prescribed by the respective secondary plan. Strong urban form and superior physical design are required to contribute to place making and to reinforce their landmark role and image.

In addition to policies of this Plan, the following specific policies shall apply to lands within Major Transit Station Areas:

3.2.4.1 Development within Major Transit Station Areas shall generally be designed to achieve a Floor Space Index (FSI) of 1.5 over the entire Major Transit Station Area within buildings 3 to 10 stories in height that result in a maximum density of approximately 100 units per net residential hectare.

## 3.2.5 Mobility Hubs

Mobility Hubs are places of connectivity where different modes of movements, from walking and cycling to higher order transit intersect seamlessly. A Mobility Hub is made up on an area where a transit station is surrounded by an attractive, intensive concentration of employment, living, shopping and public spaces.

### 3.2.5.1 Gateway Hubs

Certain Major Transit Station Areas have been identified as Gateway Mobility Hubs in the Metrolinx Regional Transportation Plan (RTP) due to the existing or planned level of regional rapid transit service. Like Major Transit Station Areas, they are planned to accommodate a concentration of higher density residential and/or commercial, institutional and employment development and share all other characteristics except that they have regional significance due to their connection to centres outside the region, and are therefore planned to accommodate more growth than Major Transit Station areas.

Gateway Hubs designated in the RTP include Steeles/Hurontario and Bramalea GO. The Mt. Pleasant Village Block Plan (part of Fletchers Meadow) provides similar opportunities for intense mixed-use transit-oriented development supporting both the GO rail service and the City's higher order transit program. As such, it is designated in this plan as a Gateway Hub sharing the same characteristics and planning vision as gateway hubs already designated in the Regional Transportation Plan. It is anticipated that the RTP will include Mt. Pleasant as a Gateway Hub at a future date.

In addition to policies in other sections of this plan, the following specific policies shall apply to land within Mobility Hubs:

**Policies** 

3.2.5.1.1 Lands defined as within a Gateway Hub, which are those lands which are within walking distance to the station, should generally be planned to accommodate 100 to 150 people and jobs combined per hectare.





- 3.2.5.1.2 Development within Gateway Hubs shall generally be designed to achieve a floor space index of 3.0 over the entire Gateway Mobility Hub Area within buildings 3-25 storeys in height. More detailed massing and density guidelines will be established in the comprehensive master plan set out in policy 3.2.5.1.5.
- 3.2.5.1.3 Development within a Gateway Hub that has undergone a comprehensive high order transit/land use planning study may exceed the general height and massing guidelines of the Gateway Hub in accordance with the detailed provisions of the comprehensive study.
- 3.2.5.1.4 Opportunities to exceed the maximum height and/or density within the Secondary Plan or Zoning By-law within a Gateway Hub shall be considered subject to the provisions of section 5.12
- 3.2.5.1.5 The City shall prepare a comprehensive master plan for Gateway Mobility Hubs, together with a review of relevant secondary plans, to guide land use, the distribution of intensity, and urban form. Prior to completion of the comprehensive master plan, individual development applications may proceed provided that they are in keeping with the intent of this Plan and do not compromise the outcome of the master planning process.

3.2.5.2 **Anchor Hub** 

Significant regional rapid transit provided by both GO and the City's higher order transit program connects the Urban Growth Centre to all parts of the City and to outside regions. The Metrolinx Regional Transportation Plan (RTP) has designated the area around the Downtown GO station within Brampton's Urban Growth Centre as an Anchor Mobility Hub, a special mobility hub having strategic regional and interregional importance in its ability to anchor the regional transportation system, providing interregional, regional and local transit connections to the City's Urban Growth Centre and other Urban Growth Centres across the GTHA. With this high level of transit service, the priority is for transit-supportive densities, uses and built form designed to foster a pedestrian –friendly environment.

In addition to policies in other sections of this plan, the following specific policies shall apply to lands within the Anchor Hub:

### **Policies**

- 3.2.5.2.1 Lands in the immediate vicinity of the Anchor Hub should generally be planned to accommodate the highest combined people and jobs per hectare within the Urban Growth Centre.
- 3.2.5.2.2 Development within the Anchor Hub shall generally be designed to achieve a floor space index of 4.0 over the entire Anchor Hub Area within buildings 4 - 25 storeys in height.

OMB Decision February 5, 2015 PL120151 Section 3.2.5.1

OP2006-43 Section 3.2.5.2



OP2006-43 Section 3.2.6

OMB Decision February 5, 2015 PL120151

Site specific appeal to OMB by 805062 Ontario Ltd. (2550 Steeles Avenue) and 857529 Ontario Ltd. (3 Walker Drive)



Queen Street Corridor

# Sustainable City Concept

City of Brampton Official Plan 2006 September 2020 Consolidation 3.2.5.2.3 Opportunities to exceed the maximum height and/or density within the Secondary Plan or Zoning By-law within the Anchor Hub shall be considered subject to the provisions of section 5.12.

### 3.2.6 Intensification Corridors

Intensification Corridors are one of the City's key intensification areas, planned to accommodate significant growth through higher residential and employment densities supporting higher order transit service. Located mainly along major arterial roads, intensification corridors provide linkages across the City connecting mobility hubs, major transit station areas and the Central Area, including the Urban Growth Centre.

Intensification corridors will accommodate a mix of residential, office, institutional, employment and commercial development which support the transit focus of these areas. The nature of and detailed uses permitted within each intensification corridor will vary depending upon the underlying land use designation. The detailed permitted land uses are further defined within the land use designations in this plan. To accomplish the intended vision for the City's intensification corridors, higher order uses which enhance the use of transit, and encourage walkability shall be promoted. Uses such as highway commercial, auto repair, warehousing/distribution and those uses involving open storage are discouraged. Superior urban design is also required to achieve the intended vision for the City's corridors, including the gateways or "windows" of the City, especially at major entry points. Contextual planning and design will be a priority where infill/intensification and mixed-uses are involved. Particular attention should also be given to streetscape improvement to create a pedestrian-friendly environment.

In addition to policies in other sections of this plan, the following specific policies shall apply to lands within Intensification Corridors:

### Policies

- 3.2.6.1 Primary Intensification Corridors are those which are primarily identified as higher order transit corridors linking major destinations within and beyond the City. These include Queen Street; Main Street/Hurontario Street (shown in the Region of Peel Official Plan as forming part of the Regional Intensification Corridor); Steeles Avenue; Bovaird Drive; Missisauga Road; Bramalea Road and, Airport Road. Primary Intensification Corridors shall be planned to accommodate intense mixeduse development at higher densities supported by the City's highest level of transit service.
- 3.2.6.2 Development within Primary Intensification Corridors shall generally be designed to achieve a floor space index of 1.5 over the entire Intensification Corridor, within buildings 2-10 storeys in height. More





detailed massing and density guidelines will be established in the comprehensive master plan set out in Policy 3.2.6.6.

- 3.2.6.3 Development within a Primary Intensification Corridor that has undergone a comprehensive high order transit/land use planning study, including Hurontario Street and Queen Street, may exceed the general height and massing guidelines of the Intensification Corridor and/or Mobility Hub in accordance with the detailed provisions of the comprehensive study.
- 3.2.6.4 Opportunities to exceed the maximum height and/or density within the Secondary Plan or Zoning By-law within primary intensification corridors shall be considered subject to the provisions of section 5.12.
- 3.2.6.5 Secondary Intensification Corridors are supported by transit service along Primary Transit Corridors. These intensification corridors are generally planned to accommodate intense mixed-use development designed to achieve a floor space index of 1.0 over the entire Intensification Corridor, within buildings 2-8 storeys in height. More detailed massing and density guidelines will be established in the comprehensive master plan set out in Policy 3.2.6.6.
- 3.2.6.6 The City shall prepare a comprehensive master plan, together with a review of the City's secondary plans, to guide land use, the distribution of intensity and, urban form. Prior to the completion of the comprehensive master plan, individual development applications may proceed provided that they are in keeping with the intent of this Plan and do not compromise the outcome of the master planning process.
- 3.2.6.7 Additional intensification corridors may be added in the future as appropriate and determined by Secondary Plans and/or detailed studies.

# 3.2.7 Employment Areas

The City's major employment districts are strategically located in relation to the major transportation infrastructure and facilities including the Lester B. Pearson International Airport, CP & CN intermodal terminals, rail, transit, major roads and Provincial freeways i.e., Highways 410, 407, and 427. These elements set the stage for a range of employment and business opportunities to meet existing and forecasted demand. The City is already home to a number of manufacturers and is planning to target new sectors including life science, advanced manufacturing and design (automotive, aerospace, consumer products), food and beverage, retail trade (administration and logistics), information and technology, and financial services. Future development in the employment sector is envisaged to be more compact and integrated with public transit to provide an alternative mode for work related trips. The City also recognizes the need for a green economic development strategy that will encourage the development of green businesses and eco-business park initiatives such as the Pearson Eco-business Zone that will demonstrate environmental leadership and contribute to a healthy, sustainable community.

OMB Decision February 5, 2015 PL120151

Site specific OMB appeal by 805062 Ontario Ltd. (2550 Steeles Avenue) and 857529 Ontario Ltd. (3 Walker Drive)

OP2006-74 Section 3.2.7

Site specific OMB appeal by 805062 Ontario Ltd. (2550 Steeles Avenue) and 857529 Ontario Ltd (3 Walker Drive)

# Sustainable City Concept



OP2006-43 Section 3.2.8



Vales of Castlemore

# Sustainable City Concept

City of Brampton Official Plan 2006 September 2020 Consolidation Schedule 1 shows conceptually the general location of employment areas in Brampton. These include primarily the Industrial and Office designations as shown on Schedule "A" as well as lands within the Business Corridor and Central Area designations that are designated in secondary plans for clusters of business and economic activities including, but not limited to, manufacturing warehousing, offices and associated retail and ancillary uses.

Conversion of land in employment areas for non-employment uses will not be permitted unless it is assessed as part of a municipal comprehensive review in accordance with the conversion policies in Section 4.4 of this Plan.

#### 3.2.8 Communities

Communities are the basic living units of the City that the residents can most relate to and take ownership of. Communities are made up of both existing development and new communities and must be planned using an ecosystem approach and the principles of sustainability. Existing communities will prosper from opportunities for infill/intensification, notably those in the Central Area and Urban Growth Centre.

The City's new communities will develop in the Designated Greenfield Areas which is a finite land area given that Brampton's urban boundary extends to the municipal limits. Planning for new communities will be based on an ecosystem approach that integrates social, cultural, environmental and, economic considerations, ensures comprehensive natural heritage system planning and the principles of sustainability.

New communities and new development within existing communities shall be planned to be Complete Communities. Complete Communities meet people's needs for daily living throughout an entire lifetime by providing convenient access to an appropriate mix of jobs, local services, a full range of housing, and community infrastructure including affordable housing, schools, recreation and open space for residents. Convenient access to public transportation and option for safe, non-motorized travel is also provided

Priority will be given to compact development which creates a pedestrian-friendly environment where uses that meet the basic daily needs of the residents will be located within walking distance or easy reach of transit facilities. Safety and security are important considerations in neighbourhood design as are accessibility and interesting built form. The existing natural heritage system, and built and social fabrics will be preserved and enhanced to reinforce the sense of identity and to contribute to the stability and continuity of the community.

Block Planning in conjunction with the City's Growth Management Program will continue to play an important role in the sustainable development of Designated Greenfield Areas by establishing priority and specific growth and density targets; implementing the policies of secondary plans and coordinating the delivery of infrastructure.





3.2.8.1 The City shall consider appropriate forms of infilling to maximize the benefits of municipal services already in place. Specific locations suitable for infilling will be detailed within Secondary Plans.

OP2006-43 Section 3.2.8

OP2006-110

Section 3.2.8.2

#### 3.2.8.2 Second Units

a) Second units shall be permitted within single detached dwellings, semidetached dwellings and townhouses that are on full municipal services provided they are in accordance with the Zoning By-Law and subject to the following criteria:

A maximum of one second unit is permitted per dwelling, and which is accessory to the main dwelling;

- ii) A second unit must be in compliance with the Ontario Building Code and/or Fire Code and Property Standards By-Law and other applicable approval requirements;
- iii) Alterations to the exterior building design of the principal dwelling must be consistent with its existing design, style and materials;
- iv) A second unit shall not be permitted in a residential dwelling situated within a floodplain;
- v) A second unit shall have no negative impact on stormwater management and site drainage; and,
- vi) Adequate on-site parking is provided in accordance with the requirements of the Zoning By-law.
- b) The Chief Building Official may consider an application for the registration of a second unit in a detached, semi-detached or townhouse dwelling on private sanitary servicing where the sewage system has been upgraded to meet the regulations of the Ontario Building Code, and shall be subject to the criteria established in Section 3.2.8.2a) of this Plan.
- c) Zoning By-Law regulations shall be established and all second units shall be in accordance with the Zoning By-Law. Zoning regulations for second units may include, but are not limited to:
  - i) Dwelling types;
  - ii) Parking and yard requirements;
  - iii) Maximum floor areas;
  - iv) Landscaped open space or amenity area requirements.
- d) Where an application for a second unit fails to conform to any of the requirements of the implementing zoning by law, a zoning by-law amendment shall be required.

Sustainable City Concept





OP2006-43 Section 3.2.8

- 3.2.8.3 Residential development in areas outside of the Central Area, including the Urban Growth Centre, Mobility Hubs; Major Transit Station Areas or intensification corridors shall generally be limited to 50 units per net hectare. Furthermore, residential and non-residential development outside of these areas shall generally be limited to 4 stories in height.
- 3.2.8.4 It is acknowledged that some Secondary Plans in force prior to the approval of Official Plan Amendment 2006-043 allow densities or heights in excess of the provisions set out in policy 3.2.8.3. Until such time as all Secondary Plans are reviewed for conformity with the Growth Plan, existing provisions in Secondary Plan which permit greater densities or heights than those set out in policy 3.2.8.3 continue to apply.
- 3.2.8.5 Where the City has deemed that the City Structure would not be compromised, as required by Section 3.2.4, development outside of the Central Area, including the Urban Growth Centres; Mobility Hubs; Major Transit Station Areas or intensification corridors which is seeking to exceed the limits established in Section 3.2.8.3 and 3.2.8.4 may only be considered subject to the submission of an amendment to this Plan. This amendment is required to demonstrate the following:
  - (i) The development is consistent with the general intent and vision of the applicable Secondary Plan;
  - (ii) The development contributes to the City's desired housing mix;
  - (iii) There is a need for the development to meet the population and employment forecasts set out in Section 2 of this Plan;
  - (iv) The development forms part of an existing or planned Complete Community with convenient access to uses which serve the day to-day needs of residents such as commercial, recreational and institutional uses;
  - (v) There is sufficient existing or planned infrastructure to accommodate the development;
  - (vi) The development has vehicular access to an Arterial, Minor Arterial, or Collector Road;
  - (vii) The development is in close proximity to existing or planned higher order transit and maintains or improves pedestrian, bicycle and vehicular access;
  - (viii) The form of development is compatible and integrates with adjacent land use and planned land use, including lot size, configuration, frontages, height, massing, architecture, streetscapes, heritage features, setbacks, privacy, shadowing, the pedestrian environment and parking;
  - (ix) The development meets the required limits of development as established by the City and Conservation Authority and that appropriate buffers and sustainable management measures are applied, if necessary, in order to ensure the identification, protections, restoration and enhancement of the natural heritage system;





- (x) The development site affords opportunities for enjoyment of natural open space by the site's adjacency to significant environmental or topographic features (e.g. river valleys, rehabilitated gravel pits, woodlots) subject to the policies of the Natural Heritage and Environmental Management section of this Plan and the City's Development Design Guidelines;
- (xi) The development maintains transition in built form through appropriate height, massing, character, architectural design, siting, setbacks, parking and open and amenity space;
- (xii) Where possible, the development incorporates sustainable technologies and concepts of low impact development, including measures to mitigate the impacts of the development. This should include the submission of a storm water management plan acceptable to the City and Conservation Authority, which identifies the required storm drainage system and potential impacts on downstream watercourses.
- 3.2.8.6 The extent to which a development satisfies the criteria set out in Policy 3.2.8.5 will determine the appropriate density and massing that may be considered. However, recognizing that the Urban Growth Centre, Central Area, Intensification Corridors, Mobility Hubs, and Major Transit Station Areas are the focus areas for higher densities and massing, development outside of these areas should not generally be permitted in excess of 200 units per net hectare or a floor space index of 2.0.

### 3.2.9 North West Brampton Urban Development Area

The North West Brampton Urban Development Area is bounded by Mayfield Road to the north; the Credit River to the south; Winston Churchill Boulevard to the west and sections of McLaughlin, Creditview and Mississauga Roads to the east. With an area of about 2,430 hectares (6,000 acres), it represents the City's main source of greenfield land needed to meet the anticipated growth in Brampton up to 2031.

North West Brampton Urban Development Area is planned to be a compact, complete and connected community that is centered around a multi-modal transit node (Mount Pleasant GO Station). Opportunities for mixed-use development including a range of housing types, densities and tenures as well as employment lands will be planned. As a transit oriented community, North West Brampton will be generally planned at higher densities in accordance with the density targets of the Gateway Mobility Hub policies in order to maximize the use of transit. Phasing will be employed such that the release of land for development will be commensurate with the City's Growth Management Program. Land use designations and related development and environmental policies will be determined through a comprehensive planning process including secondary plans and block plans which will be supported by a Landscape Scale Analysis, Subwatershed Studies and Environmental Implementation Reports (EIRS) in balance with other land use, urban design, transportation, financial and economic development considerations. A Transportation Master Plan is being undertaken in

OP2006-43

Sustainable City Concept



OMB Decision February 5, 2015 PL120151



Village of Churchville

OP2006-171 Section 3.2.10.1

## Sustainable City Concept

City of Brampton Official Plan 2006 September 2020 Consolidation accordance with the Environmental Assessment Act to to determine the most appropriate alignments for new arterial and collector roads as well as the proposed North-South Higher Order Transportation Corridor.

Within North West Brampton is a portion of the Protected Countryside of the Greenbelt Plan area which is immediately south of the Town of Caledon. Through the comprehensive subwatershed studies, planning for North West Brampton will identify, maintain and restore, or where possible, enhance and link its natural heritage system to the natural areas, features and functions of the Etobicoke Creek watershed in the Town of Caledon and the greater bioregion via the Greenbelt Natural System and the Credit River valley corridor, including the Niagara Escarpment and Lake Ontario.

### 3.2.10 Unique Communities

In Brampton, there are a number of communities that are of unique characteristics including the Toronto Gore, Huttonville, Churchville and Downtown Brampton. These areas possess unique cultural, historic, natural, and landscape qualities which are valued by the communities. Their conservation forms an important part of the City structure and contributes to the sense of place and identity.

Downtown Brampton, notably the area along Main Street, is home to and has the largest concentration of the City's heritage buildings and features. It is the subject of a proposed study to investigate the feasibility of establishing it as a Heritage Conservation District under the Ontario Heritage Act. Churchville is already a designated Heritage Conservation District under the Ontario Heritage Act and its development/redevelopment needs to conform with the Churchville Heritage Conservation District Plan. Huttonville and the Toronto Gore are designated for Village Residential and Estate Residential respectively as shown on Schedule "A" to preserve their unique and historical characters. The Estate Residential designation provides a low density, low intensity form of residential development characterized by large, individual lots which do not require full urban services. It offers a rural lifestyle within an urban setting and adds to the City's diverse housing choice as well as sense of identity.

### 3.2.10.1 Residential Character Area

Within Brampton's Unique Communities, there are some areas that exhibit recognizable character traits on a localized scale that may be distinguishable from the broader elements of character within a Unique Community. In such cases, the Official Plan may identify an area as a Residential Character Area. A Residential Character Area can be defined by one or more recognizable elements of character in both the public and private realms. In such cases, the Official Plan shall include policies that define the elements of character specific to each identified Residential Character Area, as well as the intent of identifying that area as such.

3.2.10.1.1 The Marysfield Neighbourhood Residential Character Area is considered a distinctive residential community due to its history





and character. The Marysfield Neighbourhood has unique characteristics within the broader Toronto Gore Estate Residential Area, including a rosary street pattern with a rural road cross-section and a smaller lot configuration than typical estate residential lots, as well as greenery and open space in front yards and between dwellings, that all contribute to the rural-like setting of the community. New development and redevelopment within the Marysfield Neighbourhood shall respect and reinforce the existing public and private realm characteristics of the neighbourhood, including the conservation of the rosary street pattern and rural road cross-section; the scale, height, massing, setbacks, building orientation and building separation distances of dwellings; and, the landscape open space characteristics of lots.

3.2.10.1.2 The City shall conduct a future study to examine the feasibility of identifying the Marysfield Neighbourhood as a Cultural Heritage Landscape.

### 3.2.11 Open Space System

Visioned as a city of parks and gardens and as a legacy of the Flower City heritage, Brampton has an extensive open space system which includes a unique natural heritage landscape interconnected with public and private recreational features, green infrastructure and cemeteries. In addition to their function as green space, the open space system represents the green links of the City that permeates and knits the various structural components of the community together. With integrated planning and superior design, the comprehensive network supports opportunities for transit, walking and cycling.

The City will examine opportunities to provide open space and pathways in combination with green infrastructure; protecting, restoring and linking parkland to natural and cultural heritage features; and providing passive and active recreational uses. The City may identify urban open spaces that involve features such as rooftop gardens and communal courtyards.

The open space system also represents the structural element which defines the limit for development by prescribing areas to be protected for natural heritage conservation and recreation. Indeed, natural heritage features are fundamental elements of the open space system and their protection, enhancement, linkage and restoration is critical to ensure sustainability and a high quality of life in the City. The City will work with neighbouring municipalities, conservation agencies, as well as the scientific and academic communities, to identify, manage and monitor Brampton's natural heritage system. The information that may be generated from local, regional, and watershed studies can be used to guide the City's environmental protection, management and stewardship programs to achieve a sustainable and functioning diverse ecosystem that can provide the ecological goods and services for a healthy community.

The Greenbelt Plan in North West Brampton provides added protection for the natural heritage system, notably the features, functions and linkages of the Credit



Professor's Lake Gateway Feature Lookout

OP2006-43

Sustainable City Concept



OP2006-43





Flower City Parade

## Sustainable City Concept

City of Brampton Official Plan 2006 September 2020 Consolidation River valley corridor. According to the Greenbelt Plan, this 200-hectare (500-acre) area adjacent to the Credit River Valley is designated Protected Countryside and River Valley Connection which is intended to provide connections from lands included in the Niagara Escarpment Plan and Oak Ridges Moraine Conservation Plan to the surrounding major lake system. Brampton also recognizes that the Etobicoke Creek and three tributaries of the West Humber River are also identified as River Valley connections in the Greenbelt Plan, thereby strengthening the City's connections to the regional ecosystems. The City will examine opportunities to identify a Special Policy framework that builds upon the intent of the Greenbelt Plan, to promote, restoration, enhancement, buffering and stewardship measures for the River Valley Connections.

The City of Brampton supports greenlands securement strategies which identify the need to protect natural heritage features and areas for the long-term public benefit. The City will work in partnership with the Region of Peel, Conservation Authorities and landowners to ensure that these lands are acquired and/or secured in public ownership, to the extent possible.

### 3.3 FLOWER CITY STRATEGY

A major component of the City's sustainable planning framework and structure is the Flower City Strategy. Building upon the City's history as Canada's Flowertown, Brampton's Flower City Strategy is intended to enhance the City's image and portray the City as a place where families can literally stop and smell the roses, and companies can put down roots of their own. The objectives of the Flower City Strategy are:

- To recapture Brampton's flower heritage by cultivating opportunities to strengthen the City's identity;
- To broaden Brampton's appeal as a creative place to live, establish and grow as a business and tourist destination; and
- To connect Brampton's residents to each other and their heritagethere is an opportunity to improve the Brampton's character and identity by linking its future with its past.

The Strategy works towards increasing the visual recognition of civic initiatives by coordinating and linking together all aspects of the City in a focused manner that will enhance and promote its image. The plan is for the City of Brampton to lead the way-creating a shared, community based vision of a floral city and reflecting the vision through partnerships, events and activities, beautification initiatives and supportive policies in various plans and strategies.

A key initiative supporting the Flower City Strategy is the City Street Corridor Master Plan. The Master Plan is intended to provide a blueprint for one of the City's major urban design components which focuses on the streetscapes of the





major road network to create a strong, distinct and recognizable image with specific emphasis on creating strong links with the Flower City Strategy. Based on their functional and symbolic importance, a hierarchical system of street corridors is defined under the Master Plan and streetscape design and treatment is prescribed accordingly to reflect their place in the hierarchy. In Brampton, the most important major corridors or the Main Street Primary Corridors are Hurontario/Main Street and Queen Street East and West which will receive the highest level of design attention, followed by Primary Corridors which include Bovaird Drive, Steeles Avenue, Mississauga Road and Dixie Road. As well, at key locations along these corridors which are of high visibility, large volume of traffic or at key entry or orientation points, Gateways are to be established and provided with design treatment to reinforce their function and identity.

Implementation of the Master Plan including funding will be prioritized in accordance with the hierarchical system described and as illustrated on Schedule "2". The City is also proposing to partner with the Region of Peel in implementing proposals involving Regional roads such as sections of Queen Street.

## 3.4 SUSTAINABLE COMMUNITY DEVELOPMENT GUIDELINES

The Sustainable Community Development Guidelines (SCDG) is a document that provides direction to development proponents and acts as a basis for the City to review development applications with regard to environmental sustainability. The SCDGs encourage and guide development at a level of planning and design that focuses on the community as a whole.

The SCDGs assist the City to inform and evaluate plans, documents and technical reports provided in support of development applications, such as Community Design Guidelines and Urban Design Briefs that describe the sustainable aspects of a proposed development.

### 3.4.1 Sustainability Score and Sustainability Summary

The Sustainability Score and Sustainability Summary are intended to implement the qualitative Sustainability Community Development Guidelines with specific quantitative metrics.

The Sustainability Assessment Tool offers the applicant and the City a means to evaluate the sustainability performance of development applications. In addition, it helps the City to:

- Inform, track, and rank the sustainability performance of a development proposal;
- Identify opportunities to improve the sustainability performance of a development proposal;
- Acknowledge developments that achieve a high sustainability score; and,
- Qualify an acceptable minimum sustainability performance.



OP2006-176 Section 3.4

Sustainable City Concept



See Section 4.11.4.9 of this Plan for more detailed information about the Sustainability Score threshold.

Sustainable City Concept

### 4.1 CENTRAL AREA

Brampton's Central Area, including Downtown Brampton, represents the cultural, economic and entertainment heart of the City. Within the context of the GTA, few communities besides Brampton have the advantage of an attractive downtown. Walking, transit and cycling to and in the Central Area will be given priority, particularly during peak traffic periods. The designation of a significant portion of the Central Area as an Urban Growth Centre, as depicted in Schedule "1A" and in the Region of Peel Official Plan further attests to the importance of Brampton's Central Area in both the Regional and Provincial urban structure.

The Central Area is highlighted as a significant corridor in the Official Plan with a wide range of land uses and day/night year-round activities. This objective is supported by protecting the residential neighbourhoods in and near the Central Area and by increasing the number of dwelling units to provide people the opportunity to live and work in the same area.

The Central Area represents an important corridor located along Queen Street where significant public investment has occurred to revitalize the area. With an improved pedestrian environment and upgraded transit, the Central Area is expected to realize significant residential, commercial and tourism activities during the life of this Plan.

The Central Area's unique cultural heritage resources will be protected through heritage conservation and enhanced through unique development which respects and complements existing heritage buildings.

Recognizing that the existing character of much of the Central Area east of Kennedy Road is dominated by space extensive retailing, highway commercial and automotive related uses, appropriate transition policies are required at the Secondary Plan level to achieve a transition towards the intended vision of the Central Area. New buildings and spaces will reflect a human scale of development and will be guided by design criteria. This is intended to result in a significantly enhanced pedestrian environment.

The City will also examine opportunities to build upon the Central Area's open space and pathways system, including developing urban public spaces such as squares, plazas, courtyards, and rooftop gardens. Open spaces and pathway systems, provided in combination with stormwater management practices, shall contribute to the protection, restoration and linkage of natural and cultural heritage features, and recreational uses.

The Central Area is the focus for the implementation of the City's bus rapid transit (BRT) routes, which forms part of the City's Transportation and Transit Master Plan. The BRT addresses the short term need to link Brampton Transit to the evolving inter-regional transit system in Mississauga, York Region and the Greater Toronto Area served by GO Transit. With its emphasis on enhanced services on the east-west Queen Street corridor and the north-south Hurontario – Main Street



OP2006-43 relocated Central Area from Commercial to new Section 4.1

OP2006-74

OP2006-74

Central Area



route, the BRT proposes increased service frequency throughout these corridors, enhanced east-west connections to the TTC, and north-south connections with GO Transit services in the Highway 407 and 403 Corridors, Central Mississauga and the Port Credit GO Station. This enhanced transit service provides another incentive for people to live and work in the Central Area.

Downtown Brampton is regarded as the western anchor of the Central Area and is designated as a Special Policy Area under the provisions of the Provincial Policy Statement. In order to facilitate redevelopment of land within the Special Policy Area, the City, Toronto and Region Conservation Authority and the Province will work together to achieve an appropriate policy framework for redevelopment to occur within its boundary.

## **Objectives**

- (a) Continue to promote the Central Area and Urban Growth Centre as a major preferred location for investment in institutional and region-wide public services; and,
- (b) Continue to promote the Central Area and Urban Growth Centre as a prime location for business, shopping, living, dining, entertainment, tourism and cultural activities in the City of Brampton.

### **Policies**

- 4.1.1 The Urban Growth Centre as shown on Schedule "1A" will be planned to achieve a minimum gross density target of 200 residents and jobs combined per hectare by 2031.
- 4.1.2 The Central Area, including the Urban Growth Centre, as designated on Schedules "1" and "A", serves as the major location for free-standing or mixed-use development including:
  - (i) A full range of office, retail and service activities;
  - (ii) A variety of residential uses;
  - (iii) Entertainment and cultural uses such as movie theatres, museums,
  - (iv) art galleries, live theatre and tourism, yet recognising commercial trends for such uses in other parts of the City;
  - (v) Governmental, institutional and community facilities and uses including Places of Worship subject to Section 4.9.8 of this Plan;
  - (vi) A high density employment centre that will attract provincially, nationally or internationally significant employment uses; and,
  - (vii) Major transit infrastructure.

OP2006-74

## Central Area





- 4.1.3 The City shall encourage Major Offices, hotels, convention centres and institutional uses to locate within the Central Area.
- 4.1.4 When considering an office development proposal within the Central Area, the City shall ensure that there is sufficient transportation capacity in the local road network to support the proposed development in accordance with the Transportation policies of this Plan.
- 4.1.5 The City shall encourage office development within the Central Area to be designed to facilitate pedestrian networks and develop at a scale that maximizes the use of existing and planned transit facilities in accordance with the Transportation policies of this Plan and to the extent specified in the appropriate Secondary Plan and consistent with the prescribed functional role of the particular area.
- 4.1.6 Notwithstanding the importance of the Central Area as the focus for community activity, the following additional limited permissions for movie theatres in Regional Retail and Local Retail designations shall be allowed to be consistent with commercial trends:
  - a) Regional Retail designations movie theatres shall be permitted on two of the City's Regional Retail designated sites and the two conceptually identified Regional Retail areas in North East Brampton and West Brampton as follows:
    - Highway 410/ Bovaird Drive movie theatres shall be permitted subject to a maximum of 16 screens and 3,860 seats; and,
    - Highway 10/ Steeles Avenue movie theatres shall be permitted subject to a maximum of 10 screens and 3,050 seats.
    - North East Brampton movie theatres and the phasing of construction of movie theatres shall be determined based on studies undertaken as part of the preparation of secondary plans for the emerging areas of northeast Brampton.
    - West Brampton movie theatres and the phasing of construction of movie theatres shall be determined based on studies undertaken as part of the preparation of secondary plans for the emerging areas of west Brampton.
  - b) Neighbourhood and District Retail designations movie theatres shall be permitted in Neighbourhood and District Retail designations subject to a maximum of 3 screens and 780 seats.





McLoughlin Park – Downtown Brampton (Queen Street & James Street)

- 4.1.7 Council may from time to time, as it deems appropriate, establish Community Improvement Programs, planning policies, development standards or financial assistance programs to stimulate or support development within portions of the Central Area in recognition of:
  - The unique role of the Central Area as the business and entertainment centre of Brampton and as an area that benefits all residents and businesses in Brampton;
  - The appropriateness of supporting some of the cost of establishing and maintaining a vital Central Area;
  - The relative higher costs of development within the Central Area due to factors such as lot size constraints and site rehabilitation requirements;
  - Existing facilities such as parks, recreation and cultural facilities, public parking facilities and public transit which constitute significant resources capable of supporting additional development; and,
  - The City's high standards for public safety in terms of hazard management and emergency preparedness.
- 4.1.8 Council may from time to time, as it deems appropriate, establish planning programs for the Central Area, on either a permanent or temporary basis and for the whole or specified portions or categories of the Central Area, including the following:
  - Allowing higher residential densities through appropriate approval processes than otherwise permitted in other areas of the City to provide a sufficient population base which will increase the vitality of the Central Area on a 24 hour basis and stimulate new retail and service commercial development;
    - Parking exemptions for either commercial or residential development where occupancy characteristics of municipal parking facilities permit;
    - Provision of special services or facilities; and,
    - Capital or infrastructure improvements necessary to promote new development or sustain existing development including provisions to address emergency preparedness and risk management.







• Establishing Development Permit System Areas where appropriate, to serve as an incentive for development and redevelopment in the area.

4.1.9 The City, in consultation with the Region of Peel, shall undertake a detailed integrated Master Plan Study of the underground infrastructure within the Central Area and Queen Street corridor, including a comprehensive inventory of all underground facilities, to confirm the location and extent of existing infrastructure.

PL121100 December 4, 2015



## Our Future

### 4.2 RESIDENTIAL

Brampton is experiencing continued high growth in population. People continue to be attracted to the City because of its location, economic, social, cultural, natural heritage and other positive attributes. The City is the "Location of Choice" for residents. The housing needs of existing and future residents will be satisfied by providing a variety of housing in terms of dwelling types, densities, tenure, cost and live-work opportunities.

Choice and affordability represent the hallmark of a balanced housing policy. Within the housing continuum promoted in the City of Brampton is a broad range of choice, presenting residents with specialized and assisted housing, individual home ownership from affordable housing to upscale executive housing types.

Variety in housing types is essential for meeting the needs of a diverse population and ensuing growth in economic activities. The more housing opportunities available for current and future residents, the easier it will be to maintain a sound live-work ratio.

Housing in Brampton is to be developed on municipal serviced lands in a sustainable manner where residents have a strong sense of belonging and take pride in their communities. Brampton's residential policy will focus on the following:

- (i) Promoting vibrant, sustainable and accessible residential communities which accommodate a variety of housing forms, tenure, a mix of uses, attractive streetscapes, walkable/pedestrian environment, and accessible open space to create an overall high quality public realm.
- (ii) Enhancing the historical pattern of development in maintaining those unique communities designated for Estate Residential and Village Residential housing. These low density, low intensity forms of housing are characterized by large, individual lots which do not require full urban services. While promoting the retention of these historical patterns of development, the City recognizes the limited supply of these housing forms in the long term.
- (iii) Ensuring economic efficiency in providing housing on serviced or serviceable lands within a ten (10) year time frame to meet projected requirements of the regional market area in accordance with the Provincial Policy Statement, and following a growth management program which ensures that all the required services and infrastructure are available as residential areas develop.
- (iv) Safeguarding the environmental integrity of particular development areas by ensuring that the design and development of residential areas protect, enhance and restore the features, functions and linkages of the natural heritage system including rivers, streams, valleys, wetlands and woodlands. The natural heritage system is integral to the health of the City, its



Infill Housing - McMurchy Ave N.



OP2006-43



Intensification Downtown Brampton Transit Terminal

OP2006-43



Infill Upscale Executive Housing (GTA)

## Residential

City of Brampton Official Plan 2006 September 2020 Consolidation neighbourhoods and its residents, and should be protected, as identified in these policies, subwatershed studies and block plans.

- (v) Promoting and facilitating intensification throughout the built-up area and in particular within the Urban Growth Centre and Central Area, intensification corridors, Mobility Hubs, and Major Transit Station Areas;
- (vi) Promoting well planned, well designed and well built residential areas that will enhance the sense of place for residents as well as visitors.
- (vii) Encouraging the development of an appropriate proportion of affordable housing as well as special needs and supportive housing, and ensuring adequate housing distribution and integration in the community.

The residential policies in this section are in accordance with the City's Strategic Plan Pillar Two "Managing Growth" and Pillar Three "Protecting Our Environment, Enhancing Our Community".

### **Objectives**

It is the objective of the Residential Policies to:

- a) Establish policies that provide opportunities for the development of a broad mix of housing in terms of dwelling types, densities, tenure and cost to meet the needs of Brampton's diverse community including persons with disabilities;
- b) Encourage the development of built forms that enhance the characteristics of the neighbourhood, protect and enhance the natural heritage, promote public safety, encourage intensification and create attractive streetscapes;
- c) Accommodate residential growth by promoting and facilitating intensification throughout the built-up area and ensuring compact, complete greenfield neighbourhoods;
- d) Promote the development of upscale executive housing to enhance the aesthetic character of the City and to provide the upper end range of housing in Brampton that will assist in attracting businesses and employment to the City;
- e) Improve Brampton's residential assessment base by promoting a balanced mix of housing;
- f) Reduce the cost of providing municipal services in residential areas by promoting efficient land use and layout design;
- g) Promote sustainable management practices and green building design standards (such as the principles of Leadership in Energy and Environmental Design (LEED)) which supports a framework for environmentally sustainable development; and,
- h) Encourage the use of the City of Brampton Accessibility Technical Standards to promote universal design in residential development.





### 4.2.1 General Policies

4.2.1.1 The Residential designations shown on Schedule "A" permit predominantly residential land uses including a full range of dwelling types ranging from single detached houses to high-rise apartments. Complementary uses, other than Places of Worship, shall be permitted subject to specific Secondary Plan policies or designations, and may include uses permitted in the Commercial and Institutional and Public Uses designations of this plan, such as schools, libraries, parks, community and recreation centres, health centres, day care centres, local retail centre, neighbourhood retail, convenience retail, or highway and service commercial uses. Quasi-institutional uses including social service agencies, union halls, as well as fire halls, police stations and utility installations may also be permitted in the Residential designations of this Plan.

Places of Worship shall be permitted on lands designated Residential on Schedule A, with the exception of those lands designated "Estate Residential" on Schedule A1 of this Plan. Places of Worship may be permitted on lands designated "Upscale Executive Housing Special Policy Areas" subject to site-specific amendments to the Zoning Bylaw and applicable Secondary Plan Area, in accordance with Section 4.2.2.4 of this Plan.

Places of Worship shall generally be located on arterial and collector roads, and not on local residential roads.

A Place of Worship shall be located on a site of sufficient size to accommodate the required performance standards such as parking, landscaping, pedestrian connections and setbacks that will result in land use compatibility with the host area.

Mineral extraction operations shall be permitted as an interim use on lands designated "Residential" on Schedule "A" which are located in the Credit Valley Secondary Plan around the general vicinity of Highway 7, Creditview Road and Mississauga Road, and have been subject to a resource planning assessment undertaken by MHBC Planning/ESG International for the City in July 2002.

4.2.1.2 The policies of this Plan shall prescribe a range of housing accommodation in terms of dwelling type, through appropriate housing mix and density policies. Such housing mix and density policies in Secondary Plans shall reference the Residential Density Categories set out in the tables below and also set out in the "Residential Areas and Density Categories" definitions contained in Section 5 of this Plan.

OP2006-044

## Residential





Medium Density Housing

The following Residential Density Categories are referenced by the housing mix and density policies in the newer secondary plans or portions thereof as identified on Schedule "G" as being subject to the New Housing Mix and Density Categories:

### New Housing Mix and Density Categories

DENSITY CATEGORY	MAXIMUM DENSITY	PERMITTED HOUSING TYPES		
Low Density	<ul><li>30 units/ net hectare</li><li>12 units/ net acre</li></ul>	Single detached homes		
Medium     Density	• 50 units/ net hectare • 20 units/ net acre	<ul><li>Single detached homes</li><li>Semi-detached homes</li><li>Townhouses</li></ul>		
High Density	<ul><li>200 units/ net hectare</li><li>80 units/ net acre</li></ul>	<ul><li>Townhouses</li><li>Duplexes</li><li>Maisonettes</li><li>Apartments</li></ul>		

The density categories above shall not be construed as limiting the City's housing mix and density flexibility or its ability to narrow or expand such categories or the associated densities or to use them in various combinations within a particular Secondary Plan.

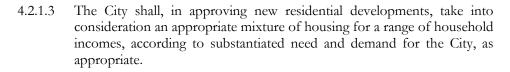


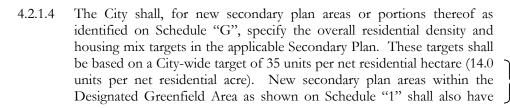


The following Residential Density Categories are used for the interpretation of the housing mix and density policies in the older secondary plans or portions thereof not identified on Schedule "G" of this Plan as being subject to the New Housing Mix and Density Categories:

## Old Housing Mix and Density Categories

DENSITY CATEGORY		DENSITY RANGE		TYPICAL (BUT NOT RESTRICTIVE) HOUSING TYPES	
	Single Detached Density or Single Family Density		0-25 units/ net hectare 0-10 units/ net acre	-	Single detached homes
•	Semi-Detached Density		26-35 units/ net hectare 11-14 units/ net acre	•	Semi-detached homes Link townhouses Small-lot single detached homes
•	Low Density		0-35 units/ net hectare 0-14 units/ net acre		Single detached homes Semi-detached homes Link townhouses Small-lot single detached homes
•	Townhouse or Medium Density		36-50 units/ net hectare 15-20 units/ net acre	•	Block townhouses Street townhouses
	Cluster Housing Density or Medium-High Density		51-75 units/ net hectare 21-30 units/ net acre		Maisonettes Stacked townhouses Garden court/ walk-up apartments Cluster housing types
•	Apartment or High Density		76-198 units/ net hectare 31-80 units/ net acre	•	Elevator apartments







Hartnell Square Executive Townhouses

OP2006-43

Residential



OP2006-43

regard for the targets set out in Section 3.2.1.2. Minor variation to the housing density and mix targets in the applicable secondary plan, which do not alter the intent of this Plan, shall be considered without an Official Plan Amendment.

- 4.2.1.5 City shall, in the process of reviewing or formulating Secondary Plans, undertake studies related to the improvement and intensification of older residential areas, as deemed appropriate. Such studies shall consider and evaluate measures to improve the condition of housing and neighbourhood amenities including:
  - (i) Programs for the rehabilitation of properties consistent with the character and role of the particular area within the City;
  - (ii) Acquisition and clearance of land for community services;
  - (iii) The protection, restoration, enhancement and linkage of the natural heritage system and reconnection of existing open space;
  - (iv) Improvement of municipal services including streets, sidewalk, public utilities, sewer and watermains, stormwater management, street lighting, parking and landscaping that shall consider sustainable design and practices that improve operation, reduce demand and extend service, and as outlined in sustainable development and/or design guidelines;
  - (v) Acquisition and clearance of blighted properties and properties which seriously conflict with the residential character of the neighbourhood;
  - (vi) Enhancing access to public transit and pedestrian environment;
  - (vii) Promoting high quality urban design and harmonious integration of the new and existing development functionally and visually;
  - (viii) Provisions to ensure public safety from natural and made hazards;
  - (ix) Provision of public spaces; and,
  - (x) Accessibility for persons with disabilities.
- 4.2.1.6 Brampton shall contribute to the achievement of the Region's intensification targets as set out in Section 3.2.2.1 by planning to accommodate at least 26,500 residential units between 2006 and 2031 within the built-up area.
- 4.2.1.7 The City shall establish guidelines for the implementation of housing mix policies and density provisions in the Secondary Plans. Such implementation guidelines shall specify:
  - (i) Appropriate interpretation of the housing mix policies and density provisions;
  - (ii) Details respecting the application of the housing mix and density policies to draft plans of subdivision;

## Residential



- General criteria for considering flexibility to the housing (iii)mix policies and density provisions; and,
- (iv) Related information requirements as part of the draft plan of subdivision application submissions.

OP2006-43

4.2.1.8

Residential development and the residential component of a mixed use building may exceed 200 units per net hectare within the Urban Growth Centre, Central Area, Mobility Hubs, and Intensification Corridors provided the City Structure objectives set out in Section 3.0 are met.

- 4.2.1.9 The City shall encourage, where deemed appropriate, on-site amenities and facilities in multiple residential development commensurate with the anticipated resident composition of the subject development.
- The City shall permit rooming, boarding and lodging houses in 4.2.1.10 residential designations, subject to zoning, licensing, and safety regulations and the ability to integrate such housing forms with the host neighbourhoods in an acceptable and appropriate manner, where OP2006-43 such housing forms are permitted in the applicable Secondary Plan.

4.2.1.11 The City shall consider participating in government programs to rehabilitate older residential neighbourhoods.

- 4.2.1.12 The City shall encourage the maintenance of a minimum rental vacancy rate of two percent (2%). To this end, the City shall encourage the rehabilitation and provision of rental housing in appropriate forms and locations by practical and realistic means.
- 4.2.1.13 Subject to the provisions of the Zoning By-law, any other applicable by-laws or regulations, the City may permit varying forms of home occupations in single detached dwellings or accessory buildings in appropriate residential or agricultural areas. Such use is primarily permitted to promote opportunities for live-work. As such, only the occupant of a dwelling or members of the occupant's family may carry on the home occupation in the unit. To ensure compatibility with and to avoid any potential nuisance that may be caused to the neighbourhood, obnoxious or offensive trade, business or manufacture shall not be permitted as home occupation including motor vehicle repair and servicing, and massage parlour.



Bramalea - Rental Apartments

Residential



- 4.2.1.14 In accordance with the Development Design Guidelines, the City recognizes that the key elements of design for residential areas are:
  - (i) Variety of housing types and architectural styles;
  - (ii) Siting and building setbacks;
  - (iii) Garage placement and driveway design including attached garages, lot widths related to attached garages, rear yard garage locations and driveways;
  - (iv) Street façade development and allowable projections, including the street address, entrance architecture, grade relationship, windows, projecting elements and roof forms;
  - (v) Upgraded elevations at focal locations including corner lots, housing abutting open space & pedestrian links, housing at "T" intersections, and housing at parkettes;
  - (vi) Incorporation of multiple unit dwellings and apartments; and,
  - (vii) Landscaping and fencing on private property.

These elements will be further refined through the preparation of Block Plans, and area specific Design Guidelines, draft plans of subdivision, rezoning applications and Design Briefs as appropriate.

- 4.2.1.15 The City shall consider the following natural heritage planning principles in the design of residential development:
  - (i) Maintenance of the landforms and physical features of the site in their natural state to the greatest extent practicable, ensuring that the natural rather than man-made character of the site predominates;
  - (ii) Protection, enhancement and restoration of any stream, pond, marsh, valleyland and woodland habitat for both fish and wildlife;
  - (iii) Maintenance, enhancement and restoration of the features and functions of watercourses and drainage features consistent with natural geomorphic, hydrologic and fish habitat processes;
  - (iv) Protection of the quantity and quality of groundwater and surface waters and their quality from contamination by domestic effluent and by activities associated with the residential development;
  - (v) Protection, maintenance and restoration of remaining trees and woodlots;



- (vi) The need for careful siting of dwellings and additional landscaping pursuant to the provisions of zoning by-laws and development agreements;
- (vii) That watercourse and valley corridors and an adequate buffer and/or setback shall be conveyed to the City or the Conservation Authority. These lands shall be conserved in perpetuity from development, to protect their ecological features, functions and linkages including natural hazard management (eg. flood control, slope stability, erosion); and ecosystem biodiversity (corridor integrity, fish and wildlife habitat, etc.) to maximize the ecological and aesthetic quality of the natural features.
- 4.2.1.16 Notwithstanding the Residential designation on Schedule "A", residential uses shall not be permitted on the land located at the southwest corner of Airport Road and Bovaird Drive without an amendment to this Plan.
- 4.2.1.17 Residential uses planned for this site shall be in the form of high density housing, with a minimum density of 51 units/net hectare, the details of which shall be defined through the implementing Zoning By-law.

In addition, a Tertiary Plan shall be prepared prior to the development of the subject lands. The Tertiary Plan shall demonstrate how the subject property can be developed comprehensively with the adjacent properties, and shall identify existing and future structuring elements, including the internal road network and driveway arrangements, site access, and easements for mutual access.

4.2.1.18 The City shall encourage the use of the Brampton Accessibility Technical Standards and promotes universal design principles that will enhance accessibility in residential areas.

## 4.2.1.19 Special Land Use Policy Area 21

(Lands located at west side of Kennedy Road South between Steeles Avenue East and Highway 407 – Part Lot 14, Con. 1 E.H.S.)

- 4.2.1.19.1 The 1.34 hectare (3.31 acre) property known as Part of Lot 14, Concession 1, E.H.S., as shown on Schedule A to this by-law, is designated Residential and shall be developed for townhouse and single detached dwellings subject to the following:
  - (i) A maximum density of 53.75 units per hectare (21.75 units per acre);

OP2006-126 Section 4.2.1.17

OMB Decision September 26, 2019 PL171426

Section 4.2.1.19

## Residential



- (ii) The development shall be of a high quality urban design;
- (iii) Appropriate mitigation measures shall be implemented to address safety issues arising from the proximity of the residential development to the adjacent golf course lands;
- (iv) Dual frontage lots shall be prohibited except for lots where the front of a dwelling is oriented to Kennedy Road South;
- (v) Vehicular access to individual lots shall only be permitted from an internal private road; and,
- (vi) Balconies are prohibited along a building wall facing Kennedy Road South.

### 4.2.1.20 Older, Mature Neighbourhoods

Development of new detached dwellings, detached replacement dwellings or building additions to existing dwellings be compatible with the general size, type and style of dwellings in the neighbourhood which are integral to the established character of mature neighbourhoods. Massing, scale and height of the dwellings or building additions should be consistent with the host neighbourhood.

Detached dwellings or building additions shall be designed to minimize loss of privacy and sunlight on neighbouring properties.

Detached dwellings should not dominate the lots. The separation of dwellings shall be generally consistent with existing separation of dwellings in the neighbourhood. Landscaping and fencing is encouraged to maintain established aesthetics and privacy.

4.2.1.20.1 The built-form of development, including scale, height, massing and architecture, is to be compatible with the built-form of the host neighbourhood.

- 4.2.1.20.2 Dwellings or building additions should be generally consistent with the setbacks, orientation and building separation distances within the host neighbourhood.
- 4.2.1.20.3 Impacts of drainage, access, privacy and shadowing on adjacent dwellings shall be minimized.
- 4.2.1.20.4 Where designated or listed heritage buildings are present in a mature neighbourhood, the integration of heritage building elements in the design of dwellings and building additions should be made to the greatest extent possible.

OP2006-107

## Residential



### 4.2.2 **Upscale Executive Housing**

Brampton's Six Pillars Strategic Plan promotes the development of executive housing to complement the development of prestige office buildings and businesses that will be attracted to the City. The supply of upscale executive housing is intended to make Brampton more attractive as the location of choice for business executives to encourage them to work and live in Brampton.

Upscale Executive Housing is a low density form of housing characterized by high value, high quality houses on large lots located in areas with enhanced street designs, open space and related community amenities. Upscale Executive Housing is planned to be located in various parts of the City in areas with attractive natural and man-made features.

### **Policies**

- The Upscale Executive Housing Special Policy Areas designated on 4.2.2.1 Schedule "A1" are areas considered to include appropriate characteristics to accommodate successful upscale executive housing areas in accordance with the related detailed principles and standards specified in this section.
- 4.2.2.2 The following detailed principles and standards shall, as much as practicable, be incorporated into the secondary plan level and tertiary plan level designs of upscale executive housing areas:
  - (i) These communities will be planned abutting or close to natural heritage and man-made features such as valleys, woodlots, golf courses and areas of rolling or unique topography. The communities shall be designed to contribute to the features, functions and linkages of the open space system, and both the design and the open space system shall combine to define the special character of the community;
  - (ii)These communities will be near logical transportation systems that are well connected to the Greater Toronto Area;
  - (iii)The minimum lot frontage for single detached homes in these communities is 15 metres (50 feet) and minimum residential floor areas may be established, where appropriate;
  - (iv) The maximum net density (defined as residential lots only and excludes roads, parks, schools, etc. but includes the land occupied by certain upscale streetscape features and/or noncredited open space vistas, provided that it is in accordance



Upscale Executive Housing -Springbrook (Queen St & Mississauga Road)



Upscale Executive Housing Vales of Castlemore (Airport Rd & Countryside Dr)

## Residential



- with an urban design study) is 14.5 units/net hectare (6 units/net acre);
- (v) A sufficient area will be planned for upscale executive communities to accommodate a minimum of 250 upscale executive lots except in the Snelgrove Secondary Plan Area (referred to as Area 3 in Schedule "A1" and Section 4.1.2.6 of this Plan);
- (vi) A variety of lot sizes up to and beyond 26-metre (85-foot) lot widths with many sufficient-sized lots to accommodate three-car garages shall be provided in these communities;
- (vii) Distinct and high quality housing forms with lots greater than 21 metres (70 feet) frontage be established as anchors to each upscale executive community;
- (viii) Despite the above prescribed minimum lot frontage and maximum density requirements, a buffer of appropriately sized lots shall be planned within upscale executive community areas to provide a desirable interface with any abutting lower density portions of the community such as existing estate residential developments, and it is recognized that the average net density may have to be reduced to accomplish this while achieving the desired upscale executive housing characteristics;
- (ix) A transition area around the upscale executive community (with similar urban design and architectural standards as the upscale executive community) with a minimum lot frontage for single detached homes of 12 metres (40 feet) and an approximate net density of 19.5 units/net hectare (8 units/net acre), together with minimum residential floor areas if considered appropriate, will be provided as required to achieve a desirable land use interface between the upscale executive area and higher density portions of the community;
- (x) An appropriate opportunity for wide-shallow single detached homes with similar rear yard setback as conventional depth lots and a minimum lot frontage of 16.5 metres (55 feet) may be provided within the transition area around the upscale executive community and at key locations within the core area of such a community;
- (xi) An appropriate opportunity for high-end executive townhouses with a minimum lot frontage of 9 metres (30 feet) may be provided in the transition area or at key locations within the upscale executive community;



- (xii) A strong community identity and neighbourhood character will be established through design and placement of commercial buildings and main entry features;
- (xiii) A high quality urban design, architectural treatment and streetscape will be incorporated into the fabric of the community, expressed by means of enhanced architectural character of individual dwellings and structures and by features such as landscaped medians and boulevards, entrance features, historic buildings and settlements, shopping amenities, civic squares, open space, natural features, public walkways and other public realms, to ensure an enhanced overall community appearance, an upscale image, and a strong sense of place; and,
- (xiv) A strong, identifiable and appropriate edge treatment to the community will be provided through urban design and architectural treatments along the connecting road network.
- 4.2.2.3 Each of these Upscale Executive Housing Special Policy Areas shall be studied in detail on an individual basis and with reference to the principles and standards specified in this section to determine how best to define and designate the necessary components and infrastructure of a workable upscale executive housing plan for the area and how to effectively integrate the upscale executive housing enclaves into the current structure and designations of the respective secondary plans.
- 4.2.2.4 The essential components and infrastructure of each upscale executive housing plan shall be implemented by means of comprehensive amendments to the respective existing secondary plan or by means of appropriate policies and designations incorporated into the initial secondary plan in areas that are not presently covered by a secondary plan.
- 4.2.2.5 The City encourages that these detailed Upscale Executive Housing Special Policy Area studies within the existing secondary plans be undertaken on a timely basis so that the necessary further amendments to those secondary plans can be presented and finalized in a timeframe that will not unduly delay overall development.
- 4.2.2.6 The City shall endeavour to ensure that the eight Upscale Executive Housing Special Policy Areas designated on Schedule "A1" collectively yield a minimum of 5,100 upscale executive housing units having nominal lot sizes exceeding 464.5 square metres (5000 sq. ft.). The allocation of this total upscale executive housing requirement to the eight areas is as follows:



Springdale Entry Feature

## Residential





Upscale Executive Housing Vales of Castlemore (Airport Rd & Countryside Dr.)



**Executive Townhouses** 



Springbrook Surface Run-off Treatment

## Residential

ALLOCATION OF UPSCALE EXECUTIVE HOUSING UNIT REQUIREMENTS BY UPSCALE EXECUTIVE HOUSING SPECIAL POLICY AREAS					
Upscale Executive Housing Special	Housing Unit				
Policy Areas (per Schedule "A1")	Requirement				
Area 1 (Bram West Secondary Plan)	<u>1,000 Units</u>				
Area 2 (Credit Valley Secondary Plan)	1,000 Units				
Area 3 (Snelgrove Secondary Plan)	200 Units				
Area 4 (Vales of Castlemore North Secondary Plan)	500 Units				
Area 4A (Vales of Humber Secondary Plan)	1,000 Units				
Area 5 (Vales of Castlemore Secondary Plan)	500 Units				
Area 6 (Bram East Secondary Plan)	300 Units				
Area 7 (Highway 427 Industrial Secondary Plan)	600 Units				

- 4.2.2.7 The eight Upscale Executive Housing Special Policy Areas are of a sufficient size to readily accommodate the allocated number of upscale executive housing units, and in some cases, these areas are significantly larger than the allocated unit count would require. In the latter circumstance, the City recognizes and expects that the size and configuration of the final Secondary Plan level Upscale Executive Housing area may be reduced through the detailed study process and that these studies will determine how much and which portion of each area is appropriate for executive housing, and conversely, which areas should be excluded from the final executive housing area, provided that the achievable upscale executive housing yield for the particular area continues to match or exceed the specified allocation requirement.
- 4.2.2.8 The City shall assist the detailed upscale executive housing study process by developing a workbook of alternative detailed development performance standards and design features for upscale executive housing communities which will provide further guidance and thereby streamline the review and approval process. This initiative should address such matters as:
  - Net density calculations;
  - Open space views and vistas;
  - Community squares and special parkettes;
  - Pedestrian walkways and connections;
  - Visually attractive streetscapes and high quality landscape treatments:
  - Identifiable and appropriate edge treatments and entry features to the community;





- Road treatments (e.g. landscaped islands, turning circles, roadside drainage ditches, curb-less roads and lane-checkers);
- Sidewalk treatments;
- Special pavement surfaces (e.g. interlocking stones) and parking lanes:
- The potential use of rear lanes and related maintenance and servicing issues;
- Special porch treatments and associated zoning standards; and,
- Special garage treatments (e.g. special standard for three-car garages) and associated zoning standards.

4.2.2.9 Notwithstanding the density and lot sizes policies of Section 4.2.2 of the Upscale Executive Housing, and in acknowledgement that the housing unit requirement of 200 units for Special Policy Area 3 (Snelgrove – Heart Lake Secondary Plan) has been satisfied, the lands designated Special Policy Area 3A on Schedule A1 may be developed for a wider range of housing types that incorporate the executive housing elements and design policy objectives of the Upscale Executive Housing designation.

### 4.2.3 Estate Residential

Estate Residential Housing is a low density, low intensity form of residential development characterized by large, individual lots which do not require full urban services. The Estate Residential housing forms reflect historical development activities and approvals and offer a rural lifestyle within an urban setting.

In spite of their appeal, there are constraints to the future development of Estate Residential housing in Brampton. As such, the City does not encourage further expansion of these estate residential development areas beyond their current locations. However, the continued but limited development of the balance of the areas designated for Estate Residential either by a plan of subdivision or consent is essential to promoting diversity and choice in housing forms in Brampton.

## Policies

- 4.2.3.1 The Estate Residential designations shown on Schedule "A" shall include single detached dwellings and accessory buildings, group homes, public utility installations and public open space.
- 4.2.3.2 For those lands on the west side of Mississauga Road north of Huttonville designated as Estate Residential on Schedule "A", development shall be accommodated by communal servicing as opposed to private septic systems.
- 4.2.3.3 The minimum lot size in the City's designated Estate Residential areas shall be:

OP2006-179 Section 4.2.2.9

PL200070 & PL200071 Appealed to the LPAT (Tiere Eftalea Sharma) (not in effect)



Toronto Gore Rural Estate



Huttonville Estates

Residential
City of Brampton Official Plan 2006
September 2020 Consolidation



OP2006-171 Section 4.2.3.3(c)



Toronto Gore Rural Estate

## Residential

City of Brampton Official Plan 2006 September 2020 Consolidation

- a) 0.4 hectares (1 acre) for the Huttonville Estate area located west of Mississauga Road;
- b) 0.8 hectares (2 acres) for the large Toronto Gore Estate area east of Goreway Drive;
- c) 0.4 hectares (1.0 acre) for the Marysfield Neighbourhood located east of The Gore Road and south of Mayfield Road;
- d) 0.8 hectares (2 acres) for the Tortoise Court Estate areas located west of Goreway Drive and south of Countryside Drive; and,
- e) 1.2 hectares (3 acre) for the Manswood Estates area located west of the Gore Road and south of Queen Street.

These minimum lot sizes contribute strongly to the character of each of the areas. Estate lots greater than the minimum lot size for each of those Estate Residential areas shall be discouraged, unless a marginally larger size is required due to health regulations or due to topography or geometric constraints. This policy will provide continued protection of the existing rural estate housing community from consent and severance applications while at the same time ensure a long term supply of estate building lots.

- 4.2.3.4 The City shall also consider the following in its assessment of an Estate Residential plan of subdivision:
  - (i) It is preferable that access to individual lots be from internal roads and not from existing or unopened concession roads, Regional Roads or Provincial Highways;
  - (ii) Convenient access to an existing concession or Regional Road, or a Provincial Highway from an estate residential subdivision shall be required to ensure ready accessibility for all vehicular traffic;
  - (iii) Lots shall have sufficient land to meet the requirements of the City's Building Department with regard to the proper installation and functioning of private or communal services;
  - (iv) Subdivision of land for residential development in areas designated Estate Residential be subject to the provision of piped municipal water by the Region of Peel;
  - (v) Impact studies, as required by the City, are to be provided by the development proponent in accordance with the policies of this Plan; and,





- (vi) Accessory buildings shall be small in scale, designed and constructed in a fashion sympathetic to the primary intended use and regulated by the comprehensive zoning by-law.
- 4.2.3.5 Consent applications in respect of land located within designated Estate Residential areas, as shown on Schedule "A", shall be considered and may only be granted:
  - (i) In accordance with the policies of this Plan;
  - (ii) When it is clear that the consent will not adversely impact the ultimate development pattern of the entire holding;
  - (iii) If the general policies, conditions and criteria in the consent policies of the Implementation Section of this Plan are complied with; and,
  - (iv) The lot size and access provisions of the preceding Estate Residential policies are satisfied.
- 4.2.3.5.1 Notwithstanding Section 4.2.3.5, consent applications within the Marysfield Neighbourhood Residential Character Area shall be considered and may only be granted:
  - (i) If adherence to minimum lot size and lot frontage requirements is met, as set out in the Zoning By-law; and,
  - (ii) Where adherence to the "Residential Character Area" policies of Section 3.2.10.1, where applicable, can be achieved.

## 4.2.4 Village Residential

Village Residential designation applies to lands in the villages and hamlets which were part of the original settlement areas of Brampton, specifically Huttonville and Churchville. Although these lands are now part of the urban system, it is desirable to maintain the unique or historical character of the Village Residential to preserve and reflect the history of the City. The City proposes through its Development Design Guidelines to ensure appropriate integration of the Village Residential areas with newer development.

### **Policies**

4.2.4.1 The City may, in addition to residential uses within village and hamlet settlements, permit convenience commercial, community services,



Huttonville Estates

OP2006-171 Section 4.2.3.6



Huttonville Village

## Residential



OP 2006-007 OMB Decision Nov 25 2009 crafts, and home workshops/offices which comply with detailed criteria set out in applicable Secondary Plans.

4.2.4.1 a)

(Part of East Half Lot 13, Concession 4, W.H.S., formerly in the Township of Toronto, now in the City of Brampton, Regional Municipality of Peel).

In addition to the permitted uses allowed within the "Village Residential" Designation, the property located at 7522 Creditview Road in the Village of Churchville may be used for a small scale landscaping business and an ancillary office within the two storey single family dwelling, subject to the following policies to be implemented in a zoning by-law:

### **Policies**

- (i) Parking for a limited number of oversized vehicles used in the landscaping business;
- (ii) Screened parking and storage of landscaping equipment and landscaping materials used in the landscaping business all within a defined area of the subject property; and
- (iii) No public sale of landscaping material shall be permitted on the subject property.
- 4.2.4.2 In formulating Secondary Plans for urbanizing areas abutting or incorporating an identified Village Residential designation, the City, in conjunction with the public, area landowners and others as appropriate, shall consider the need for ways and means to integrate the character of the settlements into an urban environment.
- 4.2.4.3 Development applications, including consents, within the Village of Churchville shall be subject to the policies of the Churchville Heritage Conservation District Plan.
- 4.2.4.4 Consent applications in respect of land located within the Village Residential designation (Churchville and Huttonville) or one of the identified hamlets shall be considered and may only be granted:
  - (i) In accordance with the policies of this Plan;
  - (ii) When it is clear that the consent will not adversely impact the ultimate development pattern of the entire holding and a plan of subdivision is not necessary;
  - (iii) If the general policies, conditions and criteria in the consent policies of the Implementation section of this Plan are complied with; and,



Village of Churchville

## Residential



- (iv) The creation and use of the proposed lot is genuine infilling between existing developed lots.
- 4.2.4.5 Infilling within the context of this policy shall mean situations where one or more lots are proposed between two existing buildings located on the same side of a public highway and separated by a maximum distance of 61 metres (200 feet).
- 4.2.4.6 Development applications within village and hamlet settlements identified as being within the Regulation Map areas shall be subject to the review and approval of the relevant Conservation Authority and the policies of Secondary Plans. Where no Secondary Plan is in place, the application shall be reviewed in consideration of the applicable policies of the Natural Heritage and Environmental Management section of this Plan.

### 4.2.5 Affordable Housing

The Provincial Policy Statement requires that a suitable proportion of new housing within the City of Brampton be affordable housing. An appropriate amount of housing is to be provided to cater to the needs of present and future residents who are in the low to moderate income brackets. The City will ensure that the location of affordable housing are well integrated and fit with the general design of the community.

### **Policies**

- 4.2.5.1 The City may require an applicant to provide an appropriate amount of affordable housing. Specific details of the methods to provide affordable housing may be the subject of development, site plan or subdivision agreements, as appropriate.
- 4.2.5.2 The City shall encourage a balanced distribution of affordable housing, including non-profit or assisted housing, within the City. To this end, the City may prioritize applications for affordable housing in areas where little or no such housing exists or otherwise attempt to influence the location of affordable housing in such areas through appropriate means.
- 4.2.5.3 The City may adopt, from time to time and as may be required by the Province of Ontario, a housing strategy setting out, in addition to other matters, various housing targets for the City.
- 4.2.5.4 Applications for the construction of condominium projects or for the conversion of rental tenure buildings to condominium tenure shall be evaluated in the context of any relevant policies and standards of the City and in the context of any applicable Provincial legislation.



Infill Housing Church Street



Bramalea – Zero-lot Line Development



Example of Quadroplex Ural Circle

## Residential



OP2006-40



Holland Christian Homes

## 4.2.5.5 The City shall give consideration to alternative development standards to facilitate housing affordability objectives in accordance with the principles of sustainability.

### 4.2.6 Special Housing Needs

Brampton's diverse population including persons with disabilities have various special housing needs. These special housing needs are not typically met by the general housing market but are often satisfied by the public, private and non-profit agencies and organizations. Special Housing includes Social Housing, Auxiliary Group Homes, Supportive Housing Facilities and Retirement Housing. For policies on Long Term Care Home, see Section 4.9.4.

Brampton supports and promotes the provision of specialized housing for a diverse community in co-operation with public and non-profit agencies, with the planning requirements to ensure that specialized housing are strategically located and integrated in the community to provide access to all public amenities including, transportation, parks and open spaces. Consideration should also be given to the City's emergency management capability to respond to evacuation in case of emergency. In this context, both the location and the concentration of special housing in a particular location are important considerations due to the relatively large group of occupants with special needs including elderly, and persons with disabilities. The advice of the City's Emergency Measures Office should be sought as appropriate in reviewing and planning for these types of residential development.

### **Policies**

### **Social Housing**

- 4.2.6.1 The City shall continue to support and approve social housing projects within new development areas and older residential neighbourhoods, where appropriate.
- 4.2.6.2 The City shall support Peel Living in its efforts to provide accommodation for families, individuals, senior citizens and persons with disabilities according to recognized need.
- 4.2.6.3 The City shall, in considering sites for assisted or seniors housing, have particular regard for the following locational guidelines:
  - (i) Accessibility to public transit, convenience shopping, parks and recreation facilities;
  - (ii) Convenient access to public day care facilities and other community service, social and health facilities/services; and,
  - (iii) Locating away from hazardous lands or hazardous sites.









- 4.2.6.4 The City shall review plans for publicly financed multiple residential developments in light of the demonstrated need and demand for accommodation for persons with disabilities, and shall encourage design modifications to ensure accessibility to some units in accordance with the City of Brampton Accessibility Technical Standards.
- 4.2.6.5 The City may establish a policy with respect to the distribution of assisted housing within the City and may attempt to influence funding allocations of senior levels of government accordingly.

### **Group Homes**

- 4.2.6.6 The City supports the principle of integrating Group Homes into existing and new residential communities as approved by the City and the appropriate government regulatory agency, subject to zoning and registration requirements.
- 4.2.6.7 The City shall permit group homes in dwellings within areas designated as Estate Residential, Village Residential, Residential, Major Institutional, Business Corridor, Regional Retail, and Office on Schedule "A" to this Plan subject to the following criteria:
  - (i) Group homes shall occupy part or the whole of the dwelling unit;
  - (ii) Group homes shall conform in size, height and general appearance with other dwellings in the host neighbourhood;
  - (iii) To prevent a concentration of group homes in any one area, standards, including a minimum distance separation, shall be adopted by the City of Brampton; and,
  - (iv) All group homes shall comply with the relevant zoning and registration requirements.

### **Auxiliary Group Homes**

- 4.2.6.8 The City shall permit auxiliary group homes in single detached dwellings, semi-detached dwelling units and multiple dwelling units, all to be within areas designated Estate Residential, Village Residential, Residential and Major Institutional on Schedule "A" to this Plan subject to the following criteria:
  - All auxiliary group homes shall comply with the relevant zoning and registration requirements; and,

4.2 - 21



OP2006-40

(ii) To prevent a concentration of group homes and auxiliary group homes in any one area, standards, including a minimum distance separation, shall be adopted by the City.

### **Supportive Lodging Houses**

4.2.6.9 The City shall no longer permit the development of new Supportive Lodging Houses in any area designated Residential in the Official Plan. Existing Supportive Lodging Houses will be recognized as legal non-conforming uses and the City will no longer issue licences for such new facilities.

Existing facilities will continue to comply with the City's licensing and applicable zoning standards for supportive lodging houses as a requirement for renewing a license to operate in the City.

### **Supportive Housing Facilities**

- 4.2.6.10 The City shall permit supportive housing facilities for more than 10 persons (i.e. retirement homes) located in any area designated Major Institutional on Schedule "A" to this Plan and in the applicable Secondary Plan, subject to the policies of these documents, in particular the Institutional and Public Uses section of this Plan. No supportive housing facilities shall be permitted to locate in hazardous lands or hazardous sites.
- 4.2.6.11 The City shall have regard for the need for group homes, and other forms of supportive housing and shall provide opportunities for their establishment. In this regard, the City may create these opportunities on a planning area basis.
- 4.2.6.12 The City will monitor applications for, and the establishment of group homes in order to ensure available opportunities for additional group homes.
- 4.2.6.13 Council shall direct staff to review opportunities for the development of group homes when 60 percent of the potential opportunities in the City have been utilized. Staff will report to Council within one year of this direction and recommend appropriate strategies regarding adequate opportunities for this type of housing.
- 4.2.6.14 Notwithstanding Sections 4.2.6.7(iii) and 4.2.6.8(i) above:
  - a) Where a zoning by-law sets a limit on the number of group homes permitted within a planning area; and,
  - b) Where the said limit has been reached, an application for a minor variance to this provision of the zoning by-law, permitting the creation of an additional group home within the subject planning area will not be unfavourably considered by staff solely on the



basis that the limit within the subject planning area will thereby be exceeded, or that there are opportunities available elsewhere in the City.

### **Retirement Housing**

- 4.2.6.15 The City shall permit Retirement Housing in Residential, Commercial and Institutional and Public Uses designations in the Official Plan, subject to the following provisions:
  - (i) Retirement home shall comply with all zoning requirements set out in the City's By-law;
  - (ii) In determining the suitability of a site for use as retirement housing, due regard shall be given to:
    - The accessibility of the site to public transportation, shopping facilities, Places of Worship, libraries, public parks and other community service facilities;
    - b) Adequate vehicular ingress/egress and on-site parking;
    - c) Adequate on-site landscaped open space suitable for passive recreational use by the residents of the home;
    - d) Siting and landscaping to minimize any adverse impact on adjacent uses;
    - e) Impact of the development on the ecosystem and natural environmental features;
    - f) Appropriate integration of the proposed use with adjacent uses and the host neighbourhood;
    - g) Access to municipal water and sanitary waste;
    - Locating away from hazardous lands or hazardous sites; and,
    - i) Accessibility for persons with disabilities.
- 4.2.6.16 The City shall encourage the use of the City of Brampton Accessibility Technical Standards in the design and improvement of Retirement Housing.



Rosedale Village Senior Housing





Variety of Dwelling Units Day Springs Retirement Village





Fletcher's Meadow – Housing Types



Rosedale Village – Pedestrian Scale

## Residential

City of Brampton Official Plan 2006 September 2020 Consolidation

### 4.2.7 Design

Diversity in residential housing is to be achieved in conjunction with a variety of planned residential communities to reflect a high standard of environmental, design and functional qualities. The Development Design Guidelines adopted by City Council provides directions for dealing with design issues to ensure that new communities fit and are integrated with neighbourhoods. The Development Design Guidelines for residential areas are premised on the notion that variety and diversity are the key components of visually appealing and vibrant residential communities.

The City of Brampton will strive to create communities that have a high quality of development by:

- (i) Developing a strong community image and character, which may be articulated in the design of built form, protection, enhancement and buffering of natural heritage features, architecture, streetscape design details, gateways, open space/pedestrian/bikeway systems, and road patterns;
- (ii) Contributing to the existing natural features functions and linkages such as woodlands, valley lands, ponds, creeks and streams, as well as built structures with significant architecture, heritage features or important views and vistas;
- (iii) Enhancing the visual experience of residents, motorists and pedestrians. This may be achieved through the strategic alignment of road right-of-way. The layout of circulation and open space systems and the siting of major features, public uses and built form;
- (iv) Implementing sustainable management practices relating to waste reduction, and water, soil, air and energy conservation and to support a framework for environmentally sustainable development;
- (v) Creating an environment that contributes to the reduction of the fear and incidence of crime and improvement in the quality of life based on the Crime Prevention Through Environmental Design (CPTED) principles; and,
- (vi) Implementing the Flower City Strategy.

For ground-related residential developments, the following objectives shall be encouraged:

• to vary densities by introducing a variety of lot widths and housing types to promote diversity;



- to design housing that enhances the relationship between the house and the street;
- to create a varied and intimate streetscape;
- to use projecting elements such as porches, porticoes, bay windows and balconies;
- to observe an appropriate and comfortable relationship to grade for raised entrances and porches;
- to create architecturally well-scaled elevations with carefully considered window design placement;
- to use a variety of roof forms within one streetscape;
- to avoid the placement of large garages on narrow lots;
- to recess attached garages from the main building façade and limit the maximum garage projection;
- to avoid excessive parking of vehicles in the front yard on driveways and to promote a realistic driveway design that is complementary to the house and lot size;
- to proportion garages within the house frontage to ensure high quality streetscapes and habitable room widths with front windows; and,
- to use single car garages for townhouses, semi-detached and small detached units.

For non-ground related residential developments, the following objectives shall be encouraged in accordance with the Development Design Guidelines:

- to locate at primary streets and gateways intersections;
- to locate primary building faces parallel to primary roads;
- to locate parking areas below grade (where possible);
- to provide pedestrian protection (i.e. canopies) for apartment entrances;
- to encourage grade-related apartment units (i.e. entrance and main windows) facing the principal street; and,
- to locate mixed use development on the ground floor.

### **Policies**

- 4.2.7.1 Residential development proposals and complementary uses, including schools, shall be evaluated in accordance with the Development Design Guidelines and Urban Design section of this Plan.
- 4.2.7.2 The City shall review the design standards and criteria as necessary to reflect technological advances and proven innovations in individual unit and neighbourhood design and incorporate design standards and



Executive Townhouses Bramalea

### Residential





Building Quality Communities

- criteria in accordance with Section 4.10 Urban Design of this plan and the Development Design Guidelines.
- 4.2.7.3 The City shall encourage the use of the City of Brampton Accessibility Technical Standards in the design of public and private residential development to promote universal accessibility.
- 4.2.7.4 Through its review and approval of site plans for residential developments pursuant to the *Planning Act* and in accordance with Section 4.11 Urban Design and Section 4.6 Natural Heritage and Environmental Management of this Plan, the City shall:
  - Promote an appropriate massing and conceptual design of buildings;
  - (ii) Endeavour to achieve satisfactory access for public transit, automobiles, pedestrians, cyclists and persons with disabilities;
  - (iii) Encourage the protection and enhancement of safe and attractive built environments;
  - (iv) Encourage a high quality of landscape treatment which reflects the needs of both the site users and passers by;
  - (v) The provision of interior walkways, stairs, elevators and escalators to which members of the public including persons with disabilities have access from streets, open spaces and interior walkways in adjacent buildings;
  - (vi) Protect natural heritage features, encourage the preservation of trees and hedgerows, where possible and incorporate sustainable management practices, as appropriate to achieve an environmentally sustainable development;
  - (vii) Encourage the placement of recessed garages behind the main wall of the building;
  - (viii) Consider rear laneways for approval when they are permitted in a secondary plan and/or block plan subject to the submission of a detailed engineering servicing and design study to determine development standards acceptable to the City. This type of development will only be permitted in the context of a broader community. An operational/ maintenance mitigation strategy plan shall be approved by the City to obviate any increased costs to the City associated with this form of development; and,
  - (ix) Encourage the inclusion of accessible housing to meet the varying needs of persons with disabilities







### 4.2.8 Residential Land Supply

The Provincial Policy Statement requires municipalities to designate and maintain a minimum ten (10) year supply of serviceable residential land to meet the needs of the community. Available residential lands are to include existing lands for units that are a result of intensification and redevelopment.

Brampton's Growth Management Program provides strategic response to meet the Provincial requirement as well as to ensure that the City maintain the required 10 year supply based on the projected population for the Region of Peel.

#### **Policies**

- 4.2.8.1 The City shall consider future residential land needs and maintain a minimum 10-year supply through the timely preparation of Secondary Plans and regular reviews of the Official Plan. Reviews shall, among other matters, consider long term population and household growth, the anticipated demand for housing types and densities, intensification potential and availability of urban services.
- 4.2.8.2 The City shall, in cooperation with the Region of Peel and the Ministry of Environment, ensure that any lands designated for future residential development can be serviced with municipal water and sanitary services.
- 4.2.8.3 The City shall endeavour, at all times, to manage a development approval process where a minimum three-year supply of draft approved and vacant, registered lots and blocks and lands suitably zoned to accommodate residential intensification can be maintained within the inventory of designated residential lands.

OP2006-43

#### 4.2.9 Residential Phasing

Designated residential lands shall be developed to achieve economic efficiency in the provision of municipal services and infrastructure. Phasing of residential development allows for the orderly development of lands in the City and the timely delivery of services and infrastructure for its residents. Brampton's Growth Management Program is an effective planning tool for phasing development in concert with required urban services.

#### **Policies**

4.2.9.1 The City shall establish the phasing of residential development on the basis of economic efficiency in terms of capital and operating costs for necessary physical, community and institutional services and the degree

Residential



OP2006-43

of compliance with the objectives and policies of the Financial and Phasing section of this Plan.

- 4.2.9.2 The City shall, for Designated Greenfield Areas that are designated for residential purposes, not permit such lands to be developed for such purposes until a Secondary Plan and a Community Block Plan and associated environmental studies have been formulated for the particular new development area by means of an amendment to this Plan.
- 4.2.9.3 In the case of residential lands, the City may require that development of such lands be phased for release through policies set out in a Secondary Plan, Community Block Plan or in accordance with any Council adopted phasing policy or strategy and the Financial and Phasing section of this Plan.

#### 4.2.10 Monitoring

Brampton's objective to promote the development of a variety of housing forms and tenure for a diverse community is to be achieved within the dynamics of the market economic system. The housing market will be monitored on a regular basis as part of the Growth Management Program in conjunction with other applicable mechanism in use by CMHC, the Province and Region of Peel to determine whether the policies in this Plan are being achieved.

#### **Policies**

- The City, in conjunction with the Province and the Region of Peel as appropriate, shall monitor the performance of the housing market and development approval process in the City by:
  - Maintaining a development application tracking system and monitoring application processing time frames;
  - (ii)Monitoring the supply of draft approved and vacant, registered residential lots and blocks within the City together with the supply of residential land in general;
  - Monitoring the range of housing forms produced through new (111)development lands and intensification; and,
  - (iv) Monitoring housing prices and rents for various housing forms subject to the availability of sufficient data.
  - Monitoring the density of the Urban Growth Centre and (v) Designated Greenfield Area together with the Region of Peel;
  - (vi) Monitoring the amount of residential development occurring within the built-up area together with the Region of Peel.







- 4.2.10.2 The City shall, for Designated Greenfield Areas that are designated for residential purposes through a major or minor Official Plan Review, not permit such lands to be developed for such purposes until a Secondary Plan and a Community Block Plan have been formulated for the particular new development area by means of an amendment to this Plan.
- 4.2.10.3 In the case of residential lands designated through a major or minor Official Plan Review, the City may require that development of such lands be phased for release through policies set out in a Secondary Plan, Community Block Plan or in accordance with any Council adopted phasing policy or strategy and the Financial and Phasing section of this Plan.



#### 4.3 COMMERCIAL

The commercial fabric of the City of Brampton is concentrated in three main areas, namely: the Central Area, Office and Retailing areas. Each component has a distinctive role to play in the development of the City as a sustainable community and for Brampton to fulfill its role as a major urban centre.

The economic and cultural vitality of Brampton depends on a robust and healthy downtown and Central Area. Policies within Section 4.1 – Central Area reinforce the Central Area as the place for business, shopping, living, dining, entertainment and cultural activities in the City of Brampton.

In addition to the Central Area, there are a number of designations for office development in the Official Plan as shown in Schedule "A". These areas form part of the City's employment areas and contribute to the achievement of the employment forecasts set out within section 2 of this plan. Some of these areas are also identified as mobility hubs and major transit station areas on the City Concept schedule as they are strategically located with respect to the transportation system and other important site attributes. These designations reflect the desire of the City to promote a human scale of development and compatible land uses that offer livework opportunities, where practical, while taking advantage of existing and proposed transportation and transit infrastructure. Policies related to the City's office areas are contained within section 4.4 of this Plan.

Retailing represents an important part of Brampton's economy and with the identification of an appropriate retail hierarchy in the Official Plan, the widest range of goods and services can continue to be provided to those who live or work in Brampton. Brampton's retailing is organized within a hierarchy that delivers goods and services at a regional, district or local scale.

The designations and policies of this section are consistent with the City's "Six Pillars" Strategic Plan that forms the underlying foundation of the Official Plan, in particular Pillar Two: "Managing Growth" and Pillar Four: "A Dynamic and Prosperous Economy."

### **Objectives**

OP2006-43

It is the objective of the Commercial policies to:

- The Central Area and Urban Growth Centre form essential components of the commercial fabric of the City;
- Encourage commercial uses to locate in a manner that supports the b) principles of complete communities and contributes to place making by identifying opportunities for commercial uses in strategic locations that are conveniently accessible by all modes of transportation;



Downtown Brampton



Ideal Vision for Downtown Brampton – European Example

OP2006-43 Objectives a), b)

### Commercial





OP2006-43 Objective e)

OP2006-43



Main Street South

OP2006-43

### Commercial

City of Brampton Official Plan 2006 September 2020 Consolidation

### Objectives (cont'd)

- c) Establish a retail hierarchy that will promote the efficient distribution of goods and services and satisfy the consumer needs of those who live or work in Brampton while providing employment opportunities;
- d) Designate appropriately located multi-purpose retail sites where people can access them easily by foot or bicycle to promote sustainable communities and place making opportunities, and to satisfy the market demand for consumer goods and services; and,
- e) Promote green businesses and eco-business park development by undertaking a green economic development strategy.

#### 4.3.1 General Commercial Policies

- 4.3.1.1 Recognize the Central Area as the City's primary location for a diverse range of Commercial activity essential to the City's economic wellbeing.
- 4.3.1.2 Human scale commercial development shall be encouraged through the use of urban design and architectural controls in accordance with the Urban Design Section of this Plan.
- 4.3.1.3 The City shall, in considering applications for commercial or mixed commercial-residential uses adjacent to residential areas, give due regard to the minimization of environmental, noise, pollution and visual impacts in accordance with the Urban Design and Natural Heritage and Environmental Management sections of this Plan.
- 4.3.1.4 Office uses are permitted within Retail designations as set out in this section and are also permitted in the Central Area and other designations as set out in section 4.4 of this Plan.
- 4.3.1.5 Through its review and approval of development applications pursuant to the Planning Act and in accordance with the policies of Section 4.11 Urban Design and Section 4.6 Natural Heritage and Environmental Management of this Plan, the City shall:
  - (i) Require the approval of a Design Brief that reflects the directions set out in the Development Design Guidelines prior to zoning approval;
  - (ii) Promote an appropriate massing and conceptual design of buildings;
  - (iii) Endeavour to achieve satisfactory access for vehicles, public transit, cyclists and pedestrians including persons with disabilities;
  - (iv) Encourage the provision of safe and attractive built environments;



## <u>Brampton</u>



- (v) Encourage a high quality of landscape treatment, which reflects the needs of both the site users and passers-by;
- (vi) Promote the provision of interior walkways, stairs, elevators and escalators to which members of the public including persons with disabilities have access from streets, and open spaces;
- Protect and enhance the natural heritage features and functions such as (vii) wetlands and woodlands identified in subwatershed and environmental studies, and maintain, where practical, trees and hedgerows, by addressing impacts through site planning and design, and sustainable management practices to achieve an environmentally sustainable development;
- (viii) Encourage the projection of architectural elements such as canopies, arcades and bay windows, which enliven the street frontage and promote visual diversity;
- Encourage the majority of the site's building frontage to be located close to (ix) the street line of their frontage in order to reinforce the street edge and promote the pedestrian scale of shopping streets and public spaces, where appropriate. A building requiring loading door(s) shall be well removed from arterial and collector roads;
- Encourage increased setbacks and/or buffers where commercial areas abut (x) low density residential zones;
- Promote site planning which minimizes the impact of parking areas and (xi)service areas as much as possible through their configuration and the use of landscaping and grading, include test management practices to address stormwater runoff and its impact on water quality and infrastructure;
- (xii)Encourage best management practices for commercial development in terms of waste reduction, and water, soil, air and energy conservation (i.e. green urban and building design standards) and promoting green development and the principles of Leadership in Energy and Environmental Design (LEED) standards) which supports a framework for environmentally sustainable development;
- (xiii) Implement the Flower City Strategy, and;
- Encourage the use of the City of Brampton Accessibility Technical (xiv) Standards to promote universal design in retail development.
- 4.3.1.6 Development of some office or mixed-use projects will be governed by a hierarchy of maximum density guidelines to be found in the relevant Secondary Plans. Specific refinement of permissible office and mixed use densities within these ranges may be specified where appropriate in the relevant Secondary Plans.

4.3.1.7

OP2006-43

The City shall consider the use of green infrastructure (e.g. streets), as feasible to protect the environment, improve aesthetics and enhance pedestrian mobility.

4.3.1.8

OP2006-044

Places of Worship shall only be permitted on lands designated Central Area on Schedule A, and Regional Retail, District Retail and Convenience Retail on Schedule A2 of this Plan. Places of Worship shall be functionally





The Rose Theatre Brampton

### Commercial





compatible with the adjacent commercial land use. The scale, access and parking associated with the Place of Worship shall be compatible with existing and planned land uses on adjacent sites.

- 4.3.1.9 Notwithstanding the permissions for movie theatres in Section 4.1.6, the following two exceptions, which are currently existing and Ontario Municipal Board approved respectively, shall continue to be acknowledged as permitted uses subject to the following limitations:
  - a) Gateway Six (Queen Street and Gateway Boulevard)-movie theatres shall be permitted subject to a maximum of 6 screens and 1,490 seats; and,
  - b) First Gulf Properties (Steeles Avenue and First Gulf Boulevard) movie theatres shall be permitted subject to a maximum of 10 screens and 42,000 square feet (3,902 square metres) gross commercial area.
- 4.3.1.10 Council may from time to time, as it deems appropriate, establish Community Improvement Programs, planning policies, development standards or financial assistance programs to stimulate or support development within portions of the Central Area in recognition of:
  - The unique role of the Central Area as the business and entertainment centre of Brampton and as an area that benefits all residents and businesses in Brampton;
  - The appropriateness of supporting some of the cost of establishing and maintaining a vital Central Area;
  - The relative higher costs of development within the Central Area due to factors such as lot size constraints and site rehabilitation requirements;
  - Existing facilities such as parks, recreation and cultural facilities, public parking facilities and public transit which constitute significant resources capable of supporting additional development; and,
  - The City's high standards for public safety in terms of hazard management and emergency preparedness.



McLoughlin Park – Downtown Brampton (Queen Street & James Street)

### Commercial





#### 4.3.2 **Retail**

Retailing is constantly changing in response to innovations in technology, evolving demographics and changing lifestyle patterns. The dynamic nature of retailing presents challenges for planning commercial uses within the City. As such, commercial strategies need to balance the flexibility necessary to address the evolving form and function of retail centres with the specific requirements to achieve sustainable development consistent with the goals and objectives of the City.

Supermarkets have become larger and now offer non-traditional product lines. Entertainment-based retail centres have become a part of the current commercial fabric. The resulting emergence of large format, theme stores and power centres and the consolidation of department store anchors have induced property owners to invest in new mall concepts that include big box retailers and entertainment components such as large-scale movie theatres and theme restaurants.

The retailing of goods and services represents an important component of Brampton's economy as well as a means to provide the widest range of consumer goods and services to the residents of Brampton and those in outlying areas. Schedule "A2" identifies the City's Retail Structure which includes Regional, District, Neighbourhood and Convenience Retail. The intent of this retail hierarchy is to ensure a well-balanced distribution of centers that offer goods and services to residents and businesses in a convenient fashion. As well, commercial centres act as a strong structuring element in community design, and contribute to creating a sense of place and identity.

#### **Policies**

- 4.3.2.1 The Retail designations identified on Schedule "A2" of this Plan are used to indicate the location of land uses that primarily involve retail trade but also include the buying and selling of goods and services including retail stores, offices and service functions, cultural and entertainment facilities and community services.
- 4.3.2.2 The City shall encourage an appropriate distribution of retail centres in accordance with the designations of this Plan and the Secondary Plans to effectively accommodate the total potential demand for retail goods and services to Brampton residents and those in outlying areas.
- 4.3.2.3 This Plan acknowledges the need to designate future retail hierarchies in both North East Brampton and North West Brampton consistent with the retail policies and designations of this Plan. These centers will be designated on Schedules "A" and "A2" of this Plan as part of the implementation of Secondary Plans for these new development areas of the City.



Lakeridge Plaza



South Fletchers Meadow Plaza



McLaughlin Corners West Plaza

### Commercial

City of Brampton Official Plan 2006 September 2020 Consolidation

4.3 - 5



OMB Decision February 5, 2015 PL120151 Section 4.3.2.5

OMB Decision February 5, 2015

# 4.3.2.4 The City shall restrict entertainment uses in all the Retail designations to ensure they are of a limited scale relative to the primary retail function of a particular retail centre in accordance with Section 4.3.1.9 of this Plan and as defined in the relevant Secondary Plan and/or zoning by-law, yet recognize commercial trends with respect to movie theatres. Such restriction is also necessary to protect Central Area's role as the City's primary entertainment center.

- 4.3.2.5 Notwithstanding the importance of the Central Area as the focus for community activity, the following additional limited permissions for movie theatres in Regional Retail and Local Retail designations shall be allowed to be consistent with commercial trends:
  - a) Regional Retail designations movie theatres shall be permitted on two of the City's Regional Retail designated sites and two conceptually identified Regional Retail areas in North East Brampton and West Brampton as follows:
    - Highway 410/Bovaird Drive movie theatres shall be permitted subject to a maximum of 16 screens and 3, 860 seats;
    - Highway 10/Steeles Avenue movie theatres shall be permitted subject to a maximum of 10 screens and 3,050 seats;
    - North East Brampton movie theatres and the phasing of construction of movie theatres shall be determined based on studies undertaken as part of the preparation of secondary plans for the emerging areas of northeast Brampton;
    - West Brampton movie theatres and the phasing of construction of movie theatres shall be determined based on studies undertaken as part of the preparation of secondary plans for the emerging areas of west Brampton.
  - b) Neighbourhood and District Retail designations movie theatres shall be permitted in Neighbourhood and District Retail designations subject to a maximum of 3 screens and 780 seats.
- 4.3.2.6 The City may require appropriate studies to be undertaken in the following circumstances in order to ensure consistency with the objectives and policies of this section, Section 4.11 Urban Design and Section 4.6 Natural Heritage and Environmental Management of this Plan:
  - a) In order to assist in the planning of new Secondary Plan areas, the City may undertake or require the submission of commercial studies to determine the type, location, and extent of intended







- retail land use designations in order to adequately serve the anticipated future trade areas;
- b) Proposals to change, delete, expand or add to the designated Retail designations shall be subject to an Official Plan Amendment. The City may require applicants to submit supporting studies identifying the market and/or planned function, environmental, design and traffic impact of such a change in designation;
- c) Applications for the redesignation of obsolete or under-utilized retail sites for residential uses may require appropriate market impact and planned function studies to be submitted to the City to demonstrate that the existing commercial designation is no longer viable; and,
- d) The City may require the submission of appropriate studies to support proposals to designate new small scale business, retail, office or service commercial sites or clusters in Secondary Plans.
- 4.3.2.7 The City shall, in considering applications for retail centres adjacent to residential areas, give due regard to the minimization of environmental, noise, pollution and visual impacts in accordance with the Urban Design and Natural Heritage and Environmental Management sections of this Plan.
- 4.3.2.8 Mixed use development is encouraged that envisions retail and community/institutional uses at grade, integrated with office and residential uses developed at upper storeys.

#### Interpretation

- 4.3.2.9 The City shall interpret the location of Retail designations on Schedule "A2" of this Plan to be approximate. The City shall require the specific location of Retail centers and all other commercial uses including livework units in a residential area to be designated in Secondary Plans, where applicable.
- 4.3.2.10 The City may approve a retail centre proposal that is within, or in the general vicinity of, a particular retail designation without an amendment to this Plan, or the applicable Secondary Plan, provided that:
  - The retail centre proposal is of the type and scale designated as applicable for the particular area;



Building Façade Improvements

### Commercial



- b) Such a retail centre has not already been approved for an adjacent site; and,
- c) The specific site of the proposal possesses all of the key attributes of the original designation for the use intended.

#### Phasing and Integration of Retail Areas

- 4.3.2.11 The City may permit Regional Retail designations to be developed in stages where this is appropriate to meet the needs of a growing trade area population. The basic requirements for the development of the complete centre will be established in the first phase.
- 4.3.2.12 Where retail uses appropriate to a particular location are proposed to be developed adjacent to existing or approved commercial development, the City may require that the location and design of structures, parking areas and access points be integrated with those of the existing or approved adjacent uses.
- 4.3.2.13 The City shall encourage the development of retail areas to be planned and managed in an integrated manner and to be of sufficient scale to accommodate the majority of establishments appropriate to a given location.
- 4.3.2.14 Through its review and approval of development applications for new retail development pursuant to the *Planning Act* and in accordance with the policies of Section 4.10 Urban Design and Section 4.5 Natural Heritage and Environmental Management of this Plan, the City shall require the approval of a Design Brief to implement the City's Development Design Guidelines prior to zoning approval.
- 4.3.2.15 In particular, where a retail development is proposed as a condominium, it will be subject to rigorous urban design analysis in order to achieve a built form that is compatible with the adjacent community.

### 4.3.3 Regional Retail

Regional Retail sites are intended to be planned as large scale multi-use, multi-purpose centres or areas offering a diverse range of retail, service, community, public and institutional and recreational uses serving a major portion of the community and/or broader regional market.

Regional Retail centers or areas serve as identifiable destinations for major shopping needs, recreation, entertainment and hospitality uses.



Regional Retail Centre

### Commercial



#### **Policies**

- 4.3.3.1 Regional Retail centers shall be designated at key intersections of arterial roads and/or Provincial highways to conveniently serve a fairly large trade area.
- 4.3.3.2 Regional Retail sites shall be served by primary transit routes to provide the greatest possible accessibility to the wider community.
- 4.3.3.3 The integration of transit facilities within Regional Retail sites shall be encouraged.
- 4.3.3.4

OP2006-43

OMB Decision February 5, 2015 PL120151

4.3.3.5

OP2006-044 Section 4.3.3.5 Regional Retail centres generally will be in excess of 46,500 square metres (500,000 square feet) of total gross leasable area in size. Permitted uses include all types of retail stores, major full line department stores, discount department stores, major and specialty food stores, supermarkets, pharmacies, restaurants, Major Offices, retail warehouses, entertainment facilities and service establishments. Regional Retail centres are typically anchored by major full line department stores, discount department stores, or retail warehouses such as warehouse membership clubs and home improvement stores. Notwithstanding the foregoing, entertainment uses shall be subject to Section 4.3.2.4 of this Plan.

Complementary uses such as automobile service stations may be permitted in addition to community services, open space, recreational facilities, cultural facilities and other institutional uses. Residential uses may also be integrated into Regional Retail areas if provided for in multiuse plans adopted as a component of a relevant Secondary Plan. Places of Worship shall be permitted subject to Section 4.9.8 of this Plan.

- 4.3.3.6 The specific Regional Retail areas designated on Schedules "A" and "A2" of this Plan are:
  - (i) Brampton Shopper's World (NW quadrant of Hwy 10 & Steeles Avenue West);
  - (ii) Bramalea City Centre (SE quadrant of Dixie Road & Queen Street East); and,
  - (iii) Trinity Common (NE quadrant of Highway 410 & Bovaird Drive).



Bramalea City Centre





Regional Retail Centre, Trinity Commons (Hwy 410 & Bovaird Dr.)

#### Commercial







District Retail Heart Lake Town Centre



Leons Home Furnishing Warehouse

OP2006-044 Section 4.3.4.5



Springdale Square – Bovaird Dr & Mountainash Rd

### Commercial

City of Brampton Official Plan 2006 September 2020 Consolidation

#### 4.3.4 District Retail

District Retail sites are generally planned as multi-use, multi-purpose developments that offer a wide range of retail, service, community, institutional and recreational uses serving several nearby residential and business areas at a sub-regional scale.

#### **Policies**

- 4.3.4.1 District Retail centres shall be designated at the intersection of an arterial road and/or provincial highway with an arterial or collector road.
- 4.3.4.2 Designated locations shall be well-served by public transit.
- 4.3.4.3 Where appropriate, District Retail centers shall be integrated with existing or planned major public, institutional, recreation and office uses and multiple density housing.
- 4.3.4.4 The City shall interpret a District Retail centre as a group of retail establishments that generally ranges from 11,620 to 46,500 square metres (125,000 to 500,000 square feet) in total gross leasable area. District Retail centres will be anchored usually by any two of the following uses:
  - Supermarket, major department store, discount department store, home improvement store, warehouse membership club and, hardware and automotive store. In addition, pharmacies, restaurants and service establishments are also permitted uses.
- 4.3.4.5 Complementary uses including places of worship and institutional uses such as government offices compatible with and complementary to the planned function and policies of the designation may also be permitted within areas designated District Retail in Secondary Plans. Places of Worship shall be permitted subject to Section 4.9.8 of this Plan.
- 4.3.4.6 The City may permit complementary uses such as gas bars, rapid oil change operations, car washes, service commercial, office and entertainment uses in conjunction with the District Retail designation. Notwithstanding the foregoing permitted uses, the permission of entertainment uses shall be subject to Section 4.3.2.4.



# Ow Brampton... Future

#### 4.3.5 Local Retail

Local Retail centers consist of Neighbourhood Retail and Convenience Retail sites as designated on Schedule "A2". These sites are usually located in residential areas in order to serve the shopping needs of the community. Designations and related policies are specified in this Plan act as a guide to detailed policies and locations in the applicable Secondary Plan.

#### **Policies**

- 4.3.5.1 Local Retail sites may front onto local, collector or arterial roads subject to the access policies of Section 4.5 Transportation and shall be easily accessible to the residential areas they are intended to serve. Designated sites should provide easy access to pedestrians, transit and auto routes.
- 4.3.5.2 Local Retail sites will preferably be located at an intersection with a transit stop and in conjunction with open space, a public amenity and/or higher density housing to form a localized focal point for the trade area intended to be served and to promote a walkable, transit-supportive community.
- 4.3.5.3 Local Retail sites shall be well served by public transit.
- 4.3.5.4 Permitted uses typically include small scale retail stores, supermarkets or specialty stores, junior department stores, pharmacies, restaurants and service establishments that primarily serve the surrounding residential area. Notwithstanding the permission for restaurant uses, drive-through facilities, where permitted shall be located in the site plan sensitive to their impact on adjacent residential areas.
- 4.3.5.5 The Local Retail uses are defined as follows:
  - a) Neighbourhood Retail: A group of retail establishments that generally range from 3,700 to 11,620 square metres (40,000 to 125,000 square feet) and are typically anchored by a supermarket, but may also be anchored by a pharmacy or smaller scale home improvement outlet.
  - b) <u>Convenience Retail</u>: One or more retail or service establishments planned and developed as a unit not exceeding 3,700 square metres (40,000 square feet).

Complementary uses such as those permitted in the Institutional and Open Space designations may also be permitted within areas designated for Local Retail purposes in Secondary Plans. Places of Worship shall be permitted subject to Section 4.9.8 of this Plan.



Neighbourhood Retail Centre Mayfield Rd & Hurontario St.



Convenience Retail Fletchers Meadow

### Commercial

City of Brampton Official Plan 2006 September 2020 Consolidation

OP2006-044 Section 4.3.5.6

4.3.5.6





Queen Street Retail, Downtown Brampton



Auto-oriented Uses Demonstrating High Architectural Standards

### Commercial

City of Brampton Official Plan 2006 September 2020 Consolidation

- 4.3.5.7 The City may permit complementary uses such as gas bars, car washes, service commercial, office and entertainment uses in conjunction with any of these Local Retail designations. Motor vehicle sales and rentals, body repair shops and truck washes are not permitted uses.
- 4.3.5.8 The City shall designate Local Retail use areas in appropriate locations in the Secondary Plan. An Official Plan Amendment will be required to permit the development of a new Local Retail centre in a location not designated for such a use in the relevant Secondary Plan or to permit an extension to an existing Local Retail centre.
- 4.3.5.9 The City shall, in the Secondary Planning process, designate the number and distribution of Local Retail uses within secondary plan areas recognizing that nearby Business Corridor designations may accommodate competing retail uses. It is not the intention of this Plan to safeguard the residential trade areas of Local Retail uses internal to residential areas by selectively restricting competition from retail centers located outside residential trade areas.

### 4.3.6 Small Scale Commercial in Secondary Plans

It is intended that small scale commercial sites or clusters of a business, office, retail or service nature may be recognized or designated in Secondary Plans. Development of designated small scale commercial sites shall be subject to a superior urban design.

### **Policies**

- 4.3.6.1 Small scale business, retail, office or service commercial sites or clusters, ranging up to approximately 2 hectares (5 acres) in size, that do not fit the Local Retail definitions, may also be designated in predominantly residential Secondary Plans without needing an amendment to this Plan.
- 4.3.6.2 The City shall require that such small scale business, retail, office or service commercial sites or clusters are only designated in Secondary Plans to recognize existing legal uses or pursuant to a satisfactory market and/or planned function and land use planning evaluation that addresses existing or potential designations in this Plan and adjacent Secondary Plans.
- 4.3.6.3 Through its review and approval of development applications for commercial development pursuant to the *Planning Act* and in accordance with the policies of Section 4.11 Urban Design and Section 4.6 Natural Heritage and Environmental Management of this Plan, the City shall require the submission of a design brief to implement the City's Development Design Guidelines prior to zoning approval.







#### 4.3.7 Motor Vehicle Commercial

#### **Policies**

- 4.3.7.1 The City may permit Motor Vehicle Commercial uses including gas bars, automobile service stations, limited automobile repair facilities and car washes in all of the land use categories on Schedule "A" of this Plan provided that, where applicable, such uses are appropriately designated in the respective Secondary Plans, and subject to Section 4.11.3.6 of this Plan and the Development Design Guidelines.
- 4.3.7.2 A drive-through facility may be permitted in conjunction with a Motor Vehicle Commercial use subject to specific provision in the respective Secondary Plan, Section 4.11.3.6 of this Plan and the Development Design Guidelines. Such development shall be subject to site plan approval and addresses, among other matters, compatibility with adjacent land uses, a satisfactory on-site traffic circulation study including ingress/egress arrangements, and a suitable design with respect to built form, adequate on-site parking, screening, signage and safety.
- 4.3.7.3 In the case of areas not subject to Secondary Plans, gas bars, automobile service stations and car washes will be permitted subject to an amendment to this Plan, provided that such uses are limited to one per intersection and subject to Section 4.11.3.6 of this Plan and the Development Design Guidelines.
- 4.3.7.4 Motor Vehicle Commercial uses will be discouraged as stand-alone uses and should be integrated with other commercial development.
- 4.3.7.5 Motor Vehicle Commercial uses will be permitted to locate at intersections, except where such locations are important or sensitive with respect to City image, character, streetscape or significant natural factors, as determined through the secondary plan process.
- 4.3.7.6 The City shall, when evaluating proposals to develop or expand a Motor Vehicle Commercial use, have regard for the following:
  - a) The potential environmental, noise, visual (including signage), and air quality effects of such a use on adjacent existing or proposed uses, especially residential, in accordance with the Urban Design and Natural Heritage and Environmental Management sections of this Plan; and,
  - b) The potential effects of such a use on personal safety, the parking and traffic circulation generated by adjacent uses, and on the traffic movement on adjacent streets.





Auto-oriented Uses Demonstrating High Architectural Standards

### Commercial





4.3.7.7 Notwithstanding the above policies, Business, Highway Commercial, Service Commercial or similar designations not explicitly identified in this Plan, may be permitted within "Residential" designations as shown on Schedule "A" as necessary and appropriate in the context of all other objectives and policies of this Plan, to either provide service to the surrounding population or to provide service to a broader area or to those passing through the area, provided they are designated in the relevant Secondary Plan.

### 4.3.8 Live-Work Units

The City recognizes the opportunity for Live-Work Units that provide for limited home-based office, personal service and convenience commercial uses that are compatible with the primary residential use and the surrounding community.

#### **Policies**

- 4.3.8.1 Live-Work Units shall be identified, as appropriate, as part of the preparation of Block Plans with respect to the emerging Secondary Plan areas of the City.
- 4.3.8.2 Regulations relating to the location of Live-Work Units shall be included in the City's Comprehensive Zoning By-law.
- 4.3.8.3 Zoning By-law regulations relating to Live-Work Units shall be based on the following:
  - a) The home occupation is intended to be carried on primarily by the residents of the Live-Work Unit;
  - b) The home occupation shall be accessory to the primary residential use of the Live-Work Unit, and the area within the Live Work Unit devoted to the home occupation shall be restricted to a percentage of the size of the dwelling unit, to be specified by the implementing Zoning By-law;
  - Outside storage and display areas will be prohibited and exterior lighting and signage will be restricted to avoid impacting adjacent land uses; and,
  - d) The home occupation shall be compatible with the adjacent community with respect to noise, odour, traffic and parking and the Live-Work Unit shall be compatible with the built form of adjacent residential units.







GTA Examples of Live-Work Units

### Commercial

OP2006-43

### Our Future

#### 4.4 EMPLOYMENT

With a population of 7.8 million people in 2001 and a workforce of some 3.8 million, the Greater Golden Horseshoe is one of the fastest growing regions in North America, and represents an economy of international significance.

Brampton's strategic location within Canada's largest population centre provides an excellent economic advantage for attracting business and industry. Brampton is in proximity to a large proportion of the North American market and is serviced by an extensive highway and rail network that provides easy access to local, national and international markets. Brampton's other strengths include its skilled and educated labour force, proximity to Lester B. Pearson International Airport, the presence of two intermodal terminals, available serviced land and Brampton's reputation as a great place to live, work and play.

Brampton is home to the third largest population and the third largest number of workers among the municipalities that comprise the Greater Golden Horseshoe based on daytime place-of-work data from the 2001 Census of Canada. In this respect, the City recognizes the opportunity to achieve a strong live-work ratio as a means of enhancing the quality of life of the community and contributing to sustainability.

Based on the bi-annual Brampton Economic Development Office's Employer Survey Data for 2003, Brampton's manufacturers play a significant role in six of the ten manufacturing clusters identified in the Greater Toronto Area. These six manufacturing clusters include Automotive, Food, Chemical, Metal Manufacturing, Production Technology, and Jewellery and Precious Metals. Brampton is therefore widely recognized as a powerhouse of economic activity and growth in Peel Region.

The goal with respect to Pillar Four of Brampton's Strategic Plan, entitled "A Dynamic and Prosperous Economy", seeks to foster the emergence of Brampton as one of Canada's dynamic and prosperous local economies by attracting and retaining targeted employment growth in strategic locations. Targeted industrial sectors include life sciences (pharmaceutical, bio-medical), advanced manufacturing and design (automotive, aerospace, consumer products), food and beverage (processing and equipment), retail trade (administration and logistics), information and technology, and financial services.

The City also recognizes the need for a green economic development strategy that encourages the development of green businesses and eco-business park initiatives such as the Pearson Eco-business Zone that will demonstrate environmental leadership and contribute to a healthy community.

Industrial and related employment uses represent the primary activities within Brampton's economy and that are anticipated to continue during the period of this Official Plan. The objectives and policies contained in this section provide direction for the protection of the City's designated industrial land supply to facilitate the



Brampton CN Intermodal Terminal



Goreway Business Park



4.0 A Dynamic and Prosperous Economy



First Gulf Business Park Biscayne Crescent

### **Employment Lands**







Daimler Chrysler Plant Chrysler Drive

OP2006-43 Objectives b), d), f) and h)



ABB Incorporated – Westcreek Blvd

### **Employment**

City of Brampton Official Plan 2006 September 2020 Consolidation development of the non-retail service sector in accordance with the Business Corridor and Industrial designations and other relevant policies of this Plan.

#### **Objectives**

It is the objective of the Employment Area policies to:

- a) Retain and enhance business, industry and employment opportunities within Brampton;
- b) Designate high quality employment areas close to major transportation and transit facilities that support the principles of complete communities by providing convenient access to jobs and that are compatible with adjacent natural areas and land uses;
- c) Encourage a City-wide average live-work ratio of 2:1 by 2031 that will contribute to sustainability and enhance the quality of life of the community;
- d) Protect the supply of designated employment areas within the City for purposes including, but not limited to, manufacturing, warehousing, offices and associated retail and ancillary services;
- e) Increase the proportion of the City's non-residential assessment base by facilitating and promoting increases in the current level of business and industrial activity;
- f) Provide infrastructure and other municipal services for the continued operation and appropriate expansion of viable industrial uses within the City;
- g) Provide for supporting provisions for future manufacturers and new land use opportunities for expected growth in the non-retail service sector;
- h) Develop a green economic development strategy that promotes sustainable green businesses and eco-business zones that encourage and demonstrate environmentally responsible corporate programs and contribute to a healthy community, and;
- i) Provide for a land use pattern to ensure that industries and sensitive land uses are appropriately designed, buffered and/or separated from each other.





#### 4.4.1 Business Corridor

The Business Corridor designation recognizes, where appropriate, the existing linear commercial and industrial development that has occurred along certain sections of major roads in the City of Brampton. The Business Corridor designation permits a broad range of employment and employment-related uses. Certain lands within the Business Corridor designation are planned to accommodate a broad range of business, service, and institutional uses to serve the general public and adjacent employment areas. It is recognized that employment areas typically accommodate a certain range of ancillary uses without negatively impacting the viability of employment lands or employment operations. Accordingly, these uses are not subject to policy 4.4.1.8. Places of Worship shall be permitted subject to Section 4.9.8 of this Plan.

A number of uses shall be prohibited on lands designated Business Corridor including auto-body paint and repair, automobile repair, commercial self-storage warehouses, and retail and industrial uses that involve outdoor storage and outdoor display of merchandise. In addition, a superior level of urban design is required to maintain the positive business image of the City's industrial areas, including restricting open storage and truck trailer parking areas away from their entrances.

Notwithstanding the foregoing, development, infilling and redevelopment for supportive housing facilities and certain noise sensitive public and institutional uses such as day care centres, schools, nursing homes and hospitals will not be permitted within the Lester B. Pearson International Airport (LBPIA) Operating Area.

### **Policies**

- 4.4.1.1 The boundaries of the Business Corridor designations are to be interpreted flexibly and refined appropriately at the Secondary Plan level in accordance with studies undertaken as part of a new Secondary Plan or Secondary Plan review process.
- 4.4.1.2 Through the Secondary Plan process, the Business Corridor designation will be broken down as appropriate into various sub-designations (such as Prestige Industrial, Office, Mixed Commercial/Industrial, Highway Commercial, Service Commercial, Highway and Service Commercial and Business) and specific policies will be set out with respect to industrial, office, retail and service uses, restaurants, hotels and motels, and entertainment uses along with the appropriate requirements and restrictions as follows:
  - (i) Office Uses:

OMB Order March 15, 2013 PL080248



Magna International



Loblaws Corporate Headquarters

### Employment Lands





Site specific OMB appeal by 805062 Ontario Ltd. (2550 Steeles Avenue) and 857529 Ontario Ltd. (3 Walker Drive)



Hudson Bay Company Headquarters

OMB Order March 15, 2013 PL080248

### **Employment**

City of Brampton Official Plan 2006 September 2020 Consolidation Corporate offices, ancillary offices, business-serving office uses within industrial malls, and free-standing office uses will be permitted through various sub-designations subject to criteria related to the following:

- consideration of the estimated economic/employment demand for the area;
- density of the surrounding area, with a permitted maximum density of 0.5 FSI, where such office uses are not located along intensification corridors;
- location of site within the Business Corridor area, with a
  preference given for sites in the proximity of major roads
  which are, or have the potential to be, serviced by public
  transit; and,
- issues related to site design, including parking, outdoor storage and service areas, and landscaping.

### (ii) Major Office:

Major Offices may be permitted on lands designated Business Corridor which are suitably designated in the applicable Secondary Plan, provided that such lands are also located within a Mobility Hub or Intensification Corridor. A proposal for a Major Office development on lands designated Business Corridor not within a Mobility Hub or Intensification Corridor may be considered subject to an amendment which must have regard to the potential impact on the Central Area.

#### (iii) Retail Uses:

Retail uses in excess of 1,000 square metres (individual store or a cluster of stores) not already permitted in a Secondary Plan that was in force prior to the approval of Amendment 2006-043 are subject to Sections 4.4.1.8 and 4.4.1.9.

#### (iv) Restaurant Uses:

Restaurant uses may be permitted through specific subdesignations subject to the following criteria:

 One restaurant per industrial mall, with restrictions on the maximum Gross Leasable Area of the restaurant use to be set out in the respective Secondary Plan and/ or Zoning Bylaw;





- Free-standing restaurants to be permitted in the appropriate sub-designations in Secondary Plans subject to locational and maximum Gross Leasable Area restrictions;
- Restaurant campuses (3 or more restaurants developed on the same site and/ or planned as a unit) may be permitted where specifically designated in Secondary Plans, subject to an evaluation of the potential impact on the Central Area, where appropriate.

#### (v) Hotels and Motels:

Hotels are permitted in the proximity of a 400 Series Highway intersection. Motels, as defined in Section 5.2 of this Plan, are permitted within all sub-designations subject to appropriate locational criteria along arterial roads.

#### (v) Entertainment Uses:

The City may permit entertainment uses within sub-designations in accordance with Section 4.3.2.4 of this Plan and as defined in the relevant Secondary Plan and/or zoning by-law.

OP2006-044

Places of Worship up to approximately 5,000 square metres (54,000 square feet) in gross floor area shall be permitted on lands designated Business Corridor on Schedule A of this Plan. The scale, access and parking associated with Places of Worship shall be functionally compatible with existing and planned land uses on adjacent sites.

Places of Worship with a gross floor area greater than 5,000 square metres shall be permitted in a Business Corridor designation, only if the site is located in an area intended for commercial, mixed commercial/industrial or light industrial uses, subject to amending the applicable Secondary Plan and Zoning By-law, in accordance with Section 4.9.8 of this Plan.

4.4.1.3 Notwithstanding the above noted restrictions on office, retail and service, restaurant, and hotel and motel uses in the Business Corridor designations, such uses, except for entertainment uses and except for more than one restaurant in an industrial mall, that are legally existing, zoned or designated in an approved Secondary Plan, as of the date of approval of this Plan, shall continue to be acknowledged as permitted uses in this Plan and shall be deemed to conform to the policies of this Business Corridor section.



Marriott Courtyard Orion Power Centre



Cineplex Odeon at Orion Gate

### **Employment**Lands



- 4.4.1.4 The City shall also permit Supportive Housing Facilities to be permitted within areas designated as Business Corridor that are not within the Lester B. Pearson International Airport (LBPIA) Operating Area subject to the following criteria:
  - (i) The supportive housing facility shall have direct access or frontage on an arterial or collector road;
  - (ii) The supportive housing facility may occupy a single detached dwelling or any building converted or newly constructed for that purpose but in every case shall occupy the whole of such buildings; and,
  - (iii) To prevent a concentration of supportive housing facilities in any one area, the City shall adopt standards including a minimum distance separation between crisis care facilities, group homes or other residential care facilities.
- 4.4.1.5 At the development review or Secondary Plan stage, the planning of Business Corridor designations shall satisfactorily address the following matters:
  - (i) A system of internal roads that will minimize direct access from commercial uses to highways or arterial roads;
  - (ii) The location of ingress and egress points to highways or arterial roads;
  - (iii) The impact of the type and volume of vehicular traffic to be generated by the particular use on roadways and at intersections, and its effects on the use and operations of adjacent properties;

OP2006-43

- The location and number of on-site parking spaces for all types of vehicles and their effect on adjacent properties and the generation of stormwater runoff and its impacts on water quality and infrastructure;
- (v) The impact of large surface parking areas dominating the street edge;
- (vi) The types and locations of outside storage facilities and their effects on adjacent properties;

OP2006-43

- (vii) Opportunities for transit-supportive patterns and designs including pathways;
- (viii) The siting, massing and landscaping of development that will contribute to a unified and cohesive street edge; and,
- (ix) Accessibility for persons with disabilities.





- 4.4.1.6 Notwithstanding the Business Corridor designation on Schedule "A" of this Plan, the lands fronting the west side of Airport Road between Bovaird Drive and North Park Drive shall be permitted to be developed for the range of uses prescribed by the District Retail policies of this Plan subject to it being developed comprehensively with the abutting Bovaird Drive lands. Until such time as the applicable secondary plan for the area is updated in accordance with the designation of Schedule "A2" of this Plan, the lands at the southwest corner of Airport Road and Bovaird Drive shall be recognized as a District Retail Centre.
- 4.4.1.7 An Official Plan Amendment, including an amendment to a Secondary Plan, to permit a non-employment use on lands designated Business Corridor, shall only be considered based on a municipal comprehensive review, which shall demonstrate that:
  - i) There is a need for the conversion;
  - ii) The City will meet the employment forecasts set out in Section 2 of this Plan;
  - iii) The conversion will not adversely affect the overall viability of the employment area, and achievement of the intensification target, density targets and other policies of this Official Plan;
  - iv) There is existing or planned infrastructure to accommodate the proposed conversion;
  - v) The lands are not required over the long term for the employment purposes for which they are designated; and,
  - vi) Cross-jurisdictional issues have been considered.

For the purposes of this policy, non-employment uses include, but are not limited to: residential, retail in excess of 1,000 square metres (individual store or cluster of stores) and non-ancillary uses.

- 4.4.1.8 An amendment to a Secondary Plan on lands designated Business Corridor in the Official Plan to expand the proportion of non-employment use by more than 15% of the existing gross floor area shall only be considered where all of the following have been demonstrated to the City's satisfaction:
  - i) The change is desirable;
  - ii) The City will meet the employment forecasts set out in Section 2 of this Plan;
  - iii) The proposed change is consistent with the intent of the Business Corridor designation and does not change the planned function of the existing site;
  - iv) The proposed change will not adversely affect the overall viability of the targets and other policies of this Plan;
  - v) There is existing or planned infrastructure to accommodate the proposed change; and,

OMB Order March 15, 2013 PL080248

OP2006-43

Site specific OMB appeal by 805062 Ontario Ltd. (2550 Steeles Avenue) and 857529 Ontario Ltd. (3 Walker Drive)

### **Employment**Lands





OP2006-005



Maritime, Ontario Road

OP2006-74



Daimler Chrysler Plant

OP2006-43

Site specific OMB appeal by 805062 Ontario Ltd. (2550 Steeles Avenue) and 857529 Ontario Ltd. (3 Walker Drive)

### **Employment**

City of Brampton Official Plan 2006 September 2020 Consolidation vi) The lands are not required over the long term for the employment purposes for which they are designated.

For the purpose of this policy, non-employment uses include, but are not limited to: residential, retail in excess of 1,000 square metres (individual store or a cluster of stores), and non-ancillary uses.

4.4.1.9 Notwithstanding the Business Corridor designation on Schedule "A" of this Plan, a motor vehicle repair shop and a motor vehicle body shop is permitted on the lands at the north-west corner of Gillingham Drive and Bovaird Drive West (municipally known as 190 Bovaird Drive West) only if such motor vehicle repair and body shop is screened from a public road; minor in scale; part of a larger development or other permitted use and does not alter the role and function of the permitted development, subject to Section 2.3.1 of the Sandalwood East Secondary Plan Area 2.

#### 4.4.2 Industrial

The Industrial section of this Plan provides for the development of light to heavy industrial uses such as manufacturing, processing, repair and service, warehousing and distribution. Corporate head offices and high performance industrial uses such as research and development facilities are also permitted in the Industrial designation. The designation of non-industrial uses will be strictly controlled as they are intended to primarily provide a supporting role to the local employment base. It is recognized that employment areas accommodate a certain range of ancillary uses without negatively impacting the viability of employment lands or employment operations. Accordingly, these uses are not subject to policy 4.4.2.18. Major Retail development shall not be permitted in areas designated industrial in the Official Plan.

#### **Policies**

- 4.4.2.1 The Industrial designations identified on Schedule "A" of this Plan shall provide for the development of industrial, manufacturing, distribution, mixed industrial/commercial, commercial self-storage warehouses, data processing and related uses and limited office uses, and may also permit limited service and retail uses, open space, public and institutional use as practical and appropriate subject to the appropriate sub-designations and policies in the relevant Secondary Plan. Within the Industrial designation, areas intended for open storage and truck trailer parking shall be identified in the relevant Secondary Plan. Places of Worship shall be permitted in limited locations subject to Section 4.9.8 of this Plan.
- 4.4.2.2 The City will accommodate employment growth to 2031 in the order of 70,000 to 90,000 employment land employment jobs, which may include limited amounts of service, retail, office and institutional uses. This growth will occur on new lands designated primarily as employment land and existing vacant employment lands. Some of the employment growth may





be accommodated through the intensification of existing employment areas provided that the City-wide forecasts as outlined in.

- 4.4.2.3 Given the global shift in the manufacturing base and increasing complement in the service sector, including information and knowledge based industries, further study is required to determine the composition of employment and resulting land required to realize the City's long term economic vision. To this end, the designation of additional employment lands to accommodate the employment growth indicated in policy 4.4.2.2, will be undertaken prior to or as part of the City's five year Official Plan review and secondary planning processes.
- 4.4.2.4 Notwithstanding the foregoing, development, infilling and redevelopment for certain noise sensitive community service uses such as day care centers, nursing homes, schools, and hospitals will not be permitted within the Lester B. Pearson International Airport (LBPIA) Operating Area in accordance with the Aircraft Noise Policies in Section 4.6.15.1.
- 4.4.2.5 It is intended that, through Secondary Planning, the Industrial designation will be further refined into various sub-designations and that specific policies will be set out with respect to office, retail and service uses, and restaurant uses, along with the appropriate requirements and restrictions as follows:

uses within industrial malls;

- (i) Sub-Designations in Secondary Plans that Permit Primarily Industrial Uses:
  - (a) Office Uses:

    Ancillary office uses, corporate office uses in association with an industrial function, and industrial serving business
  - (b) Retail Uses:

    Ancillary and lin

Ancillary and limited retail and business serving uses within industrial malls. The retail uses shall be limited to those which are not engaged in the selling of food and which by their function are not accommodated within the retail hierarchy for non-industrial areas as set out in Section 4.3.2 of this Plan;

- (c) Government and Institutional Uses:
   Limited government offices and institutional uses other than Places of Worship within industrial malls;
- (d) Restaurant Uses:

  Restaurant uses may be permitted on lands designated
  Industrial in Secondary Plans subject to the following
  criteria:



Site specific OMB appeal by 805062 Ontario Ltd. (2550 Steeles Avenue) and 857529 Ontario Ltd. (3 Walker Drive)



Mandarin Restaurant

### Employment Lands



OP2006-44 Section 4.4.2.5 i (e)

**Employment** 

City of Brampton Official Plan 2006 September 2020 Consolidation  One restaurant per industrial mall with restrictions on the maximum Gross Leasable Area of the restaurant use to be set out in the respective Secondary Plan and/ or Zoning By-law.

### (e) Places of Worship Uses:

Places of Worship of up to approximately 3,000 square metres (32,230 square feet) of gross floor area shall be permitted on lands designated Industrial in the Official Plan, that are located at the edge of an employment lands area, unless it is demonstrated that there are land use conflicts with adjacent uses. Places of Worship are not intended to be located within heavy industrial areas categorized as Class III in the "Industrial Categorization Criteria" of the Ministry of the Environment (MOE). The scale, access and parking associated with the Place of Worship shall be functionally compatible with existing and planned land uses on the surrounding areas so as not to impede the operation or permitted expansion of adjacent industrial uses.

Places of Worship with a gross floor area greater than 3,000 square metres shall be permitted in an Industrial designation of the Official Plan, only if the site is located in an area intended for commercial, mixed commercial/industrial or light industrial uses, subject to amending the applicable Secondary Plan and Zoning Bylaw, in accordance with Section 4.9.8 of this Plan.

In addition to the foregoing, Places of Worship of up to approximately 5,000 sq. m. of gross floor area shall be permitted on lands intended for mixed commercial/industrial or light industrial uses, only if the site is located within approximately 500 metres from an area designated "Residential" in the Official Plan, and zoned for residential purposes.

- (ii) Sub-Designations in Secondary Plans Permitting Industrial/Business or Similar Uses:
  - (a) Office Uses:

Ancillary office uses, corporate office uses in association with an industrial function, industrial serving business uses within industrial malls, and free-standing office uses subject to a City review on the basis of criteria including, but not necessarily limited to the following:





- consideration of the estimated economic/ employment need for the area;
- potential impact on the Central Area, where appropriate;
- the proposed scale and density of the proposal, relative to the scale and density of the surrounding area, with a permitted maximum density of 0.5 FSI;
- location of site within the Industrial area, with a preference given for sites in the proximity of major roads which are, or have the potential to be, serviced by public transit; and,
- issues related to site design, including parking, outdoor storage and service areas, and landscaping.

#### (b) Retail and Service Uses:

Ancillary and limited retail and service uses, public and institutional uses, if provided for in a specific sub-designation in a Secondary Plan based on the following criteria:

- consideration of the estimated economic/ employment need for the area;
- potential impact on the Central Area where appropriate;
- the proposed scale and density of the proposal, relative to the scale and density of the surrounding area, with a maximum GLA or FSI to be set in the Secondary Plan;
- location of site within the Industrial area, with a preference given for sites in the proximity of major roads; and,
- issues related to site design, including parking, outdoor storage and service areas, and landscaping.

Notwithstanding the above noted criteria, the retail and service uses shall be limited to those which are not engaged in the selling of food and which by their function are not accommodated within the retail hierarchy for non-industrial areas as set out in Section 4.3.2 of this Plan.

### (c) Restaurant Uses:

Restaurant uses may be permitted on lands designated Industrial/ Business subject to the following criteria:

• one restaurant per industrial mall with restrictions on the maximum Gross Leasable Area of the restaurant





OP2006-44 Section 4.4.2.5 ii (d)

### **Employment**

City of Brampton Official Plan 2006 September 2020 Consolidation

- use to be set out in the respective Secondary Plan and/ or Zoning By-law;
- free-standing restaurants to be permitted in Industrial/Business or similar designations in Secondary Plans subject to locational and maximum Gross Leasable Area restrictions; and,
- restaurant campuses (3 or more restaurants developed on the same site and/ or planned as a unit) may be permitted where specifically designated in Secondary Plans, subject to an evaluation of the potential impact on the Central Area, where appropriate.

Notwithstanding the above noted restrictions on office, retail and service uses, and restaurant uses in the Industrial designations, such uses, except for more than one restaurant in an industrial mall, that is legally existing, zoned or designated in an approved Secondary Plan, as of the date of approval of this Plan, shall continue to be acknowledged as permitted uses in this Plan and shall be deemed to conform to the policies of this Industrial section.

### (d) Places of Worship Uses:

Places of Worship of up to approximately 3,000 square metres (32,230 square feet) of gross floor area shall be permitted on lands designated Industrial in the Official Plan, that are located at the edge of an employment lands area, unless it is demonstrated that there are land use conflicts with adjacent uses. Places of Worship are not intended to be located within heavy industrial areas categorized as Class III in the "Industrial Categorization Criteria" of the Ministry of the Environment (MOE). The scale, access and parking associated with the Place of Worship shall be functionally compatible with existing and planned land uses on the surrounding areas so as not to impede the operation or permitted expansion of adjacent industrial uses.

Places of Worship with a gross floor area greater than 3,000 square metres shall be permitted in an Industrial designation of the Official Plan, only if the site is located in an area intended for commercial, mixed commercial/industrial or light industrial uses, subject to amending the applicable Secondary Plan and Zoning Bylaw, in accordance with Section 4.9.8 of this Plan.

In addition to the foregoing, Places of Worship of up to approximately 5,000 sq. m. of gross floor area shall be







permitted on lands intended for mixed commercial/industrial or light industrial uses, only if the site is located within approximately 500 metres from an area designated "Residential" in the Official Plan, and zoned for residential purposes."

#### Location

- 4.4.2.6 The City shall provide land use opportunities of sufficient size to ensure an adequate supply, range and choice in terms of location, size of properties and the servicing requirements of industrial sites to accommodate anticipated growth demands in the non-retail services sector during the period of this Plan.
- 4.4.2.7 The City shall promote the development of Industrial uses in locations accessible to existing and proposed transportation terminal facilities, public transit and major components of the regional, provincial and national transportation system, including airport, road and rail facilities.

#### Secondary Plans

- 4.4.2.8 The City shall adopt Secondary Plans for both existing and undeveloped areas designated Industrial in this Plan as a guide for development and to encourage the integration of new businesses and industries with natural areas and surrounding land uses.
- 4.4.2.9 The City may establish a number of more-detailed business, commercial and industrial designations in Secondary Plans for areas designated Business Corridor and Industrial on Schedule "A" of this Plan, based upon the following:
  - (i) The varying requirements of commercial and industrial uses for road and rail access;
  - (ii) The inter-relationship of different commercial and industrial firms;
  - (iii) The need to minimize potential conflicts between different classes of land uses; and,
  - (iv) The demands for regional and municipal services.
- 4.4.2.10 The City shall encourage the development of industrial areas of sufficient size to realize long-term economies of scale in the provision of transportation facilities, public transit, physical services and utilities.







Goreway Business Park



Goreway Business Park – Kenview Blvd

- 4.4.2.11 The sub-designations in Secondary Plans that permit prestige industrial and/or commercial uses will generally indicate areas:
  - (i) That accommodate significant office, retail and service uses;
  - (ii) That generally accommodate prestige industrial uses;
  - (iii) That will be subject to site and building design standards intended to maintain attractive high quality appearances;
  - (iv) Where outdoor storage will not be permitted unless it is a limited display area for visually pleasing finished products;
  - (v) Where relatively direct access or a high degree of visibility is an integral requirement of most of the dominant uses; and,
  - (vi) Where natural features and/or man made buffers can be provided to screen the designation from other areas containing uses such as heavy industry, transportation terminals, recycling plants, and industry with outside storage.
- 4.4.2.12 The sub-designations to be used in Secondary Plans for primarily industrial uses will generally indicate areas:
  - (i) That will be dominated by typical industrial uses, and that may be further divided into different categories of industrial uses related to the relative intensity of the industrial activity and potential perimeter impacts, and varying requirements for screening of outdoor storage and truck trailer parking areas and other similar provisions in the applicable zoning by-law;
  - (ii) That may also accommodate limited retail, service, and office uses provided that they do not hinder the operation of the predominant industrial uses in accordance with Section 4.4.2.1;
  - (iii) That will be subject to site and building design standards intended to achieve high quality urban design; and,
  - (iv) Where outdoor storage and truck trailer parking areas will be permitted.
- 4.4.2.13 The City may establish restrictions in secondary plans on the location and extent of warehousing and distribution uses to minimize impacts on the proper functioning of the road network and to provide for other uses that yield greater employment or assessment.

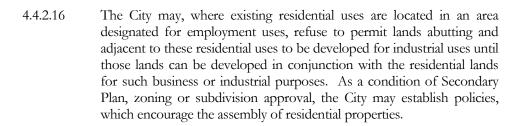
### **Employment**

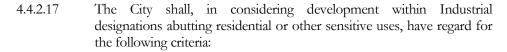


## Ow Brampton... Future

### Integration

- 4.4.2.14 The City shall, for new lands that are designated for industrial use purposes through a major or minor Official Plan Review, not permit such lands to be developed for such purposes until a Secondary Plan and a Community Block Plan have been formulated for the particular new development area by means of an amendment to this Plan.
- 4.4.2.15 In the case of industrial areas designated through a major or minor Official Plan Review, the City may require that development of such lands be phased for release through policies set out in a Secondary Plan, Community Block Plan or in accordance with any Council adopted phasing policy or strategy and the Financial and Phasing section of this Plan.





- (i) No outside storage;
- (ii) Not likely to generate air pollution, odour or excessive noise; and,
- (iii) Will meet a high standard of building design and landscaping.
- 4.4.2.18 An Official Plan Amendment to permit a non-employment use on lands designated Industrial shall only be considered based on a municipal comprehensive review which shall demonstrates that:
  - i) There is a need for the conversion;
  - ii) The City will meet the employment forecasts as set out in Section 2 of this Plan;
  - iii) The conversion will not adversely affect the overall viability of the employment area and achievement of the intensification target, density targets and other policies of this Plan;



Building to Street Relationship



The Bombay Company – Canadian Head Office & Distribution Centre (Steeles Ave & Goreway Rd)

OMB Order March 15, 2013 PL080248 Section 4.4.2.18

### Employment Lands





OMB Order March 15, 2013 PL080248 Section 4.4.2.18

> OP2006-181 Section 4.4.2.19

> OP2006-181 Section 4.4.2.20

### **Employment**

City of Brampton Official Plan 2006 September 2020 Consolidation

- iv) There is existing or planned infrastructure to accommodate the proposed conversion;
- v) The lands are not required over the long term for the employment purposes for which they are designated; and,
- vi) Cross-jurisdictional issues have been considered.

For the purposes of this policy, residential, retail in excess of 1,000 square metres (individual store or cluster of stores) and non-ancillary uses are considered non-employment uses.

- 4.4.2.19 Notwithstanding Policies 4.4.2.5 and 4.4.2.18, an amendment to a Secondary Plan to permit local office uses and ancillary uses on lands designated Industrial on Schedule A of the Official Plan shall only be considered subject to satisfying all of the following requirements:
  - (i) The property shall not exceed a site area of 0.8 hectares (2 acres);
  - (ii) The proposed development provides local office uses, at a minimum height of three storeys;
  - (iii) Retail and service commercial uses shall only be permitted where they are ancillary to the principal local office use, located within the same building, and shall not exceed 20% of the total gross floor area;
  - (iv) Residential and other sensitive land uses are not permitted;
  - (v) The lands are located on the edge of an Employment Area abutting a Residential designation as set out on Schedule A; and,
  - (vi) The lands have direct frontage on an Intensification Corridor as set out on Schedule 1.
- 4.4.2.20 In addition to satisfying the requirements of Policy 4.4.2.19, the following shall be demonstrated to the City's satisfaction:
  - (i) The change of use will not adversely affect the overall viability of the employment area and achievement of the intensification target, density targets, and any other policies of this Plan, the Region of Peel Official Plan, and the Provincial Growth Plan;
  - (ii) The lands are not required over the long term for the employment uses for which they are designated;





- (iii) The development will have a beneficial impact on the surrounding uses and the broader community by addressing a public need;
- (iv) The change of use will not adversely affect the ability of lands abutting or in proximity of the proposed development to be used or continue to be used for employment purposes over the long term; and,
- (v) A greater employment yield can be achieved with the proposed local office uses than from the employment uses for which they are designated.
- 4.4.2.21 In areas containing existing heavy industrial uses or on lands in proximity to such areas, the range of permitted uses shall be limited to avoid the introduction of additional uses which are incompatible with heavy industrial activities. Heavy industry is defined in accordance with the Ministry of Environment's D-6 Guidelines and generally refer to those characterized by large volumes of materials and products, fugitive emissions, outside storage, truck traffic etc. The City shall deny applications for the development of residential and other sensitive land uses within and adjacent to designated industrial areas if such approval would result in these industrial uses ceasing to be in compliance with all pertinent standards or would inhibit development of designated industrial lands for the purposes permitted by the Plan.

### Design

- 4.4.2.22 Through its review and approval of development applications pursuant to the *Planning Act* and in accordance with the policies of Section 4.11 Urban Design and Section 4.6 Natural Heritage and Environmental Management of this Plan, the City shall:
  - Require the approval of a Design Brief that reflects the directions set out in the City's Development Design Guidelines prior to zoning approval;
  - b) Promote an appropriate massing and conceptual design of buildings;
  - c) Endeavour to achieve satisfactory access for vehicles, public transit, cyclists and pedestrians including persons with disabilities;
  - d) Encourage the provision of safe and attractive built environments;
  - e) Encourage a high quality of landscape treatment, which reflects the needs of both the site users and passers by;



Mandarin Restaurant Front Entrance Feature – Biscayne Crescent

### **Employment**Lands





Delta Park Blvd Industrial District



County Court Blvd – Professional Offices

## **Employment**

- Promote the provision of interior walkways, stairs, elevators and escalators to which members of the public including persons with disabilities have access from streets, and open spaces;
- g) Protect and enhance the natural heritage features and functions such as wetlands and woodlands identified in subwatershed and environmental studies, and maintain, where practical, trees and hedgerows, by addressing impacts through site planning and design, and sustainable management practices to achieve an environmentally sustainable development;
- h) Encourage the projection of architectural elements such as canopies, arcades and bay windows, which enliven the street frontage and promote visual diversity;
- Encourage the majority of the site's building frontage to be located close to the street line of their frontage in order to reinforce the street edge and promote the pedestrian scale of shopping streets and public spaces. A building requiring loading door(s) shall be well removed from arterial and collector roads;
- j) Encourage increased setbacks and/or buffers where commercial areas abut low density residential zones;
- Promote site planning which minimizes the impact of parking areas as much as possible through their configuration and the use of landscaping and grading;
- l) Promote sustainable management practices and green building design standards (such as the principles of Leadership in Energy and Environmental Design (LEED)) which supports a framework for environmentally sustainable development;
- m) Implement the Flower City Strategy; and,
- n) Encourage the use of the City of Brampton Accessibility Technical Standards to promote universal design in industrial development.
- 4.4.2.23 The City shall, in assessing situations which would create an interface between industrial and residential or other sensitive land uses, give due regard to the minimization of environmental, noise, pollution and visual impacts in accordance with the Urban Design and Natural Heritage and Environmental Management sections of this Plan.
- 4.4.2.24 The City shall encourage a superior built form for development in employment areas with frontage on major roads at gateway or visually prominent locations.





#### **4.4.3** Office

Office development provides a diverse range of employment opportunities throughout the city offering differing scales of office provide alternative functions from small professional offices to large scale headquarters. Major Office, which satisfies a Regional market, will be encouraged to locate within the Central Area and near higher order transit.

Office designations provide a great opportunity for place making, which results from a concentration of uses and activities. By providing access and linkage, a strong image and identity will create centres of activity focussed around office development.

A number of Office designations on Schedule "A" of the Official Plan may presently have lower order commercial or employment uses but have the potential to transition into areas with an office concentration and, as such, should be protected for such a purpose, where appropriate.

Smaller scale offices may locate in Retail designations and Employment Areas where a critical mass of office space is not required to ensure their viability.

#### **Policies**

- 4.4.3.1 The Office designations identified on Schedule "A" of this Plan are to be developed at densities and concentrations suited to the particular area as determined in the appropriate secondary plans. The permitted uses within the Office designations include: Major Office, business, professional or administrative offices, hotels, motels, convention centres, accessory and personal service retailing, food and beverage establishments, compatible recreation, public and institutional and convenience retail uses and business support activities. Limited multiple residential uses may be permitted subject to compatibility with adjacent land uses.
- 4.4.3.2 Major Offices are encouraged to locate in Office designations, as well as the Central Area. Major Offices are also encouraged to locate in Regional Retail, Industrial and Business Corridor designations that are within Mobility Hubs and Intensification Corridors shown on Schedule 1.
- 4.4.3.3 Notwithstanding the foregoing, development, infilling and redevelopment for residential and certain noise sensitive institutional uses such as day care centres, nursing homes, schools and hospitals are prohibited in the Lester B. Pearson International Airport (LBPIA) Operating Area in accordance with the Aircraft Noise Policies in Section 4.6.15.1.

OMB Decision October 3, 2014 PL120151



County Court Blvd – Professional Offices

Site specific OMB appeal by 805062 Ontario Ltd. (2550 Steeles Avenue) and 857529 Ontario Ltd. (3 Walker Drive)

## Employment Lands







Live-work Opportunities



A. Grenville & William Davis Court House



Hollow Blvd – Professional Offices

## **Employment**

- 4.4.3.4 The City shall require that office buildings be developed at a scale that minimizes the impact on surrounding natural areas and land uses while providing for an orderly integration of land uses.
- 4.4.3.5 The City may permit the development of limited residential uses in combination with commercial uses, or live-work opportunities, within the Office designations to the extent designated in the secondary plan subject to the following considerations:
  - (i) Amenity space is provided exclusively for the residential component and is functionally separated from public areas associated with the commercial component;
  - (ii) Any audio, visual, or pollution effects that emanate from the commercial component which may adversely affect the residential component be minimized; and,
  - (iii) Site planning and building design will be based upon street related retail and other grade level uses to create strong pedestrian activity zones and active city streetscapes. The majority of store frontages should face and be accessed from street sidewalks.
- 4.4.3.6 The City shall encourage office development to be designed to facilitate pedestrian access, and develop at a scale that maximizes the use of existing and planned road networks and transit systems in accordance with the Transportation policies of this Plan and to the extent specified in the appropriate Secondary Plan, consistent with the prescribed functional role of the particular office area.
- 4.4.3.7 The Office designations identified on Schedule "A" of this Plan are to be referred to as:
  - (i) The Mississauga Road Corridor in the Bram West Secondary Plan;
  - (ii) Bramalea South Gateway;
  - (iii) South Fletcher's Courthouse Area; and,
  - (iv) Bram East.



- 4.4.3.8 An Official Plan Amendment to permit a non-employment use on land designated Major Office shall only be considered based on a municipal comprehensive review which shall demonstrate that:
  - (i) There is a need for the conversion;
  - (ii) The City will meet the employment forecasts set out in Section 2.0 of this Plan;
  - (iii) The conversion will not adversely affect the overall viability of the employment area, and achievement of the intensification target and density targets and other policies of this plan;
  - (iv) There is existing or planned infrastructure to accommodate the proposed conversion;
  - (v) The lands are not required over the long term for the employment purposes for which they are designated; and,
  - (vi) Cross-jurisdictional issues have been considered.

For the purposes of this policy, residential, retail in excess of 1,000 square metres (individual store or a cluster of stores) and non ancillary uses are considered non-employment uses.

- 4.4.3.9 Through its review and approval of development applications within the Office designations pursuant to the *Planning Act* and in accordance with the policies of Section 4.11 Urban Design and Section 4.6 Natural Heritage and Environmental Management of this Plan, the City shall:
  - Require the approval of a Design Brief prior to zoning approval that indicates the ways in which the proposal reflects and responds to the direction set out in the City's Development Design Guidelines;
  - (ii) Promote an appropriate massing and conceptual design of buildings;
  - (iii) Endeavour to achieve satisfactory access for vehicles, public transit, cyclists and pedestrians including persons with disabilities;
  - (iv) Encourage the provision of safe and attractive built environments;
  - (v) Encourage a high quality of landscape treatment, which reflects the needs of both the site users and passers-by;
  - (vi) Promote the provision of interior walkways, stairs, elevators and escalators to which members of the public including persons with disabilities have access from streets, and open spaces;

OP2006-43 Section 4.4.3.8

Site specific OMB appeal by 805062 Ontario Ltd. (2550 Steeles Avenue) and 857529 Ontario Ltd. (3 Walker Drive)

Employment Lands



- (vii) Protect and enhance the natural heritage features and functions such as wetlands and woodlands identified in subwatershed and environmental studies, and maintain, where practical, trees and hedgerows, by addressing impacts through site planning and design, and sustainable management practices to achieve an environmentally sustainable development;
- (viii) Encourage the projection of architectural elements such as canopies, arcades and bay windows, which enliven or animate the street frontage and promote visual diversity;
- (ix) Encourage the majority of the site's building frontage to be located close to the street line of their frontage in order to reinforce the street edge and promote the pedestrian scale of shopping streets and public spaces, where appropriate. Loading door(s) shall be well removed from arterial and collector roads;
- (x) Encourage increased setbacks and/or buffers where commercial areas abut low density residential zones;
- (xi) Promote site planning which minimizes the impact of parking areas and service areas as much as possible through their configuration and the use of landscaping and grading;
- (xii) Specify qualities and features of an office development that can be required as a condition of development approval;
- (xiii) Promote sustainable management practices and green building design standards (such as the principles of Leadership in Energy and Environmental Design (LEED)) which supports a framework for environmentally sustainable development;
- (xiv) Implement the Flower City Strategy; and,
- (xv) Encourage the use of the City of Brampton Accessibility Technical Standards to promote universal design in office development.

### 4.4.4 The Mississauga Road Corridor (Bram West)

The Mississauga Road Corridor Office Centre in the Bram West Secondary Plan, with access and visibility to Highway 407, has the locational and public infrastructure attributes to attract significant development including corporate head offices, and high performance employment uses such as research and development facilities.

The development of Bram West as a major office area is predicated on the results of the Bram West Review, which states that this area has a well-developed transportation network, excellent accessibility to Lester B. Pearson International







Airport and proximity to major markets in the United States via the Provincial highway system.

Bram West shall be developed and reinforced as the major office activity area for the City of Brampton outside the Central Area and Urban Growth Centre and is planned to permit the highest densities for office development.

#### **Policies**

- 4.4.4.1 The Mississauga Road Corridor Office Centre in Bram West is planned to attract the following uses between Highway 407 and Steeles Avenue West and will be based on a high standard of urban design in accordance with the Urban Design Section of this Plan:
  - (i) Office and research and development uses;
  - (ii) Limited high performance prestige industrial uses;
  - (iii) Hotels, and conference/convention centres; and,
  - (iv) Limited accessory retail and service commercial uses that provide support to the adjacent employment areas.
- 4.4.4.2 The primary function of the Mississauga Road Corridor Office Centre will be protected and enhanced by:
  - (i) Preventing the intrusion of residential uses and other noncomplementary lower order industrial uses; and,
  - (ii) Prescribing specific urban design policies, including requirements for high-quality architecture, streetscape and landscape treatments as well as appropriate massing in order to provide a sense of arrival and destination.
- 4.4.4.3 Council may impose conditions of development approval that require proponents to physically or financially contribute to the development of gateway features along the Mississauga Road Corridor.
- 4.4.4.4 The ultimate development form of the Mississauga Road Corridor including the type, location, and interrelationship of land uses, shall be prescribed by the Secondary Plan for the area.
- 4.4.4.5 The City shall interpret the land use designations in the Bram West Secondary Plan as identified on Schedule "A" as permitting the development of major office uses at appropriate locations along with accessory retail and personal service, hotels and business support services. Limited high performance prestige industrial uses that are compatible with





Loblaws HQ - Mississauga Rd & Hwy 407 (Bram West)

## **Employment Lands**





Bramalea GO Station



Provincial Offences Courthouse

## **Employment**

City of Brampton Official Plan 2006 September 2020 Consolidation a major gateway function are permitted on a limited basis subject to being developed with superior urban design features.

4.4.4.6 The City shall require proposals to expand or add to the Mississauga Road Corridor to be the subject of an Official Plan Amendment. The City may require applicants to submit supporting documentation indicating the economic, financial, environmental, physical and transportation impact of a proposed development.

### 4.4.5 Bramalea South Gateway

The Bramalea South Gateway Office Centre is located at the intersection of Steeles Avenue East and Bramalea Road. This area is recognized as an urban gateway to the City of Brampton from the south. The development of this area for significant concentrations of office buildings is based on the planned expansion of the Bramalea GO Station to include all day, two-way train services; excellent accessibility to Highway 407 and its interchange with Bramalea Road, and the functional integration of public transit facilities as detailed in the Transportation policies of this Plan. This area will continue to permit additional employment uses which are still compatible with the surrounding area, in order to permit transition from industrial to limited commercial/retail and office development over time. No residential development shall be permitted within the boundaries of the Bramalea South Gateway Office Centre.

### **Policies**

- 4.4.5.1 This area currently has a mix of employment uses, but has the potential to transform into an office centre over time to attract the following uses:
  - (i) Higher order office and service uses;
  - (ii) Offices and local serving commercial; and,
  - (iii) Additional employment uses compatible with the surrounding employment precinct.

### 4.4.6 South Fletcher's Courthouse Area

The South Fletcher's Courthouse Area Office Centre is located in the general vicinity of Highway 10 between Steeles Avenue and Highway 407, focused on the intersection of County Court Boulevard and Highway 10. This area contains a significant number of institutional buildings such as the Provincial Offences Office, the A. Grenville & William Davis Courthouse, and Peel Regional Police Headquarters, in addition to a number of office buildings. The South Fletcher's Courthouse Area is expected to continue to develop as an important office area providing a mix of uses including retail, institutional and residential.







#### **Policies**

- 4.4.6.1 The South Fletcher's Courthouse Area Office Centre has developed into a mixed-use office centre and shall be protected from lower order and incompatible uses by prohibiting:
  - (i) Motor vehicle body shops, repair shops, and sales;
  - (ii) The development or expansion of service stations or gas bars; and,
  - (iii) Residential uses fronting on arterial roads.



Grenville & William Davis Courthouse

#### 4.4.7 Bram East

The Bram East Office Centre comprises the area centered around Queen Street East and bounded by Ebenezer Road, Claireville Conservation Area and Highway 50, and shall form the gateway to the City of Brampton from the east. Specific urban design policies are required to maintain this gateway, including a requirement for high-quality architectural design and landscape treatment as well as appropriate massing in order to maintain the planned "gateway" effect. The designation will permit both office uses and complementary retail and service uses. The Bram East Office Centre shall be designated a secondary plan to provide a minimum space requirement of 100,000 square feet of office development, directed to prominent intersections along Queen Street East.

### **Policies**

- 4.4.7.1 The Bram East area has good potential to develop into a mixed-use office centre over time and accordingly, the following uses will be encouraged:
  - Higher order office and service uses;
  - Offices and local serving commercial; and,
  - Additional employment uses compatible with the surrounding residential neighbourhood.

## **Employment Lands**



OP2006-43 Section 4.4.8

Site specific OMB appeal by 805062 Ontario Ltd. (2550 Steeles Avenue) and 857529 Ontario Ltd. (3 Walker Drive)

### 4.4.8 Green Business/Eco-Business

The economy is an important component of sustainability as social, culture and the environment. The sustainability planning approach is aimed at promoting green business activities that are financially and environmentally sustainable.

Brampton will continue to take a leadership role in promoting green business including the undertaking of a green economic development strategy. The City also participates in the Pilot Partners in Project Green Pearson Eco-Business Zone Initiative. The project is spearheaded by the Greater Toronto Airport Authority (GTAA) and the Toronto and Region Conservation Authority (TRCA). It generally covers the industrial and business land surrounding Toronto Pearson International Airport, including those lands in the Avondale/Bramalea West/Brampton East/ Steeles Industrial area in Brampton.

The City will promote the objectives of the Pearson Eco-Business Zone Model throughout the City to achieve the following key objectives:

- Build general awareness and capacity for eco-business and ecodevelopment throughout the business community;
- Encourage collaborative green business projects and programs that create triple-bottom-line benefits for all involved; and
- Build municipal capacity and support for eco-economic development in the City's employment area.

## **Employment**







#### 4.5 TRANSPORTATION

Movement of people and goods by various modes is one of the most important aspects of life in Brampton. A significant proportion of our daily lives is spent travelling from our homes to our places of work, to our schools, and to our recreation and social activities.

The dominance of roads and our reliance on private automobile as the primary means of transportation is not sustainable as it creates a major drain on our time and resources. We are simply running out of the space required to provide an ever-increasing number of lane-kilometres of additional roads within our built-up areas to accommodate the ever increasing per capita trip rates. Roads also create environmental impacts with regard to the impervious surfaces and the treatment of stormwater runoff, air and noise pollution, and their location with respect to the conservation of natural heritage features, functions and linkages.

There has been significant growth in the number of vehicles and trips due to population and employment growth and increased travel demands. Although the automobile enables greater mobility, there is increasing awareness that our dependency on the automobile is affecting human health and the environment. Increasing travel times, trip lengths, parking demand, congestion, increased fuel consumption and the high costs of transportation infrastructure are all matters for serious consideration. In addition, there is an ongoing concern with vehicular emissions contributing to air pollution and the creation of greenhouse gases that are associated with global climate changes and impacts to the ecological health of the natural heritage system.

In order to provide for more sustainable transportation practices in the future, Brampton must find ways and design policies to assist in reducing the number and length of automobile trips, by accommodating and encouraging increased transit ridership, by encouraging active transportation such as cycling and walking, by increasing car occupancy (i.e. carrying passengers, carpooling, etc.). This Plan endeavours to increase the modal share of transit and alternative modes by improving the features - passenger and pedestrian amenities, routes, operating speeds, interregional connections, multi-use paths - that make transit and other transportation alternatives convenient, attractive and reliable. Streets will be designed to be complete streets; their design and operation will provide for the needs of all users, including pedestrians, bicyclists and transit passengers of all ages and abilities, as well as trucks, buses and automobiles. In particular, the physical design of road and traffic signal systems needs to assign greater priority to accommodating the efficient movement of transit vehicles. However, a major shift from automobiles to transit use and active transportation also requires senior government funding of transit, together with proportional reductions in the many hidden subsidies for roads that promote automobile use.

The high proportion of truck based goods movement also places a burden on our roads and financial resources and further contributes to increased emissions and

### OP2006-43 Section 4.5



View of Highway 410



Brampton Transit





reduced air quality. Efforts to shift more goods movement towards rail transportation is one measure that would help reduce truck trips. At the same time we must ensure that practical cost effective methods exist to efficiently move goods into and out of our industrial areas so that our businesses remain competitive. Given this objective, we must substantially rely on the Province or Federal Government to significantly shift the balance of cost/flexibility in the direction of rail. Nevertheless, trucks will continue to play a dominant role in goods movement, given Brampton's strategic location in the North American goods movement network and this Plan and other policies of the City should ensure that trucks have access to an efficient network of arterial roads.

All motorized modes of transportation using our road network, particularly trucks and automobiles, have impacts in terms of congestion, noise and pollution on residential, industrial, retail and other urban uses. The policies of this Plan will assist in avoiding or mitigating these negative impacts, recognizing that a high level of transportation activity is an inevitable part of a vibrant, healthy and growing community.

Overall, the City is committed to delivering and maintaining an efficient transportation system, consistent with the City's 'Six Pillars' Strategic Plan to promote a "Modern Transportation System". The plan envisages the harmonious integration of all modes and elements of transportation with a long-term vision to provide a "Balanced Transportation System" that is accessible to all members of the Brampton community including persons with disabilities.

The Strategic Plan sets out the following goal:

"To provide a safe, convenient, economical, efficient, sustainable and energy conserving Transportation System for the movement of people and goods which supports the Official Plan land use designations and encourages the appropriate development of the City Centre, the Central Commercial Corridor and other activity centres, while protecting established neighbourhoods, and promoting orderly growth."

The transportation policies in this Plan reflect the intricate relationship between transportation, land use, the environment and physical form. The Plan promotes the balanced approach and advocates for necessary improvements to the transportation system (including the pathways network) and stresses the importance of establishing a greater role for public transit and active transportation, such as walking and cycling and encouraging transit-supportive development. The Provincial Transit-Supportive Land Use Planning Guidelines are referenced in formulating objectives and policies aimed at improving transit service. In addition to the envisioned improvements in the road network and public transit, the Plan emphasizes the need to optimize the available existing transportation facilities. The Plan also promotes a multi-modal transportation system that is accessible to all, including persons with disabilities.







### **Objectives**

The broad objectives for developing the transportation system policies are:

- a) To develop a balanced, integrated and accessible multi-modal transportation system which provides for the safe, economic and efficient movement of people, including persons with disabilities, as well as goods and services;
- b) To ensure the provision of adequate and accessible road, transit, pedestrian and bicycle links within Brampton and between Brampton and adjacent municipalities;
- To promote the development of an efficient transportation system and land use patterns that foster strong live-work relationships and encourage greater use of public transit;
- d) To promote a high standard of environmental management and aesthetic quality in the routing, design and construction of transportation and associated structures, including green infrastructure and stormwater management practises in the right-of-way of new and retrofitted existing roads; and,
- e) To work cooperatively with the Region of Peel, neighbouring municipalities and other regional municipalities, the Province and its agencies (e.g. Metrolinx) to develop an integrated transportation plan.

OP2006-43 Objectives b), c), d), e)

### 4.5.1 Transportation System

The transportation system in Brampton consists of the existing and proposed road network, transit, cycling and pedestrian pathways, trucking, rail and air facilities. The transportation system plays a major role in shaping the form, character and growth of the city. There is a strong interaction between the availability of adequate transportation facilities, and decisions about the direction of growth and the uses of land along with their spatial distribution and density of development.

The formulation of an effective transportation system plan involves various authorities with a variety of jurisdictions. The Federal Government is responsible for rail facilities, the Province has jurisdiction over Provincial Highways and Metrolinx, created as a Crown Corporation of the Province in 2006, to champion, develop and implement an integrated multi-modal transportation system (including GO Transit) for the GTHA that enhances prosperity, sustainability and quality of life and also oversees the Smart Commute initiative, the Region of Peel is

OP2006-43 Section 4.5.1







Access to Public Transit

responsible for Regional roads and the City of Brampton is responsible for the local road infrastructure and municipal public transit. The City recognizes the need for partnership, consultation, coordination and cooperation between various levels of government and appropriate agencies and stakeholders to achieve the envisioned efficient transportation system.

The transportation system and related policies of the Plan are designed to achieve the broad objective of delivering and maintaining a balanced transportation system that is accessible to all members of the Brampton community, including persons with disabilities. The various aspects of the transportation system are addressed in the following sections:

- (i) **Road Network** (section 4.5.2) dealing with the hierarchy and function of roads, right-of-way widths, road planning, traffic circulation and transportation system in order to enhance the overall efficiency of the road network;
- (ii) Transportation Demand Management (TDM) and Transportation System Management (TSM) Measures (section 4.5.3) dealing with policies to enhance the capacity of the existing transportation system and optimize transportation network efficiency by preparing TDM and TSM strategies;
- (iii) **Public Transit** (section 4.5.4) dealing with policies to improve service and increase use of transit by addressing supportive land use policies, a hierarchy of transit services, the rationalisation of the overall route network, transit priority measures, interrelationships with urban form and land use (i.e. Transit Orientated Development), and the overall planning of local and interregional transit services;
- (iv) **Parking Management** (section 4.5.5) dealing with policies to locate, quantify and cost parking supply to ensure appropriate provision and accessibility of parking areas facilitating efficient functioning of the transportation system in keeping with the transit objectives of the Plan;
- (v) Pathways System (section 4.5.6) dealing with incorporating policies to encourage active transportation (cycling, walking and other modes) by developing a comprehensive pathway network in conjunction with the 'PathWays Master Plan', that will accommodate work, recreational and other trips, while addressing issues of accessibility including accessibility for persons of disabilities, safety, aesthetics, community involvement and public awareness;
- (vi) **Trucking and Goods Movement** (section 4.5.7) dealing with policies to develop goods movement strategies in consultation with the goods movement industry and other levels of government to provide a safe and efficient multi-modal goods movement network







- with effective inter modal connections, while addressing the need to protect residential communities from associated adverse impacts
- (vii) **Railways** (section 4.5.8) dealing with policies to provide adequate, accessible, and safe rail facilities, and particularly the need for the grade separation of railway mainlines at urban roads where feasible;
- (viii) **Airport** (section 4.4.9) recognizing the importance of the Lester B. Pearson International Airport as a major transportation facility and setting out policies supporting the integration of the Airport with other modes of travel and encouraging the provision of reliable, efficient and accessible transit services between the City and the Airport;
- (ix) Adverse Impacts (section 4.5.10) dealing with policies to mitigate any potential adverse impacts associated with transportation facilities as well as the movement of dangerous goods;
- (x) **Implementation and Monitoring** (section 4.5.11) dealing with policies proposing to set out the comprehensive implementation strategy to ensure that the transportation objectives of the Plan are met and the functional efficiency of the transportation system is reviewed and monitored on a regular basis.

#### **Policies**

- 4.5.1.1 The City shall undertake to deliver a balanced transportation system that includes for roads, transit, highway linkages, rail, pathways and other major transportation facilities that are accessible to all members of the Brampton community including persons with disabilities. A comprehensive set of initiatives and programs will be created to support each of the strategic elements to provide a comprehensive transportation system that contributes to Brampton's economic vitality that promotes a sustainable and healthy future.
- 4.5.1.2 The City shall endeavour to achieve a balanced transportation system as identified on Schedules "B", "B1", "C" and "C1" by obtaining sufficient direct funding or expanded revenue sources from senior levels of government that will enable the City and other transit agencies to implement the transit system identified in the aforementioned Schedules.
- 4.5.1.3 The City shall, in co-operation with senior levels of government and other agencies, undertake or participate in comprehensive transportation studies as required to determine and refine transportation facility requirements, designate and protect corridors and areas required for future transportation facilities and encourage



Pearson Airport – Terminal 3 Building

## Transportation



others such as the Region and the Province to identify and protect for future facilities.

- 4.5.1.4 The City shall, in the planning and construction of transportation facilities in Brampton, promote a high degree of intra-regional and inter-regional accessibility, particularly with respect to supporting public transit linkages between the urbanized parts of Brampton and the urbanized parts of the Cities of Mississauga, Toronto and Vaughan, the Town of Caledon and Lester B. Pearson International Airport.
- 4.5.1.5 The City shall, on a regular basis, monitor the efficiency and effectiveness of all major elements of the transportation system including the road facilities, local and regional transit services, commuter rail system, pathways system and parking. Additionally, the City shall undertake the long term monitoring of the environmental impacts of the various elements of the transportation system to determine the need for remedial measures.
- 4.5.1.6 The City shall, where appropriate, designate certain roads or sections of roads with attractive natural or manmade scenic views or vistas as Scenic Drives, and may regulate adjacent land uses, environmental treatment and management, landscaping and roadside structures in accordance with Section 4.11 Urban Design and Section 4.6 Natural Heritage and Environmental Management of this Plan.
- 4.5.1.7 The City shall undertake new road construction and road improvements and widening with regard to environmental health, including conserving natural heritage features and linkages, and avoiding, minimizing and mitigating impacts to natural areas and functions.
- 4.5.1.8 The City shall undertake new road construction and road improvements and widening with regard to human health by incorporating opportunities for active transportation including cycling and walking.
- 4.5.1.9 The City shall, in the planning and construction of all elements of the transportation system, ensure consistency with the policies in Section 4.6 Natural Heritage and Environmental Management and Section 4.11 Urban Design of this Plan as well as the City of Brampton Accessibility Technical Standards.





#### 4.5.2 ROAD NETWORK

The road network within Brampton consists of city roads, regional roads and provincial highways. This road network must respond to and accommodate changing urban development patterns and travel demands. The role and function of each element of the road network should be clearly defined within an effective road classification system to support the provision of an efficient, safe and accessible road network with adequate capacity and properly designed to move both people and goods.

The road network in Brampton has been planned taking into account the anticipated evolution of the network from the present condition to the Plan horizon of 2031. In order to achieve and maintain the integrity of the major road network as shown in Schedule "B", the City has to overcome many challenges including the crossing of Credit River Valley, deficiencies in the linkages at the west branch of the Humber and at the municipal boundary on the eastern side of the City, and Provincial delays in moving forward with major highway initiatives to keep pace with the City's development and travel demands. Additionally, railway lines also pose obstacles to well-integrated road linkages and need to be appropriately grade separated.

### **Objectives**

It is the objective of the City to adopt a road network plan based on a clear functional hierarchy of roads, including freeways, arterials, collectors and local roads in a pattern that:

- a) Accommodates inter-regional vehicular traffic without causing disruption to local traffic;
- b) Facilitates the safe, efficient and convenient movement of all modes on roads within the City;
- c) Protects residential neighbourhoods from high volume of vehicular through traffic;
- Avoids, minimizes or appropriately mitigates adverse environmental impacts on natural heritage hazards and features including, functions and linkages and shall incorporate stormwater management measures and green infrastructure as appropriate;
- e) Facilitates the establishment of efficient and well-integrated public transit routes that are accessible to all members of the Brampton community including persons with disabilities;
- f) Provides alternative route choices to reduce through traffic in the Business Corridors;

OP2006-43 Section 4.5.2





- g) Encourages the use of alternate modes of travel including cycling, walking and other forms of active transportation; and,
- h) Promotes the use of innovative technologies and transportation demand management measures to enhance mobility and optimize the functioning of the road network.

#### **Policies**

4.5.2.1 The proposed road network component of the City's overall transportation system plan is based on a number of assumptions. The transportation infrastructure and timing assumptions set out below do not necessarily imply a current commitment by other jurisdictions to provide such infrastructure or to do so within the referenced timeframe, but only that the adequacy of the overall future combined transportation network serving Brampton is dependent on such infrastructure. The City will be encouraging the responsible jurisdictions to provide such infrastructure when required.

### The road network plan assumptions are as follows:

- (i) Inter-regional travel demands will be generally accommodated on the Provincial highway system.
- (ii) Highways and interchanges within the City limits will be designed and constructed appropriately.
- (iii) Highways within the City limits will be designed and constructed to provide sufficient local road crossings to allow for traffic movement across the freeways.
- (iv) Widening of Regional roads will be planned, designed and constructed in accordance with the results of regular needs analyses and established road planning practices.
- (v) The extension of Provincial Highway 410 will be constructed as a 4-lane facility from Bovaird Drive to Highway 10 north of Snelgrove by late 2009 and the corridor reserved—will be protected for further widening to 6 lanes to Mayfield Road in the future.
- (vi) The widening of Highway 410 from Bovaird Drive to the south City limits to an 8-lane facility is anticipated to be required by 2011.

Appealed to the OMB (Ivy Manor/Destoria, Lorwood Holdings Inc., 1212949 Ontario Inc.) Section 4.5.2.1



Highway 410

## Transportation

Appealed to the OMB

(Ivy Manor/Destoria,

Inc., 1212949 Ontario

Holdings

Lorwood

Section 4.5.2.1

Inc.)



(vii) The extension of Provincial Highway 427 to an interim terminus south of the Green Belt in the vicinity of Brampton's northern boundary is anticipated to be required by 2011,

- (viii) Highway 407 will be widened to an 8 lane facility between Highway 427 and its junction with Highway 401 by 2011. A new Interchange at 407 will be planned and constructed in conjunction with the implementation of the Bramwest Parkway facility near the western edge of the City.
- (ix) Further network planning and corridor protection for a North-South Transportation Corridor in the vicinity of the Peel-Halton boundary or for alternative transportation infrastructure that will address the same needs, and for a related Bram West Parkway will proceed as soon as possible to allow this high order transportation facility to be constructed from Highway 401 or Highway 407 to the vicinity of Bovaird Drive by 2021, and subsequently to Mayfield Road by 2031, as conceptually indicated on Schedule "B".
- (x) Support and work with the Province, Region of Peel and other GTA and Golden Horseshoe municipalities in planning and implementing the long-term higher order roadway and transit improvements identified in the Provincial Growth Plan, including the GTA West Transportation Corridor.
- (xi) Road improvements and widening will be undertaken in accordance with the *Environment Assessment Act* for all those roads and links under various jurisdictions proposed to achieve the Major Road Network presented in Schedule "B".
- (xii) The transit strategy and all other key elements of the overall transportation system addressed in this section will be appropriately funded by senior governments and implemented in the time frames required.

## Road Functional Plan

- 4.5.2.2 The City shall ensure that road facilities function in accordance with the following general guidelines and classifications:
  - (i) Provincial highways are to be planned, designed, constructed and designated to accommodate high volumes of long distance and inter-regional road and transit traffic travelling at high speeds. Interchanges with other roadways will be grade separated with full access control to the abutting land uses. Direct access to a



Highway 407

## Transportation

OP2006-43





High Occupancy Vehicle Lanes

Provincially controlled access highway will not be permitted, and all development located adjacent to a Provincial highway will require approval from the Ministry of Transportation.

Major arterials under the jurisdiction of either the Region of Peel or the City are to be planned, designed, constructed and designated to carry medium to high volumes of medium distance intra-regional traffic at medium speeds and to serve traffic flows between the principal areas of traffic generation, as well as traffic to or from freeways. Provision will be made for transit service through High Occupancy Vehicle (HOV) lanes, dedicated transit lanes, or other transit priority measures, where appropriate. The arterials will be designed with a high degree of access control to the abutting properties. Arterial roads should be continuous and able to accommodate direct transit routes and transit priority measures with appropriate street furniture including sidewalks where appropriate. Provision for High Occupancy Vehicle (HOV) lanes, dedicated transit lane, or other transit priority measures to facilitate transit operations will be included in the design of new arterial roads, and considered, where appropriate, on existing arterial roads.

- (iii) Minor arterials are to be planned, designed, constructed and designated as continuous roadways that connect with and support the major arterial road system, carrying moderate volumes of medium distance intra-municipal traffic at medium speeds and may include as appropriate, HOV lanes, dedicated transit lanes, or other transit priority measures with appropriate supporting street furniture including sidewalks. Direct vehicle access to abutting properties is to be limited where practical alternatives exist so as not to interfere with the primary minor arterial street function of moving through traffic.
- (iv) <u>Collectors</u> are to be planned, designed, constructed and designated to accommodate moderate volumes of short to medium distance traffic travelling at moderate speeds between residential or business and employment areas, or to and from the arterial system, including transit services. Through traffic will generally be discouraged from using these roadways. Direct access from abutting residential properties will not be permitted near intersections with arterials, and will be appropriately managed elsewhere along residential sections of collector roads. Direct access from abutting industrial and commercial properties will be permitted.
- (v) <u>Urban Collectors</u> are to be planned, designed, designated and constructed with wider asphalt to accommodate on-street bicycle lanes and/or on-street parking for moderate traffic volumes to and from arterial roads, over short to medium distance travelling at moderate speeds between residential or business and employment areas. Transit service may be encouraged depending on adjacent land

OP2006-136 Section 4.5.2.2 (v)

## Transportation





uses, and multi-modal networks. Through traffic will generally be discouraged from using these roadways. Direct access from abutting industrial, retail/commercial properties will be encouraged, except near intersections with arterials, and will be appropriately managed along other sections of urban collectors. Pedestrian facilities are to be encouraged to facilitate access to active transportation networks and transit facilities.

(vi) <u>Local</u> roadways are to be planned, designed, constructed and designated to accommodate low to moderate volumes of traffic travelling at low speeds between neighbourhoods, between points of origin and the collector road system. Through traffic will be discouraged from using such local roadways. Direct vehicle access from abutting properties will be permitted. Additional differentiation between categories of local and collector roadways and in the standards pertaining to them may be specified as appropriate in Secondary Plans or in subdivision design standards.

4.5.2.3

- (i) The City shall interpret the functional road classification and associated guidelines of the preceding policy with due regard to the appropriate network role of various roadways in accordance with adjacent land use designations. In order to achieve an effective road functional plan, the City shall encourage innovative road cross-section designs supporting pedestrian and transit supportive land use development.
- (ii) Within the Central Area, it is the intent of this Plan to promote the shared use of Major and Minor Arterials and Collector Roads by transit, active transportation modes, pedestrians and automobiles and establish complete streets. To implement this intent, improvements to Major and Minor Arterials and Collector Roads that have the effect of improving the pedestrian environment will be encouraged and prioritized and every effort will be made to accommodate all modes of travel within the municipal right-ofway.

PL121100 December 4, 2015

4.5.2.4 The desired major road network, consisting of Provincial highways, major arterials (both Regional and City), minor arterials and the most significant collectors in accordance with the classifications of the preceding policy is indicated on Schedule "B". Based on the adopted road hierarchy, the classification of some road links may require changes over the 20-25 year horizon. The Environmental Assessment approved alignment for the extension of Highway 410 is illustrated on Schedule "B". The Corridor Protection Areas for Highway 427 and arterial network and potential future North-South Transportation Corridors are schematically illustrated on Schedule "B". The more

Appealed to the OMB (Ivy Manor/Destoria, Lorwood Holdings Inc., 1212949 Ontario Inc.)
Section 4.5.2.4

## Transportation





Appealed to the OMB (Ivy Manor/Destoria, Lorwood Holdings Inc., 1212949 Ontario Inc.)
Section 4.5.2.4

minor collector roads and significant local roads will generally be shown in Secondary Plans. The remainder of the minor road network will be planned as part of the subdivision design process.

Accordingly, the indications of minor collector or local roads on the base maps for Schedules "B" and "B1" are for orientation purposes only and such indications do not constitute designations of such roads in this Plan, and therefore no amendments to this Plan are required in the event that the location of any such road is changed. Similarly, the identifications of Regional roads on Schedule "B" are for convenience only, and these do not constitute Official Plan designations in this Plan, and consequently, any addition or removal of such Regional roads from Schedule "B" to reflect designation changes in the Regional Official Plan can be made to the schedules of this Plan without an Official Plan amendment.

### Rights-Of-Way

- 4.5.2.5 The required minimum right-of-way widths for the designated major road network for the City of Brampton are shown on Schedule "B1". Right-of-way width requirements for the minor road network will typically be less than 30 metres depending on the specific function of a roadway pursuant to Secondary Plan policies or subdivision design standards.
  - 4.5.2.5.1 Notwithstanding the collector road right-of-way width shown on Schedule B1, the right-of-way width for the collector road in the Secondary Plan Area 29 b) may be less than the 26 metres, subject to an approved alternative road standard that will accommodate the creation of a sustainable and healthy community.
- 4.5.2.6 The City shall, in conjunction with the Regional Municipality of Peel, endeavour to reserve or obtain the necessary Right-of-way shown on Schedule "B1" through subdivision, land severance, site plan control or agreements, or by gift, bequeathment or purchase or through expropriation where necessary and feasible.
- 4.5.2.7 The City shall interpret the required right-of-way widths shown on Schedule "B1" to denote only the basic requirement for the section of the road. Additional rights-of-way may be required at intersections to provide for exclusive turning lanes, daylight triangles and other special treatments to accommodate the optimum road/intersection geometric design. There may also be additional requirements for rights-of-way to provide lands for environmental considerations, the construction of bridges, overpasses, earth filled ramps, grade separations, depressed sections of roads, pathways and transit priority measures including reserve bus lanes or bus rapid transit lanes. Any such additional right-of-way requirements shall be determined at the time of the design





of the road facilities and will become part of the total required right-of-way.

- 4.5.2.8 The City shall require the conveyance of property for appropriate daylighting triangles and corner rounding on existing roads at such times as the property is to be developed or redeveloped as a condition of site plan approval, consent or subdivision approval, in accordance with City standards based on the functional classifications of the intersecting roadways.
- 4.5.2.9 Development proposals shall conform to the City of Brampton's standard requirements for right-of-way design. Operational and maintenance implications and costs must be identified and mitigated as part of a comprehensive block plan process. The City may accept reduced right-of-way proposals that will be reviewed on a site-specific basis provided that it is demonstrated that the proposed design standards are desirable and in keeping with the City's overall design objectives for the relevant community and mitigate any impact resulting from the reduced right-of-way. The City will be responsible for the development of standard road cross-sections that it will review, from time to time or as necessary, to ensure responsiveness to development trends.
- 4.5.2.10 From a streetscape perspective, the City may require additional road right-of-way to accommodate improvements like medians, double-row planted street trees and civic design considerations.
- 4.5.2.11 The City will require specific arrangements through secondary plans, block plans and cost share agreements, to the City's satisfaction, to ensure that the right-of-ways and road widenings to accommodate the construction or widening of arterial, collector and other roads deemed essential will be provided when required, based on available compensation mechanisms, and at no additional cost to the City.
- 4.5.2.12 The City will require that secondary plans and block plans (and potentially cost share agreements) identify and address those locations along existing arterial or collector roads, including boundary roads, where cemeteries, heritage sites or buildings, environmental features or any such physical constraints will require that a greater road widening be taken on one side of the road than the other, to ensure that such greater widenings are readily obtainable as a condition of development approval at no extra cost to the City.



#### Road Corridor and Arterial Network Protection Areas

4.5.2.13

Appealed to the OMB (Maple Lodge Farms, Ivy Manor/Destoria, Lorwood Holdings Inc., 1212949 Ontario Inc.) Corridor/Network Protection Areas are designated on Schedules "A", "B" and "B1" to identify those areas where determination of the location and precise characteristics of a higher order transportation corridor or of the associated and connecting arterial road network remains dependent on the completion of additional transportation studies, potentially including environmental assessment studies, and consequently, where specific land use planning and development approvals processing will not be completed until such transportation determinations are made to the satisfaction of City Council in consultation with other relevant road authorities.

OP2006-38

Collector Road right-of-way widths for the Mount Pleasant Secondary Plan (Chapter 51) will be determined through the Block Planning and Subdivision Approvals processes.

### Highway 427 and Arterial Network Corridor Protection Area

4.5.2.14 The "Corridor Protection Area" labelled "Highway 427 and Arterial Network Corridor Protection Area" on Schedules "A", "B" and "B1" located in the northeast corner of Brampton, east of Clarkway Drive, indicates an area that is being protected for the accommodation of the arterial road network and high order transportation facilities required within this area of Brampton and to support the extension of Highway 427. The recommended ultimate network requirements within this Corridor Protection Area have been identified by the Peel Highway 427 Extension Area Transportation Master Plan which was jointly completed by Brampton, Caledon and Peel Region. Detailed policies regarding the planning and development process restrictions for this Area are set out in Section 4.14.2 of this Plan.

#### North-South Corridor Protection Area

4.5.2.15 The "Corridor Protection Area" labelled North-South Corridor Protection Area on Schedules "A", "B" and "B1" in West Brampton indicate areas north and south of the Credit River valley (in the North West Brampton Urban Development Area and the Bram West Secondary Plan area, respectively) that are being protected for the accommodation of a higher order transportation corridor, broadly referred to as the North-South Transportation Corridor, and related arterial road connections within these areas of West Brampton. The Corridor Protection Area south of the Credit River incorporates a narrow band centered on the identified major arterial or higher order corridor that connects to Highway 407 south of Steeles Avenue to indicate that this connection point is substantially fixed and the alignment flexibility south of Financial Drive is limited, but that the

Appealed to the OMB (Maple Lodge Farms, Ivy Manor/Destoria, Lorwood Holdings Inc, 1212949 Ontario Inc.) Section 4.5.2.15

## Transportation





precise location and width of the required corridor, whether for a major arterial or for a component of a more major transportation facility, is still dependent on the further studies referenced below.

- 4.5.2.16 The specific planning and development process restrictions that apply to these corridor protection areas are set out in Section 4.14.2 of this Plan, with particular content and detail specified for both the North West Brampton and the Bram West Secondary Plan portions of the overall North-South Corridor Protection Area.
- 4.5.2.17 The optimum ultimate network requirements within these North-South Corridor Protection Areas will be substantially determined by a Halton-Peel Transportation Network Review Study that is expected to proceed in the near future, and that will confirm or vary the role and characteristics of the North-South Transportation Corridor, and that will enable a transportation corridor Environmental Assessment study to proceed to address the detailed alignment.
- 4.5.2.18 Notwithstanding the overall extent of the proposed Halton-Peel Transportation Study process to determine North-South Transportation Corridor requirements and locations, the City may, in consultation with its study partners, narrow the areas subject to this protection, if and when these studies or other appropriate studies have determined that it is no longer necessary or reasonable to protect the overall area.
- 4.5.2.19 The recommended transportation network requirements within the North-South Corridor Protection Area has been identified by the Halton Peel Boundary Area Transportation Study (May 2010) which is a joint undertaking by the affected municipalities with the participation of the Ministry of Transportation. The implementation of these recommendations is subject to further detailed Environmental Assessment studies. Notwithstanding ongoing Environmental Assessment processes, long range planning may continue for the North West Brampton Future Development Area and the Bram West Secondary Plan Area while respecting and not compromising the potential outcomes of such processes.

Appealed to the OMB (Maple Lodge Farms, Ivy Manor/Destoria, Lorwood Holdings Inc, 1212949 Ontario Inc.) Section 4.5.2.16, 4.5.2.17, 4.5.2.18

OP2006-43 Not in Effect. Ministry of Municipal Affairs and Housing issue. Section 4.5.2.19

### Road Planning

4.5.2.20 The City shall work cooperatively with the adjacent local Municipalities, the Regions of Peel, Halton and York the Ministry of Transportation and Conservation Authorities in the monitoring and planning of roads crossing municipal boundaries, and specifically with respect to the addition of a major North-South Transportation

OP2006-43 Not in effect. Ministry of Municipal Affairs and Housing issue. Section 4.5.2.20

## Transportation







Corridor in the general vicinity of the Halton/Peel boundary area, the extension of the Highway 427 and the proposed GTA West Transportation Corridors, and associated interconnecting arterial roads. All concerned parties are urged to participate in comprehensive road network reviews and Environmental Assessment studies in these areas to adequately address need and justification, feasibility, environmental and other impacts, evaluation of alternatives and public input.

- 4.5.2.21 The City shall undertake discussions with the appropriate agencies to investigate the feasibility of upgrading the existing partial interchange at Bramalea Road and Highway 407 to a full interchange, with a view to maximizing the economic development and transportation benefits to the City and to further improve access to the Bramalea GO Station and the surrounding lands.
- 4.5.2.22 The City, in the planning and construction of transportation facilities at boundary areas, shall work collaboratively with neighbouring area and regional municipalities and the Province, and participate in joint feasibility studies as appropriate, for the purposes of:
  - Achieving desirable interconnections of roads at or near municipal boundaries, particularly between collector and arterial roads, and to Provincial Highways and associated ramps and interchanges, such as for the proposed northerly extension of Edwards Boulevard to the vicinity of Hurontario Street and the Highway 407 east bound ramp as shown on Schedule "B"; and,
  - Accommodating suitable transitions between different right-ofway widths and cross section designs for such interconnecting boundary roads.
- 4.5.2.23 The City shall, in planning and providing access to roads, endeavour to achieve a safe and quiet atmosphere in residential areas by:
  - (i) Using street designs, which discourage excessive speeds such as the use of narrower local streets;
  - (ii) Requiring the provision of adequate off-street private parking (i.e. private driveways, garages, etc.); and,
  - (iii) Locating higher density development where access can be safely gained directly from collector streets or through consolidated driveways connecting to arterial streets.



4.5.2.24 The City shall design systems of local and collector streets in a manner that discourages through trips from traversing residential neighbourhoods, thereby protecting such areas from noise and air pollution and physical danger associated with excessive vehicular traffic, while ensuring that accessibility to and functionality of the transit system is not impeded. To reduce reliance on the collector and arterial roads for most short trips and improve the coverage and accessibility of transit routes, it may be advantageous to disperse local traffic over a denser grid network of local streets as opposed to the use of cul-de-sac and crescent streets.

OP2006-43

- 4.5.2.25 The City shall establish detailed alignments of streets and roads in secondary plans and subdivisions only after consideration of adjacent land uses, protection of natural heritage features, functions and linkages, including natural hazard management of flooding, erosion and slope stability, traffic safety and efficiency.
- 4.5.2.26 The City shall encourage the design of roads to incorporate elements such as tree planting, landscaping, buffers, hedgerows, pedestrian facilities, transit stops, bicycle paths, median strips and boulevards and sustainable management practices where appropriate and in accordance with Section 4.11 Urban Design and Section 4.6 Natural Heritage and Environmental Management of this Plan.

4.5.2.27

OP2006-43

Reverse frontage shall be discouraged and used on a limited basis when no other mitigation measures are deemed to be feasible. Window streets are encouraged. Where reverse frontage is permitted, developers shall be required to contribute to a perpetual maintenance fund for the upkeep of associated attenuation features.

4.5.2.28 The City shall ensure that all public road design and construction are consistent with the City of Brampton Accessibility Technical Standards.

## 4.5.3 TRANSPORTATION SYSTEM AND DEMAND MANAGEMENT MEASURES

The policies presented in this section are focused on making more efficient use of existing and future transportation infrastructure by adopting transportation system management (TSM) and transportation demand management (TDM).

Transportation System Management (TSM) strategies are recognized as an effective way to optimize the road network capacity, especially in view of increased demand for limited road space and the inability to continually build new transportation infrastructure to satisfy that demand given right-of-way and funding constraints. These Official Plan policies propose various TSM strategies to optimize transportation infrastructure and through such operational improvements as transit

OP2006-43 Section 4.5.3







signal priority, HOV lanes, bus bays, turning lanes, segregation of slow moving traffic, minimizing vehicular-pedestrian conflict points and exploring relevant applications that in the category of Intelligent Transportation Systems (ITS). Potentially useful ITS measures include traffic signal control systems, transit management systems, and citywide multi-modal traveller information systems. There is a general consensus that the successful implementation of TSM or ITS elements requires extensive cooperation between various jurisdictions and the concurrent deployment of appropriate technology at various geographic locations.

Transportation Demand Management (TDM) strategies are aimed at improving the efficiency of the transportation system by promoting alternative modes and endeavouring to alter travel mode choice, frequency of travel, and time of travel to reduce per capita trips taken. Recent trends in Brampton indicate increasing dependence on the automobile. By formulating programs to promote the use of sustainable modes like public transit, ridesharing, cycling and walking, TDM techniques and policies provide opportunities to reduce infrastructure expansion, and address the challenges of managing congestion, enhancing air quality, and protecting our natural heritage by focusing on moving people rather than cars.

### **Objectives**

- a) To encourage personal mobility and travel choices that reduce overall transportation resource demands through enhancement of the Brampton transit system, developing and adopting Transportation System and Transportation Demand Management measures and programs and Intelligent Transportation System strategies; and,
- b) To optimize the people moving capability of the transportation network by the utilization of reserve bus lanes or high occupancy vehicle (HOV) lanes where appropriate, and other traffic management strategies for the purpose of minimizing the social, financial and environmental costs of transportation, mitigating impacts to natural features and transportation related pollution and to reduce dependency on fossil fuels.

#### **Policies**

### **Improve Traffic Circulation**

- 4.5.3.1 The City shall encourage the maintenance of efficient traffic flows by design improvements such as jog elimination, regulation of turning movements, one-way streets, implementation of traffic control devices, transit priority measures, parking restrictions, intersection geometric improvements, etc. as warranted by the traffic volumes and site conditions and in accordance with the City's Traffic By-Law.
- 4.5.3.2 The City shall, in conjunction with the Region of Peel, protect and enhance the function of the Provincial highway, arterial and collector systems by:







- (i) Discouraging intersections of local streets with Major Arterials in the design of new subdivisions;
- (ii) Minimizing the intersections of local streets with minor arterials in the design of new subdivisions, subject to the achievement of a maximum spacing of 400 metres between transit access points;
- (iii) Reducing the number of driveways along arterial streets in developed areas through the provision of common off-street parking and service areas for commercial uses where appropriate and feasible;
- (iv) Limiting the number and controlling the design of accesses to multi-family residential sites from arterial roads;
- (v) Requiring an internal road access design for low-density residential uses adjacent to arterial roads; and,
- (vi) Requiring all accesses and intersections on regional roads to conform to the Region of Peel's Controlled Access By-law 59-77, as amended.
- 4.5.3.3 The City shall support pedestrians and transit users in the design of new subdivisions by supplementing the local street intersections along minor arterials and collectors with the provision of sufficient walkway access points so as to achieve a maximum spacing of pedestrian access points along transit routes of 400 metres.

### **Optimize Road Efficiency**

- 4.5.3.4 The City shall strive to achieve significant increases in vehicle occupancy rates on an overall basis and particularly within the primary office core, office centres and business retail areas by expanding and improving local and higher order transit systems on a continuous basis.
- 4.5.3.5 The City shall pursue designation of high-occupancy vehicle (HOV) lanes or Reserve Bus Lanes (RBL) on major arterials in coordination with the Region of Peel, the Ministry of Transportation and adjacent municipalities. The City, in consultation with the Region of Peel, shall establish criteria for the designation and development of such HOV or RBL facilities.
- 4.5.3.6 The City shall in conjunction with the Region of Peel take a proactive role in promoting and coordinating the development of HOV lane



Queen Street High Occupancy Vehicle Lanes

## Transportation



network and other transportation demand and system management measures.

- 4.5.3.7 The City shall endeavour to support the effective operation of HOV and RBL networks by:
  - (i) Encouraging the provision of a network of strategically located park and ride lots and, where appropriate, express transit stations;
  - (ii) Scheduling transit services to support HOV and RBL lanes;
  - (iii) Supporting transit signal priority at intersections; and,
  - (iv) Utilizing and encouraging incentives for people to reduce the number of single occupant vehicles by the use of ridesharing strategies.
- 4.5.3.8 The City shall develop a reduced parking strategy through secondary plans or zoning by-laws applicable to the office and retail areas to recognize the availability of and encourage the use of transit, carpools and vanpools. Within the Central Area, parking requirements for certain uses may be eliminated or reduced within the implementing Zoning By-law or Development Permit By-law regulations to both encourage appropriate development and recognize the pedestrian oriented nature of the area.
- 4.5.3.9 The City shall encourage the inclusion of multi-modal transit and ridesharing facilities in new development projects and ensure accessibility to all transit users.
- 4.5.3.10 The City shall require that appropriate transportation demand management measures to reduce single occupancy automobile trips are identified in transportation studies, including environmental assessments, traffic impact studies, and in development proposals.
- 4.5.3.11 The City supports the concept of adequate right-of-way reservation in corridors identified for future high capacity transit and HOV projects.
- 4.5.3.12 The City shall establish financial strategies to cooperatively develop HOV support facilities integrated with a potential Region-wide HOV system.
- 4.5.3.13 The City shall develop Transit Demand Management and Transit System Management Master Plans to optimize use of the planned roadway system and reduce air pollution by educating, advocating and promoting sustainable transportation options to employers and employees in the City of Brampton.

PL121100, December 4, 2015

> OP2006-43 Sections 4.5.3.10 to 4.5.3.14

## Transportation





4.5.3.14 The City shall support the creation of travel demand management associations such as Smart Commute Brampton-Caledon and shall work with the Region of Peel, Metrolinx, MTO, Transport Canada and other jurisdictions to implement TDM programs.

4.5.3.15 The City will support an awareness and marketing campaign for major employers and residents to explain the options and benefits of using alternatives to the private car.

4.5.3.16 The City shall develop an Intelligent Transportation System strategy including reviewing the signal system infrastructure and implementing transit signal priority measures. The City shall examine and support studies to explore technological improvements such as high order traffic control and monitoring systems. The City shall work cooperatively with the Region of Peel in the context of Regional roads.

4.5.3.17 The feasibility of implementing intelligent transportation systems on the specific arterial roadways shall be determined through appropriate technical and economic studies, and shall include consideration for expanded funding sources and information technology resources.

OP2006-43 Sections 4.5.3.10 to 4.5.3.14

### 4.5.4 PUBLIC TRANSIT

Given the significant level of growth and intensification projected in this Plan, it is evident that transit must play a more important role in the future transportation system of the City. Rising energy costs, environmental quality issues and congestion have brought attention to the bigger role to be played by public transit. The policies contained in this Plan are intended to support the use of public transit in conjunction with land use policies that will provide the financial support and ridership for an enhanced transit system. Having envisaged the pivotal role for Brampton Transit in the overall transportation system, the key to transit's success in managing the growth of Brampton through the plan horizon will be providing fast, reliable, convenient, accessible and affordable service to key destinations.

The City must commit to providing a real and attractive transit alternative to the automobile for trips within Brampton and to external destinations. In order to achieve these broad objectives, this Plan must:

- (i) Create strategic links to adjacent municipalities;
- (ii) Establish grid-based services in Brampton corridors to provide direct and effective access within the city; and,





Brampton Transit Headquarters

## Transportation



(iii) Enhance these grid services by local feeder routes to ensure good access.

The City's transit system will continue to grow and play a dominant role but its growth will also depend upon effective integration with GO Transit and neighbouring transit services. Enhancement of service on the Georgetown and Milton GO Rail corridors is essential, and introduction of GO Rail service on the Bolton corridor would also assist in balancing the modal split in Brampton.

The responsibility for transit services within Brampton lies with the Province and the City of Brampton. The major bus transit network needs to be designed as an optimal mix of Bus Rapid Transit corridors, 'primary and secondary transit corridors' and the 'community neighbourhood services' to cover the entire developed City.

Through its 2004 Transportation and Transit Master Plan, and reinforced in the 2009 TTMP Update, the City has come to realize that a key component to achieving an enhanced transit service in Brampton is to develop a strong rapid transit network to serve as the backbone for a comprehensive full service transit system. The cornerstone of the City's overall transit strategy is the short-term implementation of Bus Rapid Transit service on both Queen Street and Main Street integrated with compatible services in York Region and Mississauga.



Brampton Transit serving the needs of the community

### Objectives

- To provide a safe, reliable, accessible, convenient and attractive Brampton Transit system and services, which encourage public transit ridership, increases personal mobility and travel choices, enhances accessibility for all members of the Brampton community including persons with disabilities, conserves energy resources, preserves air quality, promotes a sustainable environment and fosters economic growth;
- b) To support and encourage the increased use of public transit by targeting during the plan period an average modal share across the City of 25 percent for transit during the peak travel periods recognizing that achieving this average will require significantly higher transit mode share on various corridors;
- c) To provide attractive and accessible services to riders including those with disabilities by improving operational efficiency, including rationalizing the transit route network, matching service levels with demands and expanding services into new developing areas, using a combination of "Corridor" and community-oriented services as appropriate;
- d) To support the continued expansion of conventional transit services to serve the needs of Brampton residents, employees, employers, and their customers;



Transportation





- e) To support the initiation and continued expansion of Bus Rapid Transit (BRT) in Brampton to serve as the key element of an effective transit service throughout the City with flexibility for BRT corridors to be operated as LRT corridors in the future;
- f) To support the development and initiation of transit priority measures, including (but not limited to) HOV lanes, reserve bus lanes (RBL), light rail transit (LRT) corridors and transit signal priority;
- g) To develop a rapid transit system with flexibility to be operated as an LRT corridor to serve Brampton's needs in coordination with other initiatives in the Greater Toronto Area, and particularly to achieve convenient and appropriate transit service integration with Mississauga, Toronto, York Region and other neighbouring municipalities;
- h) To encourage the inclusion of multi-modal transit and ridesharing facilities in new developments and in conjunction with roadway improvement projects; and,
- i) To undertake discussions regarding funding arrangements with upper-tier governments (including provincial and federal governments) and the private Sector for additional, stable and sustained funding to ensure continued efficient operation of Brampton Transit.

### **Policies**

- 4.5.4.1 The Transit Network shown on Schedule "C" presents the long-term transit concept for this Plan based on the following components:
  - Commuter Rail service to and from Brampton stations that will be expanded to full day two way service in stages during the period of this Plan;
  - (ii) A Highway 407 transitway planned initially as a busway with the flexibility to be operated as Light Rail Transit corridor in future to be constructed in stages during the period of this Plan as schematically identified;
  - (iii) A Lester B. Pearson International Airport Rapid Transit connection as shown schematically to be along Airport Road;

OP2006-43

(iv) Major Transit Nodes recognized as important elements of the City Structure, as major Transit Station Areas and Mobility Hubs; and,







Brampton Transit's Hierarchy



Brampton Transit commitment to delivering reliable service

(v) Coordinate and work with GO Transit, Regions of Peel and York and Town of Caledon for an introduction of new GO Rail service on the Bolton corridor.

The exact alignments of these transit facilities will be finalized after environmental assessment, functional design studies and other appropriate studies are carried out so that the necessary rights-of-way can be reserved as development proceeds.

- 4.5.4.2 Brampton Transit's hierarchy of transit services along various corridors will consist of the following three major transit corridor designations as shown on Schedule "C", and a fourth "Community Transit Services" category, not designated on Schedule "C", as described below:
  - Bus Rapid Transit (BRT) Corridors: high-frequency services on key north-south and east-west spines designed initially as BRT corridors with flexibility to be operated as LRT corridors, linking major destinations both within and beyond the City. Peak headways are targeted at being 5 minutes or less, and transit priority is ensured via design and signal systems;
  - **Primary Transit Corridors:** high frequency service with peak headways targeted at 5 to 7.5 minutes. These are major grid services linking destinations within the City, as well as to external destinations;
  - Secondary Transit Corridors: these are the medium frequency corridors or the medium frequency ends of the primary corridors, which require less service to satisfy lower transit demands, typically operating with peak headways of 10-15 minutes; and,
  - Community Transit Services: are not designated on Schedule "C", but will be considered in conjunction with Secondary Plan and Block Plan preparation, and are envisaged to operate in neighbourhoods and act as feeder routes, delivering riders to or from the principal corridors or to specific destinations with peak headways of 15 to 30 minutes.

The designation of the various categories of Transit Corridors on Schedule "C" indicates an aggregation of transit services or segments of transit routes with the characteristics described above. These designations do not represent specific transit routes to imply that all transit routes using a specific corridor will operate within the referenced headway times.

In addition to the City's transit network, the Region of Peel is responsible for operating and providing para-transit service, which accommodates transportation needs for persons with disabilities. This





is a Peel "TransHelp" door-to-door accessibility service. The City will continue to support the efforts of the Region in this regard to improve the accessibility of the local transit system for persons with disabilities.

- 4.5.4.3 The City shall promote measures including transit priority schemes, high occupancy vehicle (HOV) and /or reserved bus lanes, cooperation and integration with adjacent service providers and continually increased accessibility of the transit system including accessibility for persons with disabilities. The City shall coordinate with the Region of Peel while planning and promoting transit priority measures on Regional Roads.
- 4.5.4.4 The City shall support and consider alternative vehicle designs to operate its designated hierarchy of public transit services. The City shall encourage the use of specialized vehicles with advanced technology and low floor accessibility.
- 4.5.4.5 The City will monitor and manage urban form standards and site plans in a way that will support transit use and facilitate pedestrian movements including that of persons with disabilities in accordance with Section 4.11 Urban Design policies of this Plan, and the City of Brampton Accessibility Technical Standards.
- 4.5.4.6 The City shall use transit infrastructure to help shape growth in a way that will support transit use and reduce traffic congestions.
- 4.5.4.7 The City shall, in conjunction with other local and regional governments as required, play a leadership role in the planning and development of a higher order transit system in the Bus Rapid Transit Corridors in accordance with Schedule "C". These Bus Rapid Transit Corridors would enable rapid connections between Brampton and major destinations in the Cities of Mississauga Vaughan and Toronto.
- 4.5.4.8 The City shall work with adjacent local and regional municipalities in planning future cross boundary transit services to assess the travel demand on particular corridors in an effort to provide seamless services to passengers across municipal boundaries.
- 4.5.4.9 The City shall protect planned Bus Rapid Transit Corridors in accordance with Schedule "C" to provide for enhanced transit services supported by signal priority and traffic management measures, improved passenger facilities and advanced passenger information systems to facilitate efficient transit connections within Brampton and to adjacent municipalities.
- 4.5.4.10 Notwithstanding the designation of Bus Rapid Transit Corridors shown on Schedule "C", for Airport Road between Bovaird Drive and



Improving Accessibility

OP2006-43

## Transportation



Steeles Avenue, the determination of the function for either this road or Bramalea Road shall be the subject of further study.

- 4.5.4.11 The City shall protect planned Bus Rapid Transit rights-of-way and exclusive transit corridors, including railroad and utility rights-of-way, which are identified in this Plan as opportunities for the construction of rapid transit lines, dedicated bus lanes or HOV lanes.
- 4.5.4.12 The City shall formulate strategies for providing Transit Priority in the Downtown by balancing the competing interests for limited rights-of-way on Main Street and Queen Street, shortages of off-street parking, and the traffic circulation needs of local business concerns.
- 4.5.4.13 The City shall work with the Region of Peel to provide adequate and appropriate roadway design and features on Regional Roads which support planning and implementation of high order rapid transit service.

### Improve Transit Service

- 4.5.4.14 The City shall endeavour to provide a local transit stop within easy walking distance (300 to 400 metres) of all urban land uses.
- 4.5.4.15 The City may consider measures such as the following to increase the efficiency and accessibility of the City transit system:
  - (i) Increased frequency of service where warranted;
  - (ii) Exclusive and reserved transit lanes;
  - (iii) Bus bays along arterial roads and/or along primary and secondary transit corridors;
  - (iv) Transit signal priority and queue-jump lanes for buses;
  - (v) Express and limited-stop transit services;
  - (vi) Expanded services into the new developing areas; and,
  - (vii) New transit nodes where warranted.
- 4.5.4.16 The City shall endeavour to develop financially feasible plans for transit and pedestrian systems in major activity nodes that reduce reliance on automobiles for intra-city movement.
- 4.5.4.17 The City shall optimize transit passenger convenience and accessibility including accessibility for persons with disabilities by:









- (i) Creating an information program, which acquaints transit users with routes, schedules and services available;
- (ii) Providing weather protection for transit users along major transit routes;
- (iii) Providing clear signage identifying the location of transit stops;
- (iv) Rationalizing the existing route structure and establishing new routes for enhanced transit connectivity;
- (v) Requiring that transit facilities, such as transit shelter locations are included in roadway design proposals and can be conveniently accessed by all users including persons with disabilities;
- (vi) Designing transit stops and transfer locations to minimize walking distances and to facilitate easy access by all users including persons with disabilities;
- (vii) Providing comfort amenities and exploring intelligent transportation systems;
- (viii) Minimizing transfers and transfer times between transit vehicles and transit systems;
- (ix) Integrating with adjacent and inter-regional transit systems including coordinating services, schedules and fares; and,
- (x) Providing continuous sidewalks along all the roads with transit routes that are accessible to all users including persons with disabilities.
- 4.5.4.18 The public transit systems and services shall be designed and provided in accordance with the City of Brampton Accessibility Technical Standards.

### Transit and Urban Form

4.5.4.19 The City shall encourage transit supportive forms of development along transit routes that facilitate direct access from the roadway for all pedestrians including persons with disabilities. This includes constructing buildings that are close to and oriented towards the streets, easy, convenient, safe and comfortable access to buildings and transit and transit stations for all pedestrians, including persons with disabilities.





4.5.4.20 The City shall, where feasible, encourage the incorporation of transit shelters and waiting areas into the entry design of buildings that are located abutting existing or future transit stops and are accessible to all users including persons with disabilities.

4.5.4.21

OP2006-43

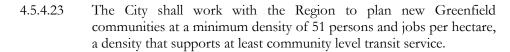
The City shall require superior urban design for development within Mobility Hubs and Major Transit Station Areas to ensure access to walking, cycling and transit is safe, convenient, comfortable and attractive

#### Transit and Land Use

4.5.4.22

OP2006-43

The City shall promote the use of public transit by encouraging the development of higher density residential and employment uses in appropriate locations along intensification corridors and in Mobility Hubs and Major Transit Station Areas where access to the highest order transit is maximized



4.5.4.24 The City shall support development applications, which are consistent with all the relevant policies of this Plan, as well as the Province's "Transit Supportive Land Use Planning Guidelines" to ensure transit and pedestrian oriented forms of development.

4.5.4.25 The City shall formulate a transit supportive development check list within the development applications review process to guide and encourage the location of a wide range of high density mixed uses along existing or planned rapid transit routes.

4.5.4.26 The City shall, in the subdivision plan and site plan control processes, ensure the provision of convenient access for all pedestrians including persons with disabilities and walking distance to transit facilities.

#### **Commuter Transit**

4.5.4.27 The City supports the expansion of existing GO rail services to and from Brampton, and shall actively promote the Mount Pleasant GO Station as a new terminus for all day GO Rail service, and a focal point for a transit-oriented development community.

4.5.4.28 The City shall, encourage the retention and enhancement of all existing GO Rail stations in Brampton to provide the accessibility, capacity and passenger service facilities required to meet anticipated future commuter rail service demands.



Higher Densities Supporting Public Transit Initiatives – Shoppers World



Downtown Brampton Terminal

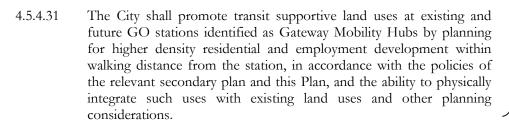
#### **Transportation**

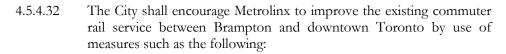






- 4.5.4.29 The City shall undertake discussions with the concerned jurisdictions and interest groups to investigate the feasibility of developing the North-South Orangeville Railway Line corridor to cater to future travel demand in that corridor.
- 4.5.4.30 The City shall, in conjunction with the Ministry of Transportation and Metrolinx, study the feasibility of an alternative location of and access to the Bramalea GO station, in view of the proposed Highway 407 Transit way and the Bramalea Road South Gateway Secondary Plan.





- (i) Introducing all-day, two-way service for commuters travelling to and from Brampton;
- (ii) Providing adequate off-peak service;
- (iii) Ensuring better connections with subway and other transit nodes;
- (iv) Expanding and enhancing access to all existing Commuter Rail stations;
- (v) Providing adequate parking lots/spaces; and,
- (vi) Improving pedestrian access and providing bicycle facilities.
- 4.5.4.33 The City shall encourage efficient and seamless interconnections between the local transit system and the GO commuter bus and rail services.
- 4.5.4.34 The City shall encourage fare and service integration between Brampton Transit, Mississauga Transit, York Region Transit, TTC and GO Transit systems and as further envisioned in the Regional Transportation Plan (RTP).



Bramalea GO Station

OP2006-43



- 4.5.4.35 The City shall encourage, where feasible, the use of transit by people destined to Brampton through the provision of terminals and park and ride lots at City gateways.
- 4.5.4.36 The City shall ensure that the design and provision of all commuter transit facilities and services are consistent with the City of Brampton Accessibility Technical Standards.

#### 4.5.5 PARKING MANAGEMENT

OP2006-43

The City recognizes that parking facilities are major users of expensive land. The policies in this section attempt to achieve careful planning of the locations and quantity of parking to reduce the cost of parking and support the use of transit and transportation demand management measures.

#### **Objectives**

- a) To ensure the provision of parking areas and facilities related to development that encourages the efficient functioning of the transportation system; and,
- b) To restrict parking supply, where appropriate, to support transit, transportation demand management measures and reduce development costs.

#### **Policies**

PL121100, December 4, 2015

- 4.5.5.1 The City shall generally encourage the phasing out of parking on arterial streets with the exception of those Major and Minor Arterials within the Central Area to increase their traffic carrying capacity and to provide better transit service.
- 4.5.5.2 The City shall continue to set parking standards in zoning by-laws for all uses appropriate to their traffic generation and in that process shall recognize and anticipate reductions in parking demand in locations to be provided with enhanced transit service.
- 4.5.5.3 The City shall encourage the provision of adequate parking facilities at intercity transit terminals and at GO's commuter rail and bus stations to stimulate increased use of transit services.
- 4.5.5.4 The City shall encourage the efficient use of available parking facilities through the provision of shared parking.

#### **Transportation**





- 4.5.5.5 The City shall require parking facilities to be located so as to minimize conflict with adjacent land uses and traffic movement on the adjacent streets.
- 4.5.5.6 The City shall endeavour to ensure that all public parking lots and parking garages be accessible to persons with disabilities and encourage private parking lots and garages to be designed and made accessible to persons with disabilities in accordance with the City of Brampton Accessibility Technical Standards.
- 4.5.5.7 The City shall consider limiting the parking supply within the Office Centers and Retail areas to encourage transit use and reduce single occupancy vehicle trips. Within the Central Area, the City may consider limiting or eliminating on-site parking requirements for specific developments or areas as determined to be appropriate on a site or area-specific basis.
- 4.5.5.8 The City may work cooperatively with abutting private developers to build public parking facilities at major gateways in conjunction with GO's commuter rail and bus stations.
- 4.5.5.9 The City shall encourage the provision of safe and attractively designed parking spaces and facilities.
- 4.5.5.10 The City shall review parking policies for the City Centre and define the staged plan for the adjustment of rates and rate structures to encourage the use of transit and discourage long-term on-street parking.
- 4.5.5.11 The City shall formulate the Downtown parking operations strategy including the parking standards for the downtown area along with the parking requirement for new development.
- 4.5.5.12 The City shall review on-street parking policies along Main Street and Queen Street to provide unimpeded access to the Brampton Bus Rapid Transit service.

PL121100, December 4, 2015



OP2006-43 Section 4.5.6







GTA Example – Designated Cycling Lane

OPA 2006-43 Objectives a) and e)

#### Transportation

City of Brampton Official Plan 2006 September 2020 Consolidation

#### 4.5.6 PATHWAYS SYSTEM

The promotion of active transportation, which includes cycling and walking, has significant individual, societal, environmental and economic benefits. Cycling and walking can contribute to the reduction of dependence on the automobile, which is a target for healthy communities. Above all, active transportation is an energy efficient and environmentally friendly mode of travel and contributes towards mitigating ozone depletion, the greenhouse effect, ground-level air pollution, photo chemical smog, acid rain and noise pollution.

The pathways system set out in the 'Pathways Master Plan' is an important component of the overall transportation system, in addition to its use as recreational system. The goal of the "Pathways Master Plan" is to encourage the use of an extensive trail network as a means of active transportation, such as cycling/walking to promote a healthy lifestyle, conserve energy and natural resources, alleviate pollution concerns and promote the City of Brampton as a "Pedestrian and Cycling Friendly" city. The report provides for a system of bicycle routes and pedestrian paths incorporating considerations of safety, continuity and implementation. The Pathways system is a vital component of the City's open space infrastructure and transportation system. They knit parks, valleys and community destinations together and provide convenient pedestrian and cycling routes across Brampton. The existing pathways such as Etobicoke Creek Trail, Professor's Lake Trail and Chinguacousy Park Trail are attractive amenities, which need to be maintained well, while the new pathways such as those in Springdale and Fletcher's Meadow need to be well developed to provide unique character to the new neighbourhoods.

The City is also promoting the integration of bicycle lanes and multi-use pathways into appropriate rights-of-way wherever feasible. The cycling policies in this Plan are concerned with increasing bicycle ridership for both recreational and journey-to-work, shopping and school purposes. The pedestrian policies of this Plan are intended to achieve a pedestrian circulation system that is comfortable, safe and accessible to all including persons with disabilities and encourages walking as a healthy and environmentally friendly mode of trip making.

"Pathways Master Plan" provides the detailed pathway network, outlining the orientation and specific type of route proposed along each corridor. The proposed system builds upon the existing network, satisfying both utilitarian and recreational concerns.

#### **Objectives**

a) To provide a city-wide active transportation system, which includes a pathway system that will safely and efficiently accommodate both recreational, journey to work and cyclist/pedestrian trips;





- To promote the use of the bicycle for purposes other than recreation and b) specifically for the journey-to-work, shopping, and entertainment trips;
- To encourage walking as a healthy, environmentally friendly and as a preferred c) mode of travel for short trips;
- To ensure safe and convenient movement of pedestrians including those with d) disabilities throughout the city; and,
- To develop a beautiful, connected, environmentally sensitive, and informative pathways system that promotes the Brampton Flower City concept.

#### **Policies**

#### General

- 4.5.6.1 The Pathways System is a vital component of the City's Open Space infrastructure and Transportation System. The recommended citywide pathways network is shown as Schedule "C1".
- 4.5.6.2 Through the Community Block Plan process, the City shall seek to incorporate a multi-use pathway system with the following principles:
  - (i) When not accommodated along primary streets, multi-use pathways should be designed to protect the natural heritage system features, functions and linkages and open space links;
  - (ii)In general, multi-use pathways should be sited to avoid sensitive natural features including wetlands, streams, etc; however if located in low-lying and flood prone areas, bridges, culverts and swales and raised walkways will be implemented as support systems that will address pedestrian safety and environmental protection;
  - (111) Multi-use pathway connections should be provided through and to residential areas to facilitate accessibility and promote visibility and safety;
  - (iv) Multi-use pathways should be linked to key destinations and accessible parking areas;
  - (v) Link the trail system with sidewalks and other multi-use pathways;





Stephen Llewelyn Trail



Thornbush Woodlot Pathway Entrance



Thornbush Woodlot Park

OP2006-43

#### Transportation





OP2006-43



Dedicated Cycling Trails GTA Example

OMB Decision August 7, 2015 PL120151 Section 4.5.6.4

#### Transportation

City of Brampton Official Plan 2006 September 2020 Consolidation

- (vi) Incorporate the trail system with components of the recreational open space system;
- (vii) Site and link the trail system with the street network;
- (viii) Incorporate signage which identifies the designated bicycle route and points of interest;
- (ix) Require the construction of pathway systems in new areas as a condition of subdivision approval where appropriate; and,
- (x) Where feasible, site bike lanes on minor collector roads.
- 4.5.6.3 The development of pathway systems will be provided for by:
  - (i) Implementing, monitoring and updating the Pathways Master Plan on a regular basis;
  - (ii) Providing approved ROW widths that facilitate pathway development for incorporation into subdivision design;
  - (iii) Providing for the development and maintenance of pathway facilities under the City's Capital Budget Program;

OP2006-43

- v) Ensuring that active transportation opportunities is a key design consideration of new pathways routing by connecting with the city's open space infrastructure, key destinations and transit stations where feasible; and,
- (v) Ensuring that all new development proposals and infrastructure undertakings include: extensions and improvements to pathways as part of the early stages of construction, wherever appropriate.
- 4.5.6.4 New pathways are generally located in valley or watercourse corridors including associated buffers and will be located to protect environmental features and provide a continuous, safe and convenient route for users. The city may require land outside the valley and watercourse corridors where a route would cause negative impacts on natural features or their ecological functions. In such cases, these lands will not generally be credited as parkland dedication collected in accordance with the Planning Act. Final determination of any credit opportunities shall be made at the time of development approvals





- 4.5.6.5 Where appropriate the City may require additional ROW as a condition of approval for the plan of subdivision to accommodate pathways system.
- 4.5.6.6 The City shall endeavour to design the pathways to be continuous, safe, attractively landscaped and accessible to all members of the community including persons with disabilities.
- 4.5.6.7 The City shall, in the secondary planning process, ensure the provision of wider curb lanes or other types of special shoulder lanes or dedicated cycling lanes on most arterial, minor collectors and parkway roads.
- 4.5.6.8 The City shall provide signage that indicates the beginning and end of pathways and provides directional information and warnings at all turn and intersections.
- 4.5.6.9 The City shall periodically monitor the implementation feasibility and update the Pathways Report in conjunction with the applicable secondary plans.
- 4.5.6.10 The City shall coordinate the interconnections of major pathways with the Region of Peel and adjacent municipalities as appropriate.
- 4.5.6.11 The City shall provide publicity for future cycling events within the Region and shall sponsor annual awareness programs, which promote safe and responsible cycling.
- 4.5.6.12 The City shall encourage developers and employers to include secure bicycle parking at transit transfer stations and employment nodes and other appropriate locations.
- 4.5.6.13 The City shall encourage the commercial and business communities to provide facilities that promote cycling as a safe and viable form of transportation.
- 4.5.6.14 The City shall consider the provision of multi-use pathways for all urban road segments to improve safety, convenience and accessibility for pedestrians including persons with disabilities.
- 4.5.6.15 The City shall, in reviewing subdivision plans, ensure that pathways are designed in such a manner so as to promote active transportation by reducing the walking distance from dwelling units to transit, park, school and convenience commercial facilities; and between residential neighbourhoods, particularly when it is not feasible or appropriate to provide sufficient connections by means of local or collector roads.



Multi-use Pathways

OP2006-43

#### Transportation





- 4.5.6.16 The City shall require, where appropriate and feasible, the provision of traffic control signals or pedestrian grade separations at points in the transportation system where the exposure of pedestrians to vehicles or trains is considered to be hazardous or where a direct connection would significantly reduce pedestrian trip lengths.
- 4.5.6.17 The City shall ensure that all new pathways be ramped at intersections where safe and practical.
- 4.5.6.18 The City shall ensure that "Pathways Master Plan" is implemented in accordance with Schedule "C1". The pathway connections across municipal boundaries will be implemented through consultation with appropriate concerned neighbouring municipal jurisdictions.
- 4.5.6.19 The City shall work with private developers, adjacent municipalities, and other appropriate jurisdictions to develop and expand facilities for pathways.

4.5.6.20

OP2006-43

The City shall work with the Conservation Authorities to develop pathways through Conservation Areas, as both a local trail and interregional trail connections.

- 4.5.6.21 The City shall formulate programs for the successful implementation, monitoring and maintenance of the pathway facilities in accordance with the Plan.
- 4.5.6.22 The City shall consider opportunities for the installation of pathway features and supportive facilities as a part of residential, commercial and industrial developments.
- 4.5.6.23 The City shall endeavour to minimize the risk to pedestrians, cyclists and motorists including persons with disabilities through the appropriate design of pathways facilities, through the provision of signage and support for educational activities and programs.
- 4.5.6.24 The City shall ensure that all public pedestrian and cycling trails are designed and provided in accordance with the City of Brampton Accessibility Technical Standards and encourage the application of the standards to all other trails.

#### 4.5.7 TRUCKING AND GOODS MOVEMENT

Goods movement is an important consideration in the transportation system. Safe and efficient movement of goods and services within and through the City of Brampton is essential for sustainable economic growth and is an important component of the city's economy in attracting and retaining a wide range of industries and businesses. In order for Brampton's businesses to gain a competitive edge, the City needs to ensure that goods are transported in an efficient and timely manner by utilizing integrated transportation networks.



Canadian Tire Warehouse

#### **Transportation**





Goods movement is closely integrated with the structure of the municipal/regional/provincial transportation system, the City's overall urban form, and the location and distribution of industry and commerce. Trade is an engine of the City's and Region's economy and is dependent on an efficient and cost-effective freight transportation system.

The movement of trucks in Brampton is regulated by means of the Traffic By-law, which confines heavy truck movement to certain parts of the arterial street system and which regulates vehicle weights relative to the carrying capacity of roads and bridges. This By-law is reviewed regularly and amended as required. The transportation system proposed in this plan is intended to serve all demands including heavy truck movements. The existing and anticipated locations of activities that generate substantial heavy truck traffic were considered during the preparation of the Transportation Section of this Plan. For public safety, special routes for the transport of dangerous goods may be designated as stipulated in Section 4.5.10.



- a) To facilitate the safe and efficient movement of Goods within the City of Brampton and between neighbouring municipalities;
- b) To obtain the data needed to track goods movement activity within the City of Brampton and the Region of Peel through cooperation with the Ministry of Transportation, the Region of Peel and industry stakeholders;
- c) To channel through movements of heavy truck traffic away from residential neighbourhoods and major commercial areas;
- d) To provide adequate direct access to all truck generating land uses; and,
- e) To encourage land uses that generates heavy truck movements to locate in proximity to Provincial highway access points and major arterials.

#### **Policies**

- 4.5.7.1 The City shall work with the Region of Peel, other levels of Governments and industry stakeholders to develop and support a comprehensive, integrated and effective multi-modal goods movement system for the safe and efficient movement of goods by road, rail or air.
- 4.5.7.2 The City will work with the Region and other levels of government to formulate a strategic goods movement network and to define a truck



Highway 410

OP2006-43

Transportation





Brampton Intermodal Terminal Facility

route network for the City that provides seamless connectivity to the regional and provincial goods movement network.

- 4.5.7.3 The City will cooperate with the Region and other levels of Government's in their efforts to acquire necessary goods movement data for strategic planning, analysis and formulation recommendations.
- 4.5.7.4 The City shall endeavour to minimize the adverse noise and pollution impacts associated with truck traffic particularly in residential areas through the following measures:
  - Through truck movements will be prohibited on collector and (i) local roads within residential neighbourhoods; and,
  - Activities generating substantial truck traffic will be encouraged to locate near arterials and provincial highways.
- 4.5.7.5 The City shall work with the Region and the Province to improve connections between arterials, expressways and inter-modal freight facilities and to encourage the concentration of through truck traffic on those major arterial and provincial highways which are most suited to truck traffic because of their relative separation from residential areas.
- 4.5.7.6 The City shall work with the various levels government and the railway companies to encourage them to play a more significant role in the movement of goods to and from the City of Brampton.
- 4.5.7.7 The City shall ensure that land use in the vicinity of the Provincial Highway interchanges supports the movement of goods to/from these networks.
- 4.5.7.8 The City shall plan for the identification and construction of a high order goods movement corridor in west Brampton to support existing and future employment areas in Bram West and North West Brampton and link to Halton Hills and the future potential GTA West Corridor.

#### OP2006-43

Appealed to the OMB, North West Brampton Landowners Group and Ministry of Municipal Affairs and Housing



CN Railway - Movement of Goods

### Transportation

### Mount Pleasant GO Station

#### 4.5.8 **RAILWAYS**

The responsibility and regulation for railways is under the jurisdiction of the Government of Canada which are managed and operated by the various railway companies, namely Canadian National (CN) and the Orangeville Rail Development Corporation. The major railway lines in Brampton are shown on Schedule "C". In addition to the rail lines, CN handles large volumes of goods at its major Intermodal facility located north of Highway 407 and south of Queen Street, just east of Airport Road. The City of Brampton recognizes the importance of rail







infrastructure, as it will continue to play a key role in the long-term economic growth of the city and its integration with the overall transportation system of the City.

The Natural Heritage and Environmental Management Section of this Plan addresses noise and vibration considerations relative to railways.

#### **Objective**

a) Provision of adequate, safe and accessible rail facilities and the grade separation of railway mainlines from urban roads where feasible.

#### **Policies**

- 4.5.8.1 The City will continue to seek financial assistance from the Federal and Provincial Governments for grade separations at major road and rail intersections and may consider closing certain minor roads at mainline rail crossings.
- 4.5.8.2 The City will cooperate with other levels of government and the railway companies in locating, planning and designating new freight or passenger terminals and railway lines, or in expanding such facilities, to ensure that such facilities or expansions are compatible with the transportation network, the environment and other land uses.
- 4.5.8.3 Since the Canadian National Railway mainline through Brampton may ultimately accommodate 4 tracks while the Orangeville Rail Development Corporation line may ultimately accommodate 2 tracks, applications for development or site plan approval on lands adjacent to these lines shall be sent to the appropriate Railway Company for comment prior to making a final decision on such applications.
- 4.5.8.4 The City shall encourage the use of the City of Brampton Accessibility Technical Standards in the design and provision of railway facilities and services.

#### 4.5.9 AIRPORT

The City recognizes the importance of the Lester B. Pearson International Airport as a major transportation facility and as a very positive economic attribute. Accordingly, the City generally supports the sensitive expansion of runway capacity at Lester B. Pearson International Airport subject to a timely conversion to the use of quieter "Chapter 3" aircraft and subject to appropriate noise control and monitoring measures. The transportation system in this plan generally promotes







Lester B. Pearson International Airport

the integration of the Airport with other modes of travel, particularly with the proposed Airport rapid transit connection shown schematically on Schedule "C".

In addition to the role of Lestor B. Pearson International Airport, consideration will be given to the potential for The Brampton Flying Club Airport to become of greater significance over the next 30 years.

The noise attenuation portion of Section 4.6 Natural Heritage and Environmental Management of this Plan deals with the noise impact of aircraft using the airport over the period of this Plan, as well as the appropriate related land use regulations.

#### **Objectives**

- a) To encourage the sensitive expansion of Lester B. Pearson International Airport subject to appropriate noise management measures; and,
- b) To provide adequate access between Brampton and the Airport for all modes of travel.

#### **Policies**

- 4.5.9.1 The City will generally support measures to expand the effective capacity of Lester B. Pearson International Airport to match air traffic demands, including the construction of additional runways, provided that appropriate rates of conversion to quieter aircraft and effective noise control and monitoring measures are established or maintained to ensure that residents are not unduly impacted.
- 4.5.9.2 The City will encourage the early implementation of an express transit service to the Airport from one or more major transit terminals.
- 4.5.9.3 The City will work cooperatively with the Ministry of Transportation, Transport Canada, Greater Toronto Airports Authority (GTAA) adjacent municipalities and the Region of Peel in planning for a rapid transit link to the Airport from Brampton.
- 4.5.9.4 The City shall encourage the use of the City of Brampton Accessibility Technical Standards in the design and provision of airport facilities and services.





#### 4.5.10 ADVERSE IMPACTS

#### **Objectives**

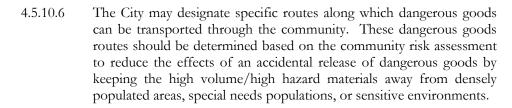
- a) To protect residential areas from noise, glare and air pollution associated with transportation facilities;
- To promote transportation development which has minimal impact on ecosystem function, environmental integrity, natural features and heritage resources; and,
- c) To give due consideration to all transportation concepts that have the potential for positive impacts on the social, economic and natural environments.

#### **Policies**

- 4.5.10.1 The City will plan, design and construct all transportation facilities under its jurisdiction so as to minimize the effects of noise, vibration and fumes on existing and future residential neighbourhoods and will encourage other authorities and senior governments to do likewise with regard to the transportation facilities under their respective jurisdictions.
- 4.5.10.2 Provisions shall be made in all site plans and plans of subdivisions for future transportation right-of-way requirements, for the proper relationship of buildings to the ultimate physical characteristics of the transportation facility and for the provision of barriers, berms, screens and landscaping where necessary to buffer residential units from the effects of ultimate traffic volumes.
- 4.5.10.3 Grade separations and other structures related to the street system shall be designed and constructed with regard for their potential adverse audio, visual and environmental effects on adjacent lands.
- 4.5.10.4 All components of the transportation system will be planned, designed and constructed so as to satisfy the policies in the Environmental Management section of this Plan respecting noise impacts.
- 4.5.10.5 All components of the transportation system will be planned, designed and constructed so as to avoid/minimize/mitigate the adverse impact on natural heritage features, functions and linkages, including natural hazard management of flooding, erosion and slope stability, and cultural heritage resources in accordance with the Natural Heritage and Environmental Management, and Cultural Heritage sections of this Plan and other established practices.







4.5.10.7 The City shall ensure that proposed development adjacent to railways will adhere to appropriate safety measures such as setbacks, berms and security fencing wherever feasible to the satisfaction of the City in consultation with the appropriate railway. Where applicable, the City will ensure that sightline requirements of Transport Canada and the railways are addressed.

4.5.10.8 The City shall ensure that implementation and maintenance of any required rail noise, vibration and safety impact mitigation measures, along with any required notices on title such as warning clauses will be secured through appropriate planning and legal mechanisms, to the satisfaction of the City and the appropriate railway.

#### 4.5.11 IMPLEMENTATION AND MONITORING

A comprehensive implementation strategy is needed to ensure that the transportation objectives of the Plan are met. Besides the policies and programs contained in the plan, the long-term commitment of the City will make the plan a reality and a success.

Schedules "B", "B1", "C" and "C1" indicate the long-term road hierarchy and rights-of-ways, transit and major pathways system.

The Works and Transportation Department Capital Budget indicates priorities for improving transportation facilities for a ten-year period. Similarly, the Brampton Transit 10-year Capital Budget indicates the priorities for improving the transit facilities. Both documents are updated annually. On a longer-term basis, the City's Transportation and Transit Master Plan (ITMP) indicates the general timing requirement for transportation improvements through the periods 2011, 2021 and 2031.

A major implication of the transportation policies in this Plan is that the City will investigate and implement as appropriate new capital and operating programs in order to increase the level of service for public transit throughout Brampton. Therefore, increased financial priority must be given to public transit system.

The plan envisages balanced transportation network and both private and public transportation are integrated systems. Though, there must be an increased financial priority for the public transit but the road system must to be adequately funded to complement the increased public transit service levels.







In addition to the funding provided by the Provincial Government for transit projects, the City should investigate other means of financing public transit improvements, such as the use of development agreements and direct funding from Federal Government.

#### **Objectives**

- To implement road transit and other transportation infrastructure improvements after detailed consideration of affected communities, land use, environmental factors, standards of traffic safety and efficiency, and universal accessibility;
- b) To review and monitor, on a regular basis, the functional efficiency of the total transportation system; and,
- c) To ensure that the transportation network and related capacity requirements to accommodate particular developments or development phases are implemented or capital funding is secured in advance of such development.

#### **Policies**

- 4.5.11.1 The City shall review annually the timing and priority of road and transit improvements as part of the Public Works and the Transit departmental Capital Budgets.
- 4.5.11.2 The City shall ensure that the development charges reflect the cost of an improved transit service while maintaining an acceptable overall transportation level of service.
- 4.5.11.3 The City shall consider the use of development agreements to assist in financing major public transit improvements, where appropriate.
- 4.5.11.4 The City shall conduct studies to examine the feasibility, staging and timing of providing the rapid transit facilities identified on Schedule "C" of this plan.
- 4.5.11.5 The City shall, on a regular basis, monitor the efficiency and effectiveness of all major elements of the transportation system including the road facilities, local transit services, the commuter rail system, parking, cycling and pedestrian infrastructure.
- 4.5.11.6 The City requires that transportation impact studies for all developments that generate a significant amount of traffic be prepared





according to the City of Brampton and Region of Peel guidelines for preparing traffic impact studies and that such studies also address transit services and impacts on any nearby portions of the Provincial Highway System.

- 4.5.11.7 The City shall make ongoing implementation of staged changes to policies and programs, to support the balancing of transit, walking, cycling and auto modes such as TDM, TSM, ITS, rapid transit etc.
- 4.5.11.8 The City shall ensure consistency with the City's Municipal Accessibility Plan and the Accessibility Technical Standards in the implementation of transportation projects and programs.
- 4.5.11.9 The City will ensure that the necessary transportation studies are conducted from time to time, through Official Plan reviews, secondary plan studies, Transportation and Transit Master Plan updates, and specific sub-area studies, to determine the transportation network elements required to provide sufficient capacity and connectivity in advance of development releases in various areas of the City.
- 4.5.11.10 The City will ensure, in conjunction with community block plans and the Growth Management Program that the necessary components of the transportation network and related capacity to serve particular developments or development phases are in-place or assured before such developments or phases are allowed to proceed.
- 4.5.11.11 In the event that necessary transportation infrastructure and transportation capacity to serve particular developments are not immediately available or assured, such developments may still be allocated conditional capacity for a future year through the City's growth management program, in accordance with the City's capital infrastructure forecasts.





### 4.6 NATURAL HERITAGE AND ENVIRONMENTAL MANAGEMENT

The City of Brampton takes seriously its role in promoting and being a leader in natural heritage conservation and environmental management. In this regard, Brampton has adopted an ecosystem approach to planning, which recognizes the environment on a level with cultural, social and economic concerns and which promotes the principles of sustainable development. The ecosystem approach to sustainable development is an objective of ecosystem planning. It extends further than conserving the dynamic interrelationship of all elements of a biophysical community, and also provides for the long-term management and related monitoring policies that address not only individual but cumulative impacts to achieve a sustainable, healthy and diverse ecosystem. Protection, enhancement restoration and linkage of natural heritage features is important to ecosystem health particularly in an urban environment. Providing a natural heritage system is a priority in the City of Brampton.

It is important to recognize that although sustainable development is an objective of ecosystem planning, it extends further than just environmental management. Other aspects of sustainable development have been addressed throughout this Plan, including within the Recreational Open Space, Cultural Heritage, Transportation, Residential and Urban Design sections of the Official Plan.

Policies aimed at conserving and protecting natural heritage features, functions and linkages are in accordance with Pillar 3.0 Protecting Our Environment, Enhancing Our Community of the City's 'Six Pillars' Strategic Plan and provincial policies including the Provincial Policy Statement, the Greenbelt Plan and the Growth Plan for the Greater Golden Horseshoe.

Public health and safety are fundamentally linked to environmental health, and human activities are being intrinsically linked to recent climate change, and are most often directly responsible for air, soil and water pollution, which rank among Canadians' main environmental concerns. Municipalities can have direct control, or influence over many sources of pollution that affect public health and climate change, and can take actions that will lead to improvements in the quality of the natural environment and its resources through sustainable planning and corporate operations and programs. The city recognizes climate change is a shared responsibility and will work with municipal partners, conservation agencies, residents and businesses to establish strategies to mitigate and adapt to climate change.

The City shall prepare an Environmental Master Plan that will define a sustainable environmental framework within its spheres of responsibility in areas of health and safety, education, corporate, programs and services, transportation, community (land use) planning, waste management, water use, the natural heritage system and urban green space. The goal, objectives and actions of the EMP must translate into





# Natural Heritage & Environmental Management





Village of Churchville – Credit River

responsible, achievable, educational and fiscally responsible environmental programs and activities for the City departments and the land use development program. The City shall also prepare other strategic documents that will support and implement this sustainable environmental framework including other master plans, sustainable green development guidelines, etc. as appropriate.

To ensure that environmental considerations are evaluated equally with cultural, social and economic development concerns within the context of this Official Plan, the Natural Heritage and Environmental Management section of this Plan applies to development in general and all land use designations within the Official Plan.

The City of Brampton identifies Natural Heritage Features and Areas on Schedule "D". They are designated as follows:

- Valleylands/Watercourse Corridors
- Woodlands
- Wetlands (Provincially Significant Wetlands and Other Wetlands)
- Environmentally Sensitive/Significant Areas
- Areas of Natural and Scientific Interest
- Provincial Greenbelt

Mapping of the heritage features and areas on Schedule "D" is based on data obtained from the various agencies (including Toronto and Region Conservation Authority, Credit Valley Conservation Authority, Region of Peel and Ministry of Natural Resources), recent planning and environmental studies (eg. North West Brampton Environment and Open Space Study) and supplemented by aerial photographs and field checks as appropriate. Refinement of the boundaries of the natural heritage features and areas may be made when subwatershed studies and other environmental studies are prepared as part of the development approval process.

An important aspect of environmental planning and management is protecting public health and safety through eliminating, minimizing and mitigating the potential risks associated with natural and man made hazards. This would be achieved through a proactive and precautionary approach to land use planning, in tandem with a process of risk identification, monitoring and management implemented in accordance with the Provincial Emergency Management Act.

The City recognizes that public and private stewardship is a natural step after the protection of natural heritage features and linkages through new development. Being good neighbours to give nature a helping hand requires the cooperation and participation of the municipality, the residents, the business community, Conservation Authorities and conservation organizations working together to achieve long term ecosystem health and biodiversity.



#### **Objectives**

It is the objective of the Natural Heritage and Environmental Management policies to:

- a) Maintain the City of Brampton as a leader in environmental planning;
- b) Proactively seek strategic partnerships and collaborations with the community, business, conservation groups and other agencies to deliver sustainable environmental strategies, policies and programs for a healthy City.
- c) Ensure that land use planning contributes to the protection, improvement and restoration of land and water resources and that all new development, including intensification, shall have a minimum impact on the natural environment;
- d) Pursue and implement sound stormwater management practices and sustainable management practices which will ensure protection from flooding and erosion, maintain and where feasible improve and restore groundwater quantity, improve water quality and provide recreational opportunities in the city's rivers, creeks, headwater areas and lakes;
- e) Maintain and, where possible, improve and restore surface and ground water resources in sufficient quality and quantity to meet existing and future uses and ecological requirements on a sustainable basis;
- Retrofit existing development using sustainable best management practices, as feasible, and undertake remediation and restoration of degraded natural features and systems;
- g) Promote sustainable management practices and green building and site design standards that achieve environmentally sustainable development;
- h) Ensure that land use decisions promote land, water and energy conservation and support the efficient use of these resources:
- i) Recognize the environmental/ecosystem benefits, habitat function, microclimates, urban design and general aesthetics that the City's woodland and urban forest provides and in this regard maximize the protection, retention, restoration, enhancement and linkages between existing woodlands, trees, hedgerows to other natural heritage and other vegetative features such as valleys, watercourses, wetlands etc. within the City;





OMB Decision PL120151 February 5, 2015 Objective j)



North West Brampton Subwaterheds (Huttonville/Fletchers's/ Credit River Creeks)

## Natural Heritage & Environmental Management

City of Brampton Official Plan 2006 September 2020 Consolidation

#### Objectives (cont'd)

- j) Identify, protect, and restore or where possible, enhance fish and wildlife populations, habitat and corridors within the City with a goal towards ensuring no net loss and achieving a net gain;
- k) Ensure that all new development including infill is protected from unacceptable levels of environmental pollution and nuisance;
- l) Protect the community from potential natural and man-made hazards and reduce the risk of the loss of human life and property damage;
- m) Foster a culture of conservation that advocates the application of practical and progressive energy, soil, water and air conservation and integrated waste management standards and programs;
- n) Undertake and/or support monitoring programs that are designed to provide background data, and review and analyze current engineering/design measures implemented to mitigate the impacts of urban development on the natural heritage system;
- o) Work with the Province, Conservation Authorities and adjacent municipalities to address long tem health and biodiversity of the natural heritage system within the subwatersheds that traverse Brampton;
- p) Promote and encourage both private and public partnerships to undertake stewardship efforts of both the natural heritage and recreational open space systems; and,
- q) Work in partnership with the Region of Peel and conservation authorities to secure natural heritage features and areas in public ownership.

#### 4.6.1 Watershed Plans and Subwatershed Studies

To ensure that environmental planning decisions are made in accordance with an ecosystem approach and sustainable development principles, the results of watershed plans, including watershed strategies, and subwatershed studies will form the basis for development. Watershed plans include all of the lands drained by a major river and its tributaries. Watershed strategies and plans are prepared to address the protection of the natural heritage system including source water protection, fisheries management, greenlands securement, terrestrial ecosystem modelling, etc. Subwatershed studies include all of the lands within one tributary of the watershed.

OP2006-43

Watershed boundaries often cross municipal boundaries. As such, watershed plans and strategies are usually initiated by Conservation Authorities with participation from the affected Regional and local municipalities, and provincial ministries and the public, as appropriate. The boundaries of subwatersheds are more local and therefore are usually initiated by the local municipalities with participation from the Region and the





area Conservation Authority. Planning decisions that are made based on the results of watershed plans and strategies and subwatershed studies provide a comprehensive, systems based approach to all aspects of land use planning and result in environmental decisions that consider cumulative impacts.

Subwatershed studies examine and make recommendations on three key components, the natural heritage system, planning storm water management and an implementation and monitoring plan. Some of the key principles of subwatershed studies are to develop a long term vision for the environmental resources of the watercourse and tributary(ies) of an area, to ensure that long term cumulative impacts to the environment are avoided and to support an adaptive environmental management approach to development.

Based on the results of subwatershed plans, the City of Brampton is committed to ensuring the protection, enhancement and restoration of the natural heritage features, functions and linkages to ensure long term ecosystem health. The analysis of compliance and long term monitoring information and data will assist the City and the Conservation Authorities in reviewing and defining engineering, stormwater management and sustainable management practices, and design and landscaping requirements for development to ensure that urban impacts are being appropriately mitigated. The ecosystem approach to environmental planning has been adopted by a number of municipalities and is consistent with the Provincial Policy Statement related to planning in a coordinated, integrated and comprehensive manner.

#### **Policies**

- 4.6.1.1 Watershed plans and subwatershed studies will identify surface water features, ground water features, hydrogeologic functions, soil and geological conditions, fluvial sediment transport regimes and natural heritage features and areas which are necessary for the ecological and hydrological integrity of the watershed including the identification of sensitive and vulnerable surface and ground water features. Development and site alteration will be restricted in or near sensitive and vulnerable surface and ground water features such that these features and their related hydrologic, hydraulic and geomorphic functions and water quality will be protected, improved or restored.
- 4.6.1.2 Where a watershed plan exists, the subwatershed study will generally be in conformance with the goals, objectives and recommendations of the Watershed Plan.
- 4.6.1.3 The City will also support the preparation of a landscape scale analysis that examines natural features, functions and linkages that extend across and beyond subwatershed boundaries.

OP2006-43

# Natural Heritage & Environmental Management





- 4.6.1.4 The City shall, prior to the approval of an Official Plan Amendment implementing a development concept for a new secondary plan area, require that a subwatershed study be undertaken for the affected subwatersheds. Such subwatershed studies shall be comprehensive documents subject to the participation and the approval of the appropriate agencies and include a discussion of the impact or potential impact on water quality and quantity including impacts on private well supplies from alternative development scenarios, the relationship of the study area to the watershed, and proposed mitigation measures. In this regard, an approved subwatershed study is a prerequisite before the approval of a secondary plan.
- 4.6.1.5 All applications for development within a subwatershed area will generally conform to the recommendations of the approved subwatershed study.
- 4.6.1.6 Subwatershed studies will make recommendations for the protection, restoration and enhancement of natural features, functions and linkages, and identify compliance and long term monitoring requirements to review and analyze the individual and cumulative impacts of development.
- 4.6.1.7 In the preparation of subwatershed studies, specific sequencing requirements related to the preparation and finalization of supporting component reports (eg. transportation, land use etc.) and/or monitoring requirements may be imposed before the subwatershed study will be approved.
- 4.6.1.8 In rare occasions, subwatershed studies and/or environmental reports are prepared well in advance of development of an area. In such instances, the City of Brampton may undertake updates to subwatershed studies, Environmental Implementation Reports and/or other studies that direct development be reviewed as required to include current recommendations, scientific advancements, new assessment tools and sustainable Management Practices provided in higher level approved reports, i.e. watershed plans and strategies, including monitoring, before development proceeds in an area. In cases where planning decisions are likely to have a significant immediate or cumulative impact, the need to update a subwatershed study shall be determined jointly with relevant agencies and the Region of Peel prior to further development proceeding in an area.

4.6.1.9

OP2006-74

Adjacent municipalities will be consulted on subwatershed studies when there is likely to be potential impact on upstream and/or downstream watercourses and natural features, functions and linkages. Subwatershed studies shall be prepared to ensure that potential impacts from new development on downstream watercourses, including those related to water quality, erosion and flooding, are adequately mitigated and addressed.

Natural Heritage & Environmental Management





#### 4.6.2 Environmental Implementation Reports

Environmental Implementation Reports (EIRs) or Master Environmental Servicing Plans (MESPs) are detailed environmental studies that may be required during the master planning process to ensure compliance with the relevant higher order studies (for example watershed and subwatershed studies, Habitat Improvement Plans etc.). Master Environmental Servicing Plans usually require more design details in terms of environmental protection, stormwater management, and functional servicing than Environmental Implementation Reports. In addition, Master Environmental Servicing Plans generally require a detailed implementation strategy in terms of compliance with higher order plans, restoration and/or mitigation measures, phasing, interim measures, participating owners etc.

The City of Brampton requires that the development of secondary plans proceed through the preparation of Community Block Plans and often there are a number of Community Block Plans within a secondary plan area. Environmental Implementation Reports (or Master Environmental Servicing Plans) are often completed at the Community Block Plan scale. There are numerous component studies completed to support an Environmental Implementation Report (or Master Environmental Servicing Plans) including Environmental Impact Studies and Storm Water Management Reports. In order to receive approval of a Community Block Plan, an Environmental Implementation Report (or Master Environmental Servicing Plans as appropriate) must be prepared to the satisfaction of the City of Brampton in consultation with the area Conservation Authority and the Region of Peel.

#### **Policies**

- 4.6.2.1 Environmental Implementation Reports (EIRs) (or Master Environmental Servicing Plans (MESPs) as appropriate) shall be required to address the impacts of development on the natural environment and to implement the recommendations of subwatershed studies. EIRs shall be completed to the satisfaction of the City of Brampton in consultation with the relevant agencies prior to the approval of a community block plan.
- 4.6.2.2 Environmental Implementation Reports (or Master Environmental Servicing Plans as appropriate) will include but are not limited to:
  - (i) Inventories and analysis of the natural heritage features, functions and linkages including vegetation, fish and wildlife habitat, topography, soils, groundwater and surface water hydrology, fluvial geomorphic processes, and natural hazards including flooding, erosion and meander belt width, slope stability etc;



Natural Heritage & Environmental Management



- (ii) An analysis of the individual and cumulative environmental effects that are expected to occur as a result of the proposed development and future uses;
- (iii) The consideration and evaluation of alternatives including land use, engineering, subdivision design and infrastructure, and mitigation, enhancement and restoration measures; and,
- (iv) A commitment to implementing Adaptive Environmental Monitoring (AEM) including measures for compliance and long term monitoring and the ongoing management of measures for the protection, maintenance, and enhancement of natural features, functions and linkages to achieve long term ecosystem health.
- 4.6.2.3 Environmental Implementation Reports (or Master Environmental Servicing Plans (MESPs) as appropriate) will be prepared to the satisfaction of the City of Brampton in consultation with the local area Conservation Authority and the Region of Peel. Adjacent municipalities will be consulted if there is likely to be potential impact on downstream watercourses. An Environmental Implementation Report (or Master Environmental Servicing Plan as appropriate) shall be prepared to ensure that potential impacts from new development on downstream watercourses, including those related to water quality, erosion and flooding, are adequately mitigated and addressed.
- 4.6.2.4 In some instances, the City in consultation with the area Conservation Authority may determine that a scoped Environmental Implementation Report (or Master Environmental Servicing Plan as appropriate) is appropriate.
- 4.6.2.5 In evaluating an Environmental Implementation Report (or Master Environmental Servicing Plan as appropriate), due consideration shall be given to the potential impacts on the integrity of the natural heritage features, functions and linkages including potential residual impacts after the application of mitigation measures or other controls and regulations which form part of the Development Agreement.
- 4.6.2.6 An Environmental Implementation Report (or Master Environmental Servicing Plan as appropriate) shall identify and consider the features and functions of lands adjacent to identified natural heritage features to determine whether protection and/or management of the adjacent lands is appropriate.







- An Environmental Implementation Report (or Master Environmental Servicing Plan as appropriate) may be required for any development beyond the adjacent lands if it has been determined by the City, in consultation with the local conservation authority that the proposed development may have a potential impact on the natural heritage feature or area. The scope of the Environmental Implementation Report (or Master Environmental Servicing Plan as appropriate) will be determined based on the policies in Sections 4.6.2.1, 4.6.2.2, 4.6.2.3 and 4.6.2.4.
- 4.6.2.8 Should the proponent of a development be unable or unwilling to provide an Environmental Implementation Report (or Master Environmental Servicing Plan as appropriate) and therefore inadequate protection of the environmental feature in the opinion of Council, the application for development will be refused.
- 4.6.2.9 The policies of this section shall not affect an undertaking authorized pursuant to the provisions of the *Environmental Assessment Act*.

#### 4.6.3 Storm Water Management

The City recognizes that rainwater and snowmelt are valuable natural resources. Within an urban environment, the runoff from these waters, referred to as stormwater, must be managed to protect and maintain surface and ground water quality and quantity, the ecological health and diversity of natural areas and fish and wildlife habitat and the integrity of municipal infrastructure.

To ensure the health of the watersheds and subwatersheds within Brampton and in downstream municipalities, storm water management is required for all new development areas and infill and redevelopment projects to control both the quality and quantity of storm water run off based on a hierarchy of wet weather practices. There are significant benefits in implementing effective storm water management techniques such as reducing erosion of valleylands and watercourses, avoiding downstream flash flooding, reducing siltation and sediment loading, ensuring that there is no destruction of aquatic, plant and animal populations, and minimizing costs related to maintenance and restoration.

#### **Policies**

4.6.3.1

OP2006-43

OP2006-43

The City of Brampton is responsible for the installation and maintenance of storm sewers, stormwater management facilities and related infrastructure. The City will prepare a Stormwater Management Master Plan to set objectives and to provide an overall plan for the design, installation and maintenance of the stormwater management



Fletchers Meadow Stormwater Management Pond



Mahogany West Pond – Mavis Road & Steeles Avenue

# Natural Heritage & Environmental Management







Hulme McClure Stormwater Management Pond

PL121100, December 4, 2015

OMB Order August 28, 2013 PL080248 Section 4.6.3.4

Natural Heritage & Environmental Management

City of Brampton Official Plan 2006 September 2020 Consolidation system in the City based on a hierarchy of wet weather practises, beginning with source controls, and last end of pipe solutions.

- 4.6.3.2 Storm water management facilities will be provided in accordance with the requirements of approved studies (i.e. Subwatershed Studies, Environmental Implementation Reports, Master Environmental Servicing Plans, Functional Servicing Reports, stormwater management master plan etc.). The City will assess alternatives for stormwater quantity and quality control and Sustainable Management Practices with regards to the following:
  - (i) Location of storm water management facilities with a preference for at source controls, low impact development concepts where feasible and compatible with planning and engineering objectives;
  - (ii) Impact of maintenance and jurisdictional costs for wet and/or dry ponds and other storm water management facilities to the City; and,
  - (iii) Minimize the number of ponds in any subwatershed area, without compromising the benefits of stormwater management.
- 4.6.3.3 The City shall, prior to the approval of any site specific development proposal, require the approval of a functional servicing report and a storm water management plan which implements a management concepts endorsed by a subwatershed or other environmental study (EIR, MESP) as applicable. The functional servicing report and the stormwater management plans should be prepared in accordance with the Ministry of Environment's (MOE's) Stormwater Management Planning and Design Manual, 2003. In the Central Area, infiltration at source is encouraged to minimize the amount of stormwater that needs to be conveyed.
- 4.6.3.4 The development of stormwater management facilities within significant natural heritage features and their buffers shall be subject to the demonstration that there will be no negative impact on the feature or its ecological function. Where reasonably feasible, stormwater management ponds should be situated adjacent to the valley and watercourse corridors, and open space areas rather than in separate, single purpose blocks.
- 4.6.3.5 Where stormwater management facilities are proposed adjacent to natural heritage features, an Environmental Impact Study should be required to be undertaken to demonstrate that there will be no adverse impact on the feature or its ecological function in accordance with the policies in Section 4.6.6 Natural Heritage System. These facilities (i.e. quantity, quality, infiltration, etc.) should be oriented, designed and constructed to contribute to and complement the adjacent natural heritage features,





functions and linkages. These facilities shall be naturalized to complement the adjacent natural features and area.

Stormwater management ponds proposed to be located within the Provincial Greenbelt area shall be designed and constructed in accordance with Section 4.2.3 of the Greenbelt Plan.

- 4.6.3.6 The City shall ensure that storm sewers are economically and technically designed to operate on a gravity system and have a positive outlet utilizing natural drainage features, where appropriate. Drainage diversions may only be considered if assessed and found to be acceptable in subwatershed and environmental studies, and supported by area Conservation Authorities.
- 4.6.3.7 Storm water management facilities shall be designed as major landscaped features based on the City of Brampton's Storm Water Management Planting Guidelines and as integral components of the City's open space system. Similarly, the street pattern shall ensure significant frontages of the storm water management facilities on adjacent streets to promote views and reinforce their focal nature within the community.
- 4.6.3.8 The City shall promote the use of Sustainable Management Practices (SMPs) to achieve a "best fit" of design and technology to promote environmentally sustainable development. To this end and the extent practicable, the City encourages the use of naturalized, "green" at-source measures to mitigate the effects of storm water quantity and quality impacts on both surface and groundwater resources.
- 4.6.3.9 The City shall endeavour to ensure that all construction sites utilize the most up-to-date practices to minimise the introduction of silt and debris into natural watercourses including siltation fences and traps, sediment ponds, and the application of fast growing grass or related seed to earth mounds or bare-earth areas. In authorizing the grading or pre-servicing of construction sites, the City shall require agreements to ensure proper construction practices including limited exposure of top and/or subsoils.
- 4.6.3.10 In implementing Sustainable Management Practices, the City will promote consideration of the concepts of low impact development, and sustainable and green technology, and current standards of the City, relevant CA and MOE to address the quantity and quality of storm water run-off released to any natural heritage feature, including a valley corridor or watercourse.
- 4.6.3.11 The City shall consult and cooperate with the Department of Fisheries and Oceans Canada, Ministries of Natural Resources, Environment and Transportation, the Conservation Authorities or any other agency as necessary in determining the required measures to implement an environmentally conscious storm water management network.



Stormwater Infiltration Opportunities



Danimar Stormwater Management Pond

## Natural Heritage & Environmental Management





OMB Order February 5, 2015 PL120151 Section 4.6.3.13



McClure Channel – Opportunity for Stormwater Recharge

- 4.6.3.12 The developer shall be required to contribute to a perpetual maintenance fund for the upkeeping of stormwater management ponds.
- 4.6.3.13 The City shall identify opportunities to retrofit existing development using sustainable best management practices, and to remediate and restore degraded watercourse channels as appropriate.

#### 4.6.4 Groundwater Resources

Groundwater resources are critical components of the water related ecosystem by contributing critical baseflows to watercourses, streams, lakes and wetlands and associated fish habitat, and providing an important service to land uses dependent on private wells. Recognizing the interconnected nature of the land and water related ecosystem, it is the responsibility of the Region and the local municipality to maintain and protect the quality and quantity of groundwater in accordance with the Provincial Policy Statement.

Watershed Plans and Subwatershed Studies will assess groundwater resources and it is critical that development only proceeds in accordance with the approved plans to ensure that there is minimal impact on both the quality and quantity of groundwater resources.

#### **Policies**

- 4.6.4.1 The City of Brampton will actively participate in any studies conducted by Conservation Authorities or other agencies to monitor the quantity and quality of groundwater resources within Brampton's watersheds.
- 4.6.4.2 By implementing development based on approved Watershed Plans and Subwatershed Studies, the City shall ensure that development proceeds in a manner that is sensitive to known significant groundwater recharge areas.
- 4.6.4.3 To protect and maximize groundwater recharge, where feasible the City will implement stormwater management and Sustainable Management Practices to minimize changes to pre-development water budgets.
- 4.6.4.4 The City shall discourage land uses or agricultural practices, which exert impacts on groundwater resources that are not sustainable.
- 4.6.4.5 To ensure the protection of groundwater resources, the City shall consult and cooperate with the Conservation Authorities, the Region of Peel, and other public agencies as necessary.







4.6.4.6 The City shall encourage the development of programs to ensure the long term protection of groundwater resources such as well-head protection, and the function of recharge and discharge areas and wetlands.

#### 4.6.5 Soils Conservation

Soil conservation is not only important from the perspective of conserving topsoil as a resource, but to prevent wind and water related soil erosion from impacting the water ecosystem, including watercourses and fish habitat. Ecosystem impacts to water quality and aquatic populations can be compounded if the soils from construction sites or cultivated farm fields are contaminated.

#### **Policies**

- 4.6.5.1 The City may enact and enforce Topsoil and Fill By-laws to assist in controlling erosion and siltation.
- 4.6.5.2 Prior to initiating any grading on a subdivision construction site, the proponent is required to obtain a topsoil removal permit and to enter into a pre-servicing and grading agreement with the City. This agreement will identify any requirements related to the timing and extent of top-soil stripping and stockpiling.
- 4.6.5.3 Prior to initiating any grading or servicing of a site not subject to a current development application, the City may require that the proponent obtain site plan approval which will include a grading plan and a sediment/erosion control plan. These plans will meet the requirements of the City, the Conservation Authority with jurisdiction and any other appropriate agency and will set out the measures to be taken with respect to the prevention of soil erosion through all phases of the construction and development process.
- 4.6.5.4 The City requires storm water management, Sustainable Management Practices and sediment and erosion control measures be implemented that detain and treat sediment laden storm water and promote infiltration of clean water.
- 4.6.5.5 To minimize the length of time that soil and topsoil piles are exposed to the elements, the City will encourage stabilization measures to be implemented during the construction phase.
- 4.6.5.6 Agricultural practices, which are conscious of soil conservation methods, and result in the maintenance and enhancement of surface and ground water quality, will be encouraged.



Natural Heritage & Environmental Management





Wetland Esker Lake North

OMB Order February 5, 2015 PL120151

Natural Heritage & Environmental Management

City of Brampton Official Plan 2006 September 2020 Consolidation 4.6.5.7 The City shall consult and co-operate with the appropriate Provincial Ministries and other agencies as necessary with respect to issues pertaining to soil resources.

#### 4.6.6 Natural Heritage System

A natural heritage system is made up of natural heritage features and areas, linked by natural corridors which are necessary to maintain biological and geological diversity, natural functions, viable populations of indigenous species and ecosystems. Land use planning in the City of Brampton needs to consider not only natural heritage features, but also the functions and linkages they provide, including those of adjacent lands. This policy is intended to promote a systems approach to identify, protect, enhance and restore the natural heritage system in the City.

Brampton is traversed by the numerous river and valley corridors of the Credit River, Fletcher's Creek, Etobicoke Creek, Mimico Creek and Humber and West Humber River watersheds that connect the City to some of Ontario's most significant environmental features, including the Niagara Escarpment, Oak Ridges Moraine and Lake Ontario. These watercourses and valleys form the backbone of the City's open space network. Connected to these significant natural corridors are woodlands, wetlands, headwater drainage areas and hedgerows, as well as the City's parkland, open space, green infrastructure and cultural heritage systems. Brampton's natural heritage system covers approximately 4600 hectares (ha) or 17% of the municipal land base and 2200 ha are currently in public (City and Conservation Authority) ownership.

In conjunction with the conservation authorities, the City's environmental management programs are focused on remediation and restoration of natural areas that have been fragmented and influenced by agricultural land use and farming activities for over 150 years. Brampton's valley and watercourse corridors and terrestrial features are protected from development, and it is our goal to ensure that the associated impacts of municipal infrastructure and human uses that must occur within natural features are addressed through environmentally sensitive construction, management, mitigation, and maintenance practices.

The Conservation Authorities have developed terrestrial and natural heritage strategies and models that will identify a network of natural areas that contribute to a healthy, functioning ecosystem, and priorities for protection and restoration to ensure a healthy, self-sustaining natural heritage system on a watershed basis. Toronto and Region Conservation Authority have developed the Terrestrial and Natural Heritage System Strategy (TNHSS) and Credit Valley Conservation Authority's Terrestrial Ecosystem Enhancement Model (TEEM). CVC is also developing a TEE to be applied to urban systems (Urban TEEM) that is appropriate for municipalities such as the cities of Brampton and Mississauga, and which can be used across watershed jurisdictions. The City will encourage and support the Conservation Authorities in developing an urban natural heritage





system strategy and model that can be implemented through watershed, subwatershed and environmental studies and development applications, as appropriate.

The features and areas that make up the natural heritage system within the City of Brampton are:

- Valleylands and Watercourse Corridors
- Woodlands
- Wetlands (Provincially Significant and Other Wetlands)
- Environmentally Sensitive/Significant Areas
- Areas of Natural and Scientific Interest (ANSI)
- Fish and Wildlife Habitat
- Greenbelt Plan Natural System

Some of these features and areas are mapped on Schedule "D" as appropriate. Identification and refinement of these natural heritage features and areas will be made as and when watershed plans, subwatershed studies, natural heritage system studies and other environmental studies are prepared. As well, the City is committed to ensuring the conservation of these natural features, functions and linkages through the application of environmental buffers, setbacks and linkages, the securement of natural heritage areas, and the management of non-native invasive species.

Specific policies are established for each of these natural heritage features and areas (See Section 4.6 7 to 4.6.13), but there are also a number of general policies that are applicable to all features/areas as set out in this section.

The City will develop environmental strategies and programs in conjunction with external agencies with regard to current environmental planning, conservation and management approaches to support the protection, restoration and enhancement of the natural heritage system and ecosystem functions.

The Region of Peel Official Plan has established a Greenlands System to express the Region's vision for the protection of the natural environment. The Greenlands System consists of three components, i.e., Core Areas, Natural Areas and Corridors, and Potential Natural Areas and Corridors, with the Core Areas being accorded with the highest importance in their protection to provide favourable conditions for uninterrupted natural systems and maximum biodiversity. The extent of the Core Areas of the Greenlands System is shown generally on Schedule "A" of the Region of Peel Official Plan (see Appendix B). Brampton will continue to support the protection of the Greenlands System in strengthening the integrity and long term sustainability of the ecosystem.

OP2006-43

Natural Heritage & Environmental Management

Orampton.	
Ow Future	

#### **Policies**

4.6.6.1

The precise boundaries and alignments of natural heritage features and areas as indicated on Schedule "D" will be determined site specifically on the basis of the policies of this Plan and in consultation with the appropriate Conservation Authority.

OMB Order February 5, 2015 PL120151 4.6.6.2

4.6.6.3

4.6.6.4

4.6.6.5

The City will develop environmental strategies, programs and models in conjunction with the conservation agencies with regard to current environmental planning, conservation and management approaches to support the protection, restoration, and linkage or where possible enhancement of the natural heritage system and ecosystem functions.

The extent of the City's natural heritage system will be evaluated and

OMB Order August 28, 2013 PL080248 identified through a watershed plan, subwatershed studies (see Section 4.6.1) Environmental Implementation Reports /Studies (see Section 4.6.2) and natural heritage system studies prepared through the City's development approval process and in consultation with the relevant agencies. A review of the adjacent land should also be undertaken as part of these studies. Natural hazards must be adequately addressed in accordance with Provincial natural hazards standards and Regulatory requirements. The results of these studies may refine the extent of natural heritage features designated on Schedule "D". If a particular area is not subject to a broad level planning exercise (for example a Secondary Plan), refinement of boundaries of natural features and concerns for the adjacent lands may be determined on a site by site basis through an Environmental Impact Study subject to the approval of the City in consultation with the relevant Conservation Authority.

OMB Order February 5, 2015 PL120151 Section 4.6.6.4 Section 4.6.6.5 Further to policy 4.6.6.3, the required comprehensive environmental study will assess the potential impacts of a development proposal within and/or adjacent to the natural heritage system, to define requirements to eliminate, minimize and mitigate impacts and to assess opportunities for restoration and linkages or where possible, enhancement.

Any such refinements to the boundaries of features or their buffers

will not require an amendment to Schedule D.

For development applications, including redevelopment and intensification, with the Built Boundary, the City will seek opportunities to manage, restore, connect and where possible, enhance existing open space and natural areas, as feasible.

4.6.6.6 In cases where further approved studies, conducted in accordance with the Conservation Authorities, the Region of Peel, and relevant agencies, have evaluated a natural heritage feature or area identified on Schedule "D" to be not significant, the natural heritage feature may be

# Natural Heritage & Environmental Management



4.6.6.10



reverted to the relevant adjacent land use designation without the need for an amendment to this Plan except in the case of a feature that is within the Core Areas of the Regional Greenlands System.

4.6.6.7 The City shall consult and cooperate with the Conservation Authorities, the Ministry of Natural Resources, Ministry of Environment, or any other municipality and agency as necessary to identify, inventory, monitor and manage the local natural heritage system.

OP2006-43 Section 4.6.6.7

4.6.6.8 Development and site alteration shall not be permitted on lands adjacent to the natural heritage features and areas identified on Schedule "D" unless an Environmental Implementation Report and/or Environmental Impact Study has been prepared having regard for the concerns of the relevant conservation authority, as well as other agencies, to the satisfaction of the City and the report and/or study has demonstrated that there will be no negative impacts on the significant natural features or their ecological functions.

4.6.6.9 For the purposes of this policy, adjacent lands are those lands contiguous to a specific natural heritage feature or area where it is likely that development or site alteration would have a negative impact on the feature or area. The extent of the adjacent lands shall be determined in consultation with the Conservation Authorities having regard for the Province's Natural Heritage Reference Manual.

- The City shall seek opportunities, where feasible, through development or redevelopment, to buffer adjacent natural areas and identify opportunities to provide or enhance connections.
- 4.6.6.11 The City will support compatible, small scale urban agriculture, agricultural-related and secondary uses within existing agricultural areas of the Open Space system and adjacent lands.
- 4.6.6.12 Existing agricultural uses are permitted to continue within the City's natural heritage system.
- 4.6.6.13 On lands subject to a development application where any natural feature or area designated on Schedule "D" is damaged, destroyed or removed, there will be no adjustment to the boundary or redesignation of these features or areas in the Official Plan. The applicant will be required, as a condition of development approval, to prepare a site restoration plan for the damaged or destroyed feature and undertake the restoration prescribed in the plan, to the satisfaction of the City.

OMB Order August 28, 2013 PL080248

OMB Order February 5, 2015 PL120151 Section 4.6.6.10

OP2006-43 Section 4.6.6.11

## Natural Heritage & Environmental Management





#### Restoration Area

4.6.6.19

- 4.6.6.14 Restoration areas are lands and waters that have the potential to be enhanced, improved or restored to a natural state, contributing to the enhancement of the City's natural heritage system. It is the policy of this Plan that restoration areas will be added to the natural heritage system over time in accordance with the guidance provided in watershed plans, subwatershed studies, natural heritage system studies and site specific studies where such lands and waters will be shown or described conceptually until appropriate restoration or enhancement opportunities are identified.
- 4.6.6.15 Restoration and enhancement opportunities will be identified through the conservation, restoration and land securement programs of public agencies and through private land stewardship.
- 4.6.6.16 Development and site alteration within restoration areas may be permitted provided that it is demonstrated that there will be no negative impacts on the natural heritage system features and areas or their ecological functions. This will be determined through the required environmental studies to be completed as part of the development approvals process, such as Environmental Implementation Reports, Environmental Impact Studies etc. in order to identify areas suitable for development and site alteration.
- 4.6.6.17 Where restoration opportunities are identified through the development approvals process in accordance with studies (determining that natural heritage system restoration or enhancement is appropriate), these lands and waters will be added to the natural heritage system and placed in a protective zone category through block plan, subdivision and site plan approvals.
- 4.6.6.18 Once identified for protection, restoration areas will be protected from development and managed so as to establish natural conditions and self-sustaining natural vegetation. When such lands and waters have been restored, they may be designated on Schedule "D" in accordance with a specific natural heritage policy of the Plan.
  - The City shall strive to achieve no net loss and if possible, a net gain, in natural heritage features and areas. In some instances where studies demonstrate that development and site alteration will have no net loss on a natural heritage feature and/or area, and removal is permitted by this Plan, the compensation for the feature and/or area that is no longer retained as part of the natural heritage system may be requested and subject to approval, compensation may be provided at another appropriate location to maximize the benefits to the natural heritage system.

OMB Order August 28, 2013 PL080248

## Natural Heritage & Environmental Management





4.6.6.20 Removal of natural heritage features and areas from the City's natural heritage system should be avoided and must be justified by a watershed plan, subwatershed study, Environmental Implementation Report or natural heritage system study in consultation with the Conservation Authorities and other relevant agencies, and in accordance with the policies in Sections 4.6.6.14, 4.6.6.16 and 4.6.6.17. These studies will demonstrate to the satisfaction of the City in consultation with the Conservation Authorities that there will be no net loss, and if possible a net gain, in natural heritage system values and ecological functions.

OMB Order August 28, 2013 PL080248

- 4.6.6.21 The added lands will at least equal the removed lands in area and quality.
- 4.6.6.22 The added lands should abut other portions of the City's natural heritage system, and preferably should be within the subject lands, or within other suitable lands, preferably restoration areas as feasible and identified to the satisfaction of the City and other relevant agencies.
- 4.6.6.23 The City will promote a naturalistic approach to restoration, enhancement and landscaping through native species selection (i.e. trees, shrubs and herbaceous vegetation), and planting densities and layouts to ensure long term biodiversity, community aesthetics and community objectives.
- 4.6.6.24 Prior to the approval of a development application, ownership of natural features must be determined to the satisfaction of the City. The City will discourage the fragmentation of ownership of natural features, including setbacks and conservation buffers.
- 4.6.6.25 To encourage the conservation of the natural heritage system, the City may consider such implementation procedures as a landowner cost share agreement, density bonusing or density transfers in accordance with Section 5.12 of the Official Plan.
- 4.6.6.26 The City will work in partnership with the Region of Peel, Conservation Authorities, and developers and private landowners to ensure that natural heritage features are acquired and/or secured in public ownership, to the extent practical. The City will promote and encourage public and private partnerships to undertake stewardship efforts to maintain the long term health and biodiversity of the natural heritage system.





OP2006-43

4.6.6.27 The City will support environmental education and encourage public and private partnerships to promote and undertake stewardship efforts to maintain the long term health and biodiversity of the natural heritage system.

4.6.6.28 The City will consider the following planning principles in the design of all development to assist in the protection, enhancement and restoration of significant natural heritage, surface water and ground water features:

- (i) Maintenance of the landforms and physical features of the site in their natural state to the greatest extent practicable, in accordance with the policies of this plan;
- (ii) Protection, enhancement and restoration of streams, ponds, marshes, valleylands and woodland habitats for both fish and wildlife;
- (iii) Maintenance, enhancement and restoration of the features and functions of watercourses and drainage features consistent with natural geomorphic, hydrologic and fish habitat processes;
- (iv) Protection of the quantity and quality of groundwater and surface waters and their quality from contamination by domestic effluent and by activities associated with the development;
- The need for careful siting of dwellings and additional landscaping pursuant to the provisions of zoning by-laws and development agreements;
- vi) The City shall seek the gratuitous dedication of watercourse and valley corridors and an adequate buffer and/or setback to the City or the Conservation Authority to ensure that these lands shall be conserved in perpetuity from development, to protect their ecological features, functions and linkages including natural hazard management (eg. flood control, slope stability, erosion); and ecosystem biodiversity (corridor integrity, fish and wildlife habitat, etc.) to maximize the ecological quality of the natural features; and,
- vii) That the general public have access to significant scenic vistas and physical landforms by means of public open space holdings, as appropriate.

OMB Order August 28, 2013 PL080248

Natural Heritage & Environmental Management

OMB Order

August 7, 2015

Section 4.6.6.32

PL120151



4.6.6.29 The City supports the protection, enhancement and restoration of the Region of Peel Greenlands System through the policies of this Plan and the identification of these features in Appendix B. The precise boundaries and extent of these features/areas will be determined through the development approvals process as stated in Sections 4.6.6.1, 4.6.6.2 and 4.6.6.3.

Development on lands within or adjacent to the Greenlands System will be subject to the policies of this section concerning the Natural Heritage System and/or the policies for the relevant natural heritage features and areas in Section 4.6.7 to Section 4.6.13. Development and site alterations are generally not permitted within the Core Areas of the Greenlands System with some exceptions as defined in the Region of Peel Official Plan.

- 4.6.6.30 Natural heritage features and areas including associated setbacks and conservation buffers shall be zoned as a separate classification in the implementing Zoning By-law as part of a specific development proposal. Existing uses will be recognized as legal non-conforming, where appropriate, despite the designation on Schedule "D".
- 4.6.6.31 The City will consult, partner and support the efforts of provincial agencies, municipalities, conservation authorities and conservation organizations in carrying out invasive species management programs and activities.
- 4.6.6.32 Natural heritage features which are to be dedicated to the City shall be assessed and remediated as necessary prior to their dedication, such that there will be no adverse effects (as defined in the PPS, 2014) including the removal of human-made material such as garbage, debris and fences, but not including considerations related to invasive species unless in accordance with environmental studies undertaken pursuant to Sections 4.6.1 and 4.6.2.

4.6.6.33 The City shall require the use of native species plantings at municipal facilities and along transportation routes and infrastructure corridors where feasible and appropriate.

OP2006-43





Credit River

OP2006-43

### 4.6.7 Valleylands and Watercourse Corridors

Within the City of Brampton, valleylands and watercourse corridors form an integral part of the land and water related ecosystem and creates a spine for the City's overall open space network. There are five significant valley and watercourse corridors traversing the City the Credit River, Fletcher's Creek, Etobicoke Creek, Mimico Creek and Humber River, providing a transition between the less defined headwater tributaries in the northern portions of the City to the well-defined valley corridors in the southern portions of the City.

The City also values the unique water related ecosystems of the 14 lake-pond systems that generally occur within the Etobicoke and Spring Creek watersheds. Ten lake-ponds are the result of aggregate extraction of the buried Brampton Esker and Brampton Kame deposits; Heart Lake and Teapot Lake are natural kettle lakes associated with the Esker; and Loafers Lake and Chinguacousy Park are online ponds to the Etobicoke and Spring Creeks respectively. The City has prepared a Citywide Lake Assessment and Management Study that recognizes that these lakeponds must be properly conserved and managed to maintain and enhance their ecological features and functions that contribute to the environmental health of the community.

It is the responsibility of the City, in consultation with the Region of Peel and the area Conservation Authorities to ensure that the natural heritage features, functions, linkages and hazards associated with the valleylands and watercourse corridors are respected. In addition to the policies included in this Official Plan, both Credit Valley Conservation and Toronto and Region Conservation Authorities have policies with respect to valleyland and watercourse protection and management.

Public ownership of the valleylands and watercourse corridors will permit the long term protection of these important components of the natural heritage system to ensure environmental, economic and social values that will improve the quality of life in the City. In addition to the potential acquisition of land through the development process, the City of Brampton supports the Region of Peel and Conservation Authorities' Greenland securement strategies. These strategies provide information to guide the planning, securement and/or acquisition of valley and watercourse corridors, at the provincial, regional and local level, as well as encouraging private stewardship.

Lands designated as Valleylands/Watercourses Corridors on Schedule "D" of the Official Plan are intended primarily for the preservation and conservation of the natural features, functions and linkages. Although development is generally prohibited within valleylands and watercourse corridors, there are some existing uses and some permitted uses that must be recognized. Existing uses within these corridors include recreational uses such as parks and sports fields (for example Eldorado Park, Chris Gibson Park, Creditview City Wide Park) as well as private recreational uses including Castlemore Golf Course, and Lionhead Golf Course.



Permitted uses may include existing agriculture, horticultural nurseries, stormwater management facilities, golf courses and public or private parks; as well as multi-use trails and related facilities, and conservation works such as forestry, and wildlife refuge, and habitat rehabilitation and enhancement works. Expansion of existing uses and new conservation projects will be subject to an approval process as well as the recommendations and requirements of the relevant watershed, subwatershed and environmental studies.

OP2006-43

Mapping to support the implementation of the "Development, Interference with Wetlands and Alterations to Shorelines and Watercourses Regulation" including Ontario Regulation 166/06 respecting TRCA and Ontario Regulation 160/06 respecting CVC is shown on the figure in Appendix C. The Regulation Limit represents a compilation of various information including engineered floodplain mapping, estimated floodplain mapping and erosion hazards. The extent of these regulated areas and features are subject to adjustment as confirmed by site visits and studies. The respective Conservation Authorities should be consulted for details.

Early in the planning process, and in accordance with the City's Development Design Guidelines, views and vistas should be established along valley and watercourse corridors, to reinforce land use patterns and in particular, window streets, the location of parks, community facilities, institutions and open space linkages. Such views and vista blocks shall be gratuitously conveyed with the valley and watercourse corridors to the City. The strategic location of these view corridors along the open space corridors contributes to the creation of a balanced land use pattern as they provide points of orientation within the plan and act as transitions between land uses. They also play an important role in the development of neighbourhoods and establishing community identity.

#### **Policies**

4.6.7.1

Site specific appeal by North West Brampton Landowners Group of section 4.6.7.1 as it relates to the Osmington Inc. and Heathwood Homes Ltd. lands. OMB Order August 20, 2015 PL080248 Development and site alteration is generally not permitted within a valleyland or watercourse corridor unless it has been demonstrated that there will be no negative impact on the significant natural features and their functions in accordance with the required studies. When considering an application for development on lands within or adjacent to valleyland and watercourse corridors, the following shall be taken into account:

- (i) No new development shall occur within the identified slope stability, 100 year erosion limit and/or meander belt width hazard;
- (ii) Existing development shall be reviewed in consideration of the identified slope stability, 100-year erosion limit and/or meander



# Natural Heritage & Environmental Management



Site specific appeal by North West Brampton Landowners Group as it relates to the Osmington Inc. and Heathwood Homes Ltd. lands. OMB Order August 20, 2015 PL080248

- belt width hazard with regard to City policies and standards/policies of the relevant Conservation Authority;
- (iii) Opportunities to mitigate, enhance or restore natural features, functions and linkages, including natural hazards, as defined in watershed, subwatershed or environmental studies;
- (iv) The proposed measures to mitigate predicted impacts must be undertaken in an environmentally sound manner consistent with accepted engineering techniques and environmental management practices;
- (v) The no negative impact test can consider overall environmental benefits across the local landscape scale by the replacement of natural features and associated functions while meeting City policies and Provincial standards;
- (vi) The impact of the development proposal to the physical continuity of the natural heritage-open space system, including public access where appropriate and feasible;
- (vii) The costs and benefits in ecological, monetary, social and biological terms of any engineering works or environmental management practices needed to mitigate these impacts;
- (viii) The risk of the loss of life or property damage; and,
- (ix) The comment of the appropriate Conservation Authority and Provincial Ministry).

4.6.7.2

New active recreational uses shall not be permitted within wetlands, significant habitat of endangered and threatened species, valley and watercourse corridors or within other significant natural features. For the purposes of this policy, active recreational uses are those that result in significant modifications to the landscape, and may include building or structure and include such uses as golf courses, driving ranges, swimming pools, sports courts and other similar uses and structures.

OP2006-43

4.6.7.3

Expansions to existing active recreational uses will not be permitted within significant wetlands or significant habitat of endangered and threatened species. However, expansions to existing active recreational uses may be permitted within valley and watercourse corridors or within other significant natural features only if it is demonstrated that there will be no negative impacts on the natural features or their ecological functions and that the use is designed and implemented to provide net environmental benefits to the City's natural heritage system.

Natural Heritage & Environmental Management





The lands adjacent to the West Humber River, identified as Special Policy Area 10 in the Bram East Secondary Plan Area may be developed for a golf course expansion subject to the policies set out in the Secondary Plan. This includes the submission and approval of an Environmental Impact Study (EIS) which demonstrates the net environmental benefit, to the satisfaction of the City.

- 4.6.7.4 Through the development approval process, valleylands and watercourse corridors, including associated environmental hazards and defined conservation buffers will be gratuitously conveyed to the City of Brampton. Municipal conveyance of these corridors and buffers will not be considered as contributing towards the parkland dedication requirements under the *Planning Act*.
- 4.6.7.5 All valleylands and watercourse corridors conveyed to the City of Brampton, including associated environmental hazards and defined conservation buffers, shall be in a condition satisfactory to the municipality. If any such lands are contaminated, the transferor will, prior to conveyance, restore the lands to a condition free from adverse effects and suitable for enhancement, submit a Record of Site Condition to the City, and satisfy any other requirements of the City regarding contaminated sites.
- 4.6.7.6 The City shall prepare comprehensive and/or specific management plans, as appropriate, for the Citywide lake-pond systems.
- 4.6.7.7 Where any land designated valleyland or watercourse is under private ownership, this Plan does not intend that these lands will remain under private ownership indefinitely, or that the municipality or any other public agency will purchase the land.
- 4.6.7.8 Through the formulation of community block plans, the City in consultation with the relevant Conservation Authority shall require an Environmental Implementation Report including Stormwater Management Report and/or Functional Servicing Study. Natural hazards must be adequately addressed in accordance with Provincial natural hazard standards and regulatory requirements. The extent of valleylands and watercourse corridors will be defined by these studies. If a particular area is not subject to a broad level planning exercise (for example a Secondary Plan or Block Plan), refinement of the boundaries of natural features may be determined on a site by site basis through an Environmental Impact Study, subject to the approval of the City in consultation with the relevant Conservation Authority. Any such refinements to the boundaries of features or their buffers will not require an amendment to Schedule D.

OP2006-43 Section 4.6.7.6

OMB Order August 28, 2013 PL080248

# Natural Heritage & Environmental Management





- 4.6.7.9 In order to maintain the open character and linkage functions of valleylands, structures crossing a valley and/or watercourse shall provide for a suitable open span to accommodate the natural movement and functions of the feature as well as through movements of wildlife and pedestrians as appropriate.
- 4.6.7.10 Vista blocks and window streets shall be strategically located to provide strategic views onto the valley and watercourse corridors providing a focus for neighbourhoods and access to valley lands. These blocks shall be planned to promote continuity, enhance accessibility, and visibility of the open space system and to provide opportunities for passive recreation. Parkland credit will not be granted for vista blocks, however, the City will be judicious in their use, which will be reviewed on a plan by plan basis.
- 4.6.7.11 Should further study refine the width of a valleyland or watercourse corridor feature, the portion of land no longer associated with the natural features or its function will revert to the relevant adjacent land use designation(s) without the need for an amendment to this Plan. The refinement of valleyland and/or watercourse corridor features shall be determined in consultation with the Conservation Authorities and relevant agencies.
- 4.6.7.12 To encourage the conservation of the valleylands and watercourse corridors, the City may consider such implementation procedures as a landowner cost share agreement, density bonusing or density transfers in accordance with Section 5.12 of the Official Plan.
- 4.6.7.13 As input into the City's block planning process for Sub-Area 48-2 (the lands located to the east of Bramalea Road) a comprehensive analysis of Tributary D of the West Branch of the West Humber River shall be undertaken, which includes the feature on the west side of Torbram Road to Mayfield Road. Recognizing the Toronto and Region Conservation Authority's regulatory powers with respect to Tributary D, the analysis shall consider the form and function of tributary D and the features associated therewith in the context of erosion control, any onsite modification of those features, or other on-site related and integrated works and shall comment on whether such modifications or works should be undertaken and whether they would result in a net environmental gain relating to tributary D in a post development context to the satisfaction of the City of Brampton following prior consultation with the Toronto and Region Conservation Authority. The TRCA must be satisfied with respect to Provincial hazard standards. Any of the above mentioned works shall form part of a cohesive erosion or enhancement strategy for Tributary D and be subject to all necessary

OMB Order August 28, 2013 PL080248

Natural Heritage & Environmental Management



approvals including any required under the Conservation Authorities Act.

#### 4.6.8 Woodlands and the Urban Forest

In a developing municipality like the City of Brampton, the protection of natural woodlands and the conservation of urban forest communities is very important because of their environmental features, functions and linkages as well as the aesthetic qualities and visual relief this vegetation provides. The natural woodlands and urban forests include all trees on public and private lands. In evaluating the significance of vegetation within the urban forest, their individual values as well as their contributions to the ecosystem as a whole must be considered. In the context of Brampton, the urban forest refers to the mix of the remnants of native forest cover and planted trees and vegetation on all private and public lands in and around the built-up areas. The urban forest is valued for its ecological, social and economic benefits.

Schedule "D" to this Plan identifies woodlands within the City of Brampton. This inventory is based on the most up-to-date information provided by the Region of Peel, the Ministry of Natural Resources and the area Conservation Authorities. All aspects of the woodlands and the urban forest will be evaluated through the development review process.

Prior to development, significant woodlands will be identified based on the direction contained in the Province's Natural Heritage Manual, or municipal approaches that achieve or exceed the same objective. For woodlands in the Greenbelt, significant woodlands will be identified in accordance with the Greenbelt Technical manuals. Development and site alteration shall not be permitted in significant woodlands unless it can be demonstrated that there will be no negative impacts on these features or their ecological functions.

### **Policies**

- 4.6.8.1 Prior to development, Watershed Plans, Subwatershed Studies, Environmental Implementation Reports, natural heritage system studies or vegetative assessments will be required to evaluate and make recommendations for the protection of woodlands and how they can be maintained, restored and/or enhanced through sensitive subdivision and site design. The proponent is required to ensure that the protection measures that are identified and deemed appropriate by the City are implemented.
- 4.6.8.2 Development will be in accordance with the City's Woodlot Development Guidelines and the Province's Natural Heritage Reference Manual as updated from time to time.



Heart Lake Conservation Area



Integrating the natural and built environment

# Natural Heritage & Environmental Management



4.6.8.3

4.6.8.4



OMB Order February 5, 2015 PL120151 Section 4.6.8.3 and 4.6.8.4



Springdale Forest

# Natural Heritage & Environmental Management

City of Brampton Official Plan 2006 September 2020 Consolidation Where a proposed development is within or adjacent to a woodland, the City will require the proponent to submit a Woodland Management Plan for approval prior to the issuance of a grading or building permit. The Management Plan must identify preservation and specific management measures, including conservation buffers that will be observed to protect the woodland and mitigate potential impacts. The Management Plan will also provide a detailed assessment of significant vegetation adjacent to the designated woodland and identify appropriate tree protection measures to be implemented prior to, during and after site construction or alteration.

The City shall identify significant woodlands based on direction provided in provincial natural heritage reference manuals and/or qualified criteria and thresholds that are based on environmental, physiographic, social, cultural and economic factors.

The City shall further examine the inclusion of other wooded features such as plantations, cultural woodlands and cultural savannahs based on qualified criteria and thresholds developed in accordance with Policy 4.6.8.3, and in consideration of the significant ecological values that these wooded features may contribute to the integrity and functions of the natural heritage system, as defined by a natural heritage study.

4.6.8.5 Pursuant to By-Law 402-2005 (A By-law to conserve and protect woodlots from the impacts of development in all areas within the City of Brampton) and prior to removal of any trees in a woodland, the applicant must submit a silvicultural prescription to apply for a permit pursuant to the *Municipal Act*.

4.6.8.6 The City will promote a naturalistic approach to restoration, enhancement and landscaping through native species selection (i.e. trees, shrubs and herbaceous vegetation), and planting densities and layouts to ensure long term biodiversity, community aesthetics and community objectives.

4.6.8.7 In addition to preserving existing vegetation where practicable, proponents of new developments will be required to re-forest their development areas through the planting of trees on boulevards, buffers and stormwater management ponds.

4.6.8.8 As a condition of Secondary Plan or development approval, the City may require the identification, retention or transport and re-use of local biomass materials such as seedbanks, topsoil or mulches for the





subject lands, or in the promotion of naturalized and locally compatible vegetative environments.

4.6.8.9 The City shall work jointly with area municipalities and the Conservation Authorities to undertake urban forest studies and to develop strategies that will support programs and initiatives to maintain and enhance the urban forest canopy.

4.6.8.10 To generate appreciation, protection and enhancement of the woodland and urban forest communities, the City shall encourage public education and involvement.

- 4.6.8.11 The City may consider and implement planting programs of desired and compatible species on public lands or private lands in conjunction with landowners.
- 4.6.8.12 The City shall encourage other public and private bodies and agencies to pursue the preservation and enhancement of the City's woodland and urban forest communities on private lands.
- 4.6.8.13 To encourage the conservation of woodlands, the City may consider such implementation procedures as a landowner cost share agreement, density bonusing or density transfers from woodland areas to other lands owned by affected property owners in accordance with Section 5.12 of the Official Plan.
- 4.6.8.14 Development proponents may be credited through the development charges for planting in new parks and valleylands that are associated with their development.
- 4.6.8.15 Where possible, street trees shall be located between the curb and the sidewalk.

4.6.8.16

PL121100 December 4, 2015 The mature tree canopy in neighbourhoods within the Central Area should be protected, to the extent practical, to assist in maintaining the character of an area. Where development or redevelopment is proposed, healthy trees should be protected to provide a buffer between new development and redevelopment and existing neighbourhoods

#### 4.6.9 Wetlands

Wetlands are a very important component of the natural heritage system with respect to both land and water related ecosystems including water quality and quantity, flood management, habitat for terrestrial and aquatic plants, fish and



OP2006-43



Protecting features of significance

# Natural Heritage & Environmental Management



wildlife, food chain support and social and economic benefits. Recognizing the importance of wetlands in Ontario, the Provincial Policy Statement includes policies which state that development and site alteration shall not be permitted within Provincially Significant Wetlands (PSWs). Furthermore, it must be demonstrated that there will be no negative impacts to wetlands features and/or functions from development and/or site alteration of lands adjacent to a PSW.

Within the City of Brampton, there are a number of wetlands ranging from Provincially Significant, locally significant and unevaluated wetlands. These are designated on Schedule "D" as Provincially Significant and Other Wetlands.

#### Policies

4.6.9.2

4.6.9.1 Development and site alteration are not permitted within Provincially Significant Wetlands in accordance with the Provincial Policy Statement.

Development and site alteration shall not be permitted on land adjacent to Provincially Significant Wetlands or lands within or adjacent to other significant wetlands, unless the ecological function of the adjacent lands has been evaluated and it can be demonstrated that there will be no negative impact on the natural features or on their ecological functions within Provincially Significant Wetlands and no unacceptable negative impacts to lands within or adjacent to other significant wetlands. Where no broad scale environmental studies have been prepared, an Environmental Impact Study will be required to be provided to the satisfaction of the City having regard for the concerns of the relevant Conservation Authorities and other agencies to the satisfaction of the City. Natural hazards must be adequately addressed in accordance with Provincial natural hazard standards and Regulatory requirements. With respect to wetlands other than Provincially Significant Wetlands, nothing in this policy will preclude the protection of other significant wetlands, consideration of the use of mitigation and/or compensation to fulfill the policies in this section and to prevent, modify or alleviate the impacts of development on the natural heritage system.

4.6.9.3 Based on the recommendations of the watershed plans, subwatershed studies, environmental studies and natural heritage system studies, an evaluation of the significance of the wetlands will be undertaken. The City will require that those wetlands that are recommended for protection be maintained, restored and/or enhanced through sensitive subdivision and site design, including appropriate stormwater management and sustainable management practices. The City will give consideration to wetland creation as mitigation for the loss of locally significant and unevaluated wetlands based on the recommendations of these studies.

OMB Order August 28, 2013 PL080248



Protecting Environmentally Sensitive Areas

# Natural Heritage & Environmental Management



- 4.6.9.4 The City shall not permit the fill, removal or loss of wetlands identified for protection by the studies identified in Policy 4.6.9.3 (on tablelands or within valleylands and/or watercourse corridors).
- 4.6.9.5 The uses permitted on lands adjacent to wetlands identified for protection will be subject to the sensitivity of the wetland and functions of the adjacent lands, as determined by the studies identified in Policy 4.6.9.3.
- 4.6.9.6 Agricultural activities and drains shall be discouraged in wetland areas.
- 4.6.9.7 The City will locate new public buildings and structures outside of Provincially Significant and locally significant wetlands. The City will endeavour to locate new public facilities such as trails, roads etc. outside locally significant and unevaluated wetlands. If such facilities are situated within local wetlands, mitigative measures to eliminate or minimise impacts on wetland features and functions will be implemented.
- 4.6.9.8 To encourage the conservation of wetlands, the City may consider such implementation procedures as a landowner cost share agreement, density bonusing or density transfers from wetland areas to other lands owned by affected property owners in accordance with Section 5.12 of the Official Plan.

### 4.6.10 Environmentally Sensitive / Significant Areas

Environmentally Sensitive/Significant Areas are designated on Schedule "D". Environmentally Sensitive/Significant Areas are those land areas and water bodies containing natural features or ecological functions of such significance as to warrant their protection or preservation in the long-term interests of the environment and the community.

#### **Policies**

- 4.6.10.1 Development and site alteration within Environmentally Sensitive/Significant Areas is not permitted, except for:
  - (a) Minor development, minor site alterations and compatible recreation;
  - (b) Essential infrastructure; and,
  - (c) Works for conservation purposes or subject to the *Drainage Act*.



Natural Heritage & Environmental Management



- 4.6.10.2 Where all or part of an Environmentally Sensitive/Significant Area is within private ownership, this Plan does not imply that such land is free and open to the general public or will necessarily be purchased by the City of Brampton or any other public agency.
- 4.6.10.3 Based on the recommendations of watershed, subwatershed and/or environmental studies, the City will require that Environmentally Sensitive/Significant Areas that are recommended for protection, be maintained, restored and/or enhanced through sensitive development and site design, including appropriate stormwater management and sustainable management practices.
- 4.6.10.4 Where no broad scale environmental study has been prepared, applications for site plan approval, amendment to a Zoning By-law or subdivision approval are proposed within or adjacent to Environmentally Sensitive/Significant Areas, the City and the Conservation Authority will require an Environmental Impact Study or a Scoped Environmental Impact Study be prepared to the satisfaction of the City and the Conservation Authority. The extent of the study will be determined on a site specific basis.
- 4.6.10.5 Should the proponent of a development be unable or unwilling to provide adequate protection for land adjacent to an Environmentally Sensitive/Significant Area, the application for development will be refused.
- 4.6.10.6 Where new development is proposed on a site, part of which is identified as an Environmentally Sensitive/Significant Area, the City shall endeavour to obtain such areas in public ownership by appropriate means. These lands will not be considered as contributing towards the parkland dedication requirements under the *Planning Act*. All sensitive areas conveyed to the municipality, including any required buffers, shall be in a condition satisfactory to the municipality.
- 4.6.10.7 To encourage the conservation of Environmental Sensitive/ Significant Areas, the City may consider such implementation procedures as a landowner cost share agreement, density bonusing or density transfers in accordance with Section 5.12 of the Official Plan.

#### 4.6.11 Areas of Natural and Scientific Interest

Areas of Natural and Scientific Interest (ANSIs) are areas of land and water containing natural landscapes or features of Provincial significance related to protection, scientific study, or education. Areas of Natural and Scientific Interest are categorized as life science or earth science. Within the City of Brampton, there





are three areas of Natural and Scientific Interest i.e., the Brampton Esker Regional Earth Science ANSI, the Heart Lake Forest and Bog Regional Life Science ANSI and the Huttonville Valley Regional Life Science ANSI as designated on Schedule "D".

#### **Policies**

4.6.11.1

OMB Order June 26, 2014 PL080248 Section 4.6.11.1 Development and site alteration is not permitted within Provincially Significant ANSIs unless it has been demonstrated that there will be no negative impacts on the natural features or their ecological functions. Development and site alteration is generally not permitted within Regionally Significant ANSIs, unless it can be demonstrated that in the case of Regional Life Science ANSIs, there will be no negative impacts on the natural features or ecological functions, and in the case of Regional Earth Science ANSIs, there will be no negative impacts on the scientific value of the feature.

- 4.6.11.2 Based on the recommendations of the Watershed Plans, Subwatershed Studies, environmental studies and natural heritage system studies, the City will require that those ANSIs that are recommended for protection be maintained, restored and/or enhanced through sensitive subdivision and site design, including appropriate stormwater management and sustainable management practices. In the case of Provincially significant ANSIs, protection, restoration and enhancement shall be undertaken in accordance with the provincial standards and policies.
- 4.6.11.3 Where no broad scale environmental study has been prepared, applications for site plan approval, an amendment to a Zoning By-law or where subdivision approval is proposed within or adjacent to a Provincial or Regional ANSI, an Environmental Impact Study shall be prepared to the satisfaction of the City, having regard for the concerns of the relevant Conservation Authority, the Region, and/or the Ministry of Natural Resources. The extent of the study will be determined on a site specific basis. Natural hazards must be adequately addressed in accordance with provincial natural hazards, and regulatory requirements.
- 4.6.11.4 To encourage the conservation of Areas of Natural and Scientific Interest, the City may consider such implementation procedures as a landowner cost share agreement, density bonusing or density transfers in accordance with Section 5.12 of the Official Plan.

OMB Order August 28, 2013 PL080248 Section 4.6.11.3



Preserving the health of water channels
Natural Heritage &
Environmental
Management





#### 4.6.12 Fish and Wildlife Habitat

The presence of fish and wildlife habitat within an urban setting is a significant component of a healthy, diverse and self-sustaining ecosystem. Fish and wildlife habitat also has secondary recreational or quality of life benefits (i.e. nature viewing, bird watching and sport fishing).

There is considerable Federal and Provincial legislation intended to protect fish habitat as components of a natural heritage system. Municipal policies need to focus on evaluating, identifying, protecting and restoring regionally and locally significant habitat features and areas, their functions and linkages to natural heritage systems.

The Official Plan policies recognize that the local fish and wildlife habitat within Brampton is linked to and form part of the larger regional and Provincial natural heritage system. The City recognizes the need for both impact assessments and long term monitoring to ensure that urban development can protect, maintain, enhance and restore biodiversity to achieve a self-sustaining natural heritage system.

#### **Policies**

4.6.12.1		Development and site alteration in significant habitat of threatened or
OP2006-43	{	endangered species listed in the regulations under the provincial Endangered Species Act is not permitted in accordance with the
		Provincial Policy Statement.

- 4.6.12.2 Development and site alteration within significant wildlife habitat is not permitted, unless it has been demonstrated through an environmental study that there will be no negative impacts on the natural features or their ecological functions.
- 4.6.12.3 Harmful alteration of fish habitat without authorization is prohibited and a principal of no net loss of productive capacity of fish habitat is advocated in accordance with the *Federal Fisheries Act*. Development and site alteration in fish habitat shall not be permitted except in accordance with the Provincial and federal requirements.
- 4.6.12.4 The City shall reference the Fisheries Management Plan prepared by the relevant Conservation Authorities to define fish habitat and their management requirements.
- 4.6.12.5 As part of a development application affecting fish and/or wildlife habitat, an Environmental Implementation Report or Environmental Impact Study will be required, in consultation with the relevant agencies, to determine any negative impacts on the feature and its ecological function, through the development approvals process. Such impact assessment shall include an inventory of existing species,



September 2020 Consolidation





populations and habitats, and consideration of relocation, redesign and mitigation measures to address potential impacts on habitat. Long term management practices necessary to maintain, restore or enhance such populations and habitat will also be addressed. As well, consideration will also be given to measures that are compatible with other community planning objectives for the maintenance and enhancement of the habitat.

- 4.6.12.6 In accordance with the *Fisheries Act* and other relevant provincial and federal policies and legislation, and based on the recommendations of the watershed plans, subwatershed studies, environmental studies and/or natural heritage system studies, the City will require that fish and wildlife populations and habitat recommended for protection be maintained, restored and/or enhanced through sensitive subdivision and site design, including appropriate stormwater management and sustainable management practices.
- 4.6.12.7 The City shall consult and cooperate with the Department of Fisheries and Oceans, Environment Canada, Ministry of Natural Resources, the Conservation Authority with jurisdiction and any other appropriate agency with respect to issues relating to the conservation and enhancement of habitat resources within the City of Brampton.
- 4.6.12.8 To encourage the conservation of fish and wildlife habitats, the City may consider such implementation procedures as a landowner cost share agreement, density bonusing or density transfers in accordance with Section 5.12 of the Official Plan.

#### 4.6.13 Environmental Buffers, Setbacks and Linkages

The City of Brampton is committed to the health of the environment and the safety of residents and properties. The City recognizes the need to establish conservation buffers and setbacks to protect natural heritage features including hazardous lands or to separate incompatible land uses, respectively. The City recognizes the application of variable buffers for different natural heritage areas, features and functions, as acknowledged in provincial plans, municipal planning documents, and conservation agency policies and environmental studies, including watershed and subwatershed plans, fisheries management plans, etc.

In this regard, the City of Brampton will generally require a minimum 10-metre buffer from natural features, including hazardous lands to the limit of development, unless the results of environmental studies indicate that a buffer of up to and/or in excess of 10 metres is warranted. Any such study would take into account vegetation protection zones as defined in the provincial Greenbelt Plan, as applicable, and the policies of all

OMB Order March 15, 2013 PL080248 PL081268



Natural Heritage & Environmental Management



OMB Order March 15, 2013 PL080248 PL081268 levels of government as well as the Credit Valley and Toronto and Region Conservation Authorities.

In the context of natural heritage protection, the term 'buffer' is generally used in environmental management and refers to the distance between a natural heritage feature(s) or hazard land(s), and the adjacent land uses. Buffers are considered to be an integral component of the natural heritage system, and typically remain within the open space block containing the feature(s) and are dedicated as such. The City generally intends that buffers are to be enhanced through vegetative plantings. The term 'setback' is a term generally used in zoning which refers to the distance between a structure and another regulated areas such as a lot line or a zoning boundary. Setbacks are considered to be part of a development lot or block and remain in private ownership.

The City will also ensure that incompatible land uses and/or potential land use conflicts are separated by appropriate setback (i.e. spatial) distances.

Brampton's natural environment has been fragmented and influenced by agricultural land use and farming activities and urban development for over 150 years. The City recognizes the importance of natural and man-made linkages between elements of the natural heritage system. Linkages that can be defined between significant natural features and which can be restored and/or enhanced from natural corridors are a vital element of natural heritage system planning. Natural, restored and enhanced linkages can provide ecological functions such as habitat, migration routes, hydrological flow, and connections or buffering from adjacent land use impacts. Linkages shall be identified through the preparation of natural heritage studies, including watershed and subwatershed studies, EIRs and EISs and terrestrial and natural heritage strategies and models.

Brampton also recognizes that the Credit River, Etobicoke Creek and three tributaries of the West Humber River form External Connections as per the Greenbelt plan which strengthen the City's linkages to the regional ecosystems.

### **Policies**

- 4.6.13.1 The City shall endeavour to identify potential land use conflicts caused by new development, and require proponents to submit a comprehensive study containing a statement and assessment of land use compatibility before and after setback techniques have been employed.
- 4.6.13.2 When assessing land use compatibility, the City shall review the following: noise; vibration; odour; air particulate; separation distances; and/ or other conditions applicable to a specific development application as well as the policies and guidelines of other agencies and ministries.





- 4.6.13.3 Where land uses are considered incompatible, the City will require alternative building and site design, landscaping, and spatial separation requirements to ensure land use compatibility.
- 4.6.13.4 The City will require that watershed, subwatershed and/or environmental studies including vegetation assessments and Tree Protection Plans recommend buffers for development including infrastructure to protect natural heritage features, functions and linkages.
- 4.6.13.5 The City shall require that buffers be naturalized from the edge of natural features commensurate with the hazardous nature, ecological function or sensitivity of such features. Such buffers may be imposed in Secondary Plan documents (Official Plan Amendments), plan of subdivision approvals, zoning by-law amendments, consent approvals, or site plan approvals.
- 4.6.13.6 The City shall encourage the retention, development or where possible enhancement of natural and man-made linkages between elements of the natural heritage system. This objective may be achieved through a combination of the following: natural, restored and/or enhanced valley and watercourse corridors; woodlands, hedgerows, recreational open space; including pedestrian and cyclist trail systems; utility corridors; stormwater management facilities and other tableland linkages. In addition, the fragmentation of ownership of natural heritage features and systems shall be discouraged.

A minimum 10 metre buffer to define the limit of development will be

- 4.6.13.7 A minimum 10 metre buffer to define the limit of development will be required from all natural features to be protected as follows:
  (i) From the predicted crest of slope (combination of the 100 year)
  - (i) From the predicted crest of slope (combination of the 100 year erosion and/or meander belt width hazard and stable slope) of valley and watercourse corridors. If the valley slope is stable, from the top of valley bank. If the valley slope is not stable, from the predicted long term stable slope (projected from the existing stable toe of slope, or from the predicted location of the toe of slope as shifted as a result of stream erosion over a 100-year period);
  - (ii) From the predicted meander belt of the watercourse, expanded as required to convey the major system flows and/or to maintain riparian stream functions;
  - (iii) From the drip line of woodlands, urban forest features or other significant vegetation;
  - (iv) From a wetland;



OMB Order February 5, 2015 PL120151

Natural Heritage & Environmental Management

4.6.13.8

4.6.13.9

4.6.13.12



OMB Order March 15, 2013 PL080248

PL081268

OMB Order March 15, 2013 PL080248 PL081268

OMB Order February 5, 2015 PL120151

OMB Order February 5, 2015 PL120151

- (v) From an Environmentally Sensitive/Significant Area or Area of Natural and Scientific Area; and,
- (vi) From the Regulatory Floodplain, in combination with ensuring an appropriate vertical buffer/freeboard between the Regional Storm floodplain elevation and the elevation of the future lot/block property line as determined in consultation with the area Conservation Authorities.

A buffer of up to and/or in excess of 10 metres may be refined from the buffer required in policy 4.6.13.7 as warranted, based on the results of environmental studies that are prepared which take into account the policies of all levels of government and the Credit Valley and Toronto and Region Conservation Authority, including the Greenbelt Plan.

In determining buffers and setbacks from urban river valleys that form External Connections beyond the boundaries of the Greenbelt Plan Area, the relevant policies of the Greenbelt Plan will be consulted, in particular Section 3.2.5 (External Connections).

4.6.13.10 The City will examine opportunities to identify a policy framework through amendment to this Plan that will build upon the intent of the Greenbelt Plan, to promote restoration, enhancement, buffering and stewardship measures for these river valley connections.

Any buffer areas, setbacks or linkages required to ensure the 4.6.13.11 protection of an environmental feature will not be considered as contributing towards the parkland dedication requirements under the Planning Act. Dedication of buffers to the City is required through the development approvals process.

> All buffers conveyed to the City of Brampton shall be in a condition satisfactory to the municipality. The City generally intends that where possible buffers are to be enhanced through vegetative plantings to support and enhance the ecological features and functions of the adjacent natural area.

- 4.6.13.13 Reverse frontage lots shall be discouraged and used on a limited basis when no other mitigation measures are deemed to be feasible.
- To encourage the conservation of land as conservation buffers, the 4.6.13.14 City may consider such implementation procedures as a landowner cost share agreement, density bonusing or density transfers in accordance with Section 5.12 of the Official Plan.

Natural Heritage & Environmental Management



#### 4.6.14 Greenbelt

In February 2005, the Province of Ontario introduced a Greenbelt Plan for the Greater Golden Horseshoe. This plan identifies lands that are to be protected for current and future generations. Within the City of Brampton, about 500 acres (202 hectares) of land adjacent to the Credit River Valley in North West Brampton are designated as Protected Countryside and identified as Natural Heritage System. According to the Greenbelt Plan, Protected Countryside lands are intended to provide connections from the Niagara Escarpment Plan and Oak Ridges Moraine Conservation Plan to the surrounding major lake system to protect wildlife habitat, provide for the movement of plants and animals, and maintain and/or enhance water resources (both quantity and quality of water). The Natural Heritage System includes areas of the Protected Countryside with the highest concentration of the most sensitive and/or significant natural features and functions.

Brampton also recognizes that the Credit River, Etobicoke Creek and three tributaries of the West Humber River, identified as External Connections, are key components for the long term health of the Greenbelt's Natural System and which strengthen the City's connections to the regional ecosystems. The Greenbelt Plan encourages municipalities to continue protective policies, and restoration enhancement and stewardship efforts to enhance the ecological features and functions with these valley systems.

#### **Policy**

- 4.6.14.1 For lands designated Provincial Greenbelt as indicated on Schedules "1", "A", "D" and "E", applicable policies including but not limited to, the Natural Heritage System, Water Resources Systems, Key Natural Heritage Features and Key Hydrologic Features, and External Connections (Sections 3.2.2, 3.2.3, 3.2.4 and 3.2.5 respectively) in the Greenbelt Plan prepared by the Ministry of Municipal Affairs and Housing dated February 28, 2005, shall apply.
- 4.6.14.2 The following uses, buildings or structures are permitted within the Protected Countryside Area of the Greenbelt in accordance with the policies in Section 4.6.14.1:
  - i) Normal farm practices and a full range of agricultural, agricultural-related and secondary uses;
  - ii) Single dwellings on existing lots of record, provided they were zoned for such use as of December 16, 2004;
  - iii) Existing uses lawfully used for such purpose before December 16, 2004 subject to Section 4.5 of the Greenbelt Plan;
  - iv) Forest, fish, and wildlife management;



OP2006-74







- v) Conservation and flood or erosion control project within key natural heritage and hydrological features and associated vegetation protection zones, only if they have been demonstrated to be necessary;
- vi) Passive recreational uses that support environmental conservation and trail systems. Small-scale structures for recreational uses (such as boardwalks, footbridges, fences, docks and picnic facilities) are permitted within key natural heritage and hydrological features, and the negative impacts on these features should be minimized;
- vii) Naturalized stormwater management ponds that are required to service the North West Brampton Urban Development Area, provided they are located outside of key natural heritage and hydrological features and associated vegetation protection zones;
- viii) Infrastructure, subject to Section 4.2 of the Greenbelt Plan; and,
- ix) Extraction of mineral aggregate resources subject to Section 4.3.2 of the Greenbelt Plan.
- 4.6.14.3 Development and site alteration within 120 metres of a key natural heritage and hydrologic features shall require an Environmental Impact Study to identify environmental features, associated vegetation protection zones, and applicable policies of the Greenbelt Plan.
- 4.6.14.4 Lot creation within the Protected Countryside is subject to the policies of Section 4.6 of the Greenbelt Plan.
- 4.6.14.5 The City of Brampton will continue its Greenbelt conformity exercise and prepare policies and related mapping for Council adoption following Regional Council's adoption of Peel Region's Greenbelt conformity exercise.
- 4.5.14.6

OP2006-74

The City will require, as appropriate, the City-led coordination and integration of environmental studies for the North West Brampton Urban Development Area and any proposals and/or studies within the Protected Countryside of the Greenbelt Plan to identify and protect a connected natural heritage system.

#### 4.6.15 Protecting Public Health and Safety

There are a number of potential natural and man made hazards that may have potential adverse impact on public health and safety, and cause damage to properties. The City strives to take a proactive and precautionary approach to planning to avoid or reduce the chance of the occurrence of such nuisances or hazards. Through watershed planning and the systems approach promoted by the

Natural Heritage & Environmental Management





policies in the foregoing sections, the risk associated with natural hazards including flooding and erosion would be reduced. Similarly, proactive land use planning will be key to prevent the occurrence of man made hazards and nuisances including noise, vibration, hazardous materials and contaminated sites.

#### 4.6.15.1 Noise and Vibration

The City of Brampton strives to minimize disturbances of normal activities within residential areas and other noise sensitive land uses due to noise generated from air, road and rail traffic. Despite best efforts for noise abatement, sometimes it is necessary to inform the public that noise from air, road and rail sources could affect normal use and enjoyment of property.

#### **Policies**

- 4.6.15.1.1 New development shall have regard for all current policies and guidelines of the Ministry of the Environment, Ministry of Municipal Affairs and Housing, the Region of Peel, the City of Brampton and railway operators relating to noise or vibration.
- 4.6.15.1.2 Where the City of Brampton or any other agency has identified the need for a detailed assessment of potential noise impacts or railway vibration on a proposed development, the City will require the proponent to submit a noise or vibration impact analysis prepared by a qualified acoustic consultant for the approval of the City, the Region of Peel and the Ministry of the Environment as appropriate. These analyses shall be based on assumptions of ultimate traffic conditions or other noise generators as specified by the City or as measured in the field by the consultant and shall follow the current prediction methods prescribed by the Ministry of the Environment. If needed, the City will also consult the appropriate railway regarding the requirements for and approval of detailed assessments concerning rail noise and vibrations.
- 4.6.15.1.3 Noise impact assessment reports will contain a statement and assessment of sound levels, before and after proposed abatement devices are installed, for the existing and anticipated situation during daytime, evening and night time hours. Where unacceptable sound levels are predicted, the report shall review the merits of various abatement measures such as distance set-back, buffer zones, orientation of outdoor recreation areas, berms, acoustic barriers, etc.
- 4.6.15.1.4 The development proponent will implement all of the measures as recommended in the approved noise impact or railway vibration analysis and any additional related measures, which may be deemed appropriate. The development proponent shall be required to



Torbram Road Noise Berm

Natural Heritage & Environmental Management







OP2006-134 Site Specific Section 4.6.15.1.10a

# Natural Heritage & Environmental Management

City of Brampton Official Plan 2006 September 2020 Consolidation

- contribute to a perpetual maintenance fund for the long term maintenance of these attenuation features.
- 4.6.15.1.5 In the event that noise or vibration levels in excess of the relevant current guidelines and policies are predicted to exist within part of the study area despite the inclusion of the recommended noise and vibration control features, the City will require that the development proponent advise purchasers or tenants that noise or vibration may occasionally interfere with some activities of the dwelling occupants.
- 4.6.15.1.6 The City shall discourage the use of reverse frontage lots with berms and acoustic fences when other preferred measures such as window streets, door handles etc. exist.

#### Aircraft Noise Policies

- 4.6.15.1.7 The Noise Exposure Forecast, the Noise Exposure Projection systems and the Lester B. Pearson International Airport (LBPIA) Operating Area, Composite Noise Contour map and Airport Zoning Regulations shall be used as a basis for land use planning and development control.
- 4.6.15.1.8 All future residential development and other highly noise sensitive land uses will only be permitted in areas where the existing or projected N.E.F./N.E.P. level is 30 or less. All other land uses shall comply with the provisions of the N.E.F. Land Use Compatibility Table, which may be revised from time to time and which is extracted from the former Ontario Ministry of Housing publication entitled Land Use Policy Near Airports.
- 4.6.15.1.9 Prior to the approval of development applications within lands exposed to levels of between 25 and 30 N.E.F., the City will require the development proponent to engage a qualified acoustic consultant to undertake a Noise Impact Analysis.
- 4.6.15.1.10 New residential development, redevelopment and infill of residential and noise sensitive land uses such as hospitals, nursing homes, day care centers and public and private schools will not be permitted within the Lester B. Pearson International Airport (LBPIA) Operating Area outlined on Schedule "A" to this Plan.
- 4.6.15.1.10a Notwithstanding Policy 4.6.15.1.10 above, a private school shall be permitted on the property located at 21 Coventry Road.
- 4.6.15.1.11 Certain noise sensitive land uses such as day care centers, public and private schools, residential units and nursing or retirement homes accessory to a permitted use are prohibited within the Lester B.





Pearson International Airport (LBPIA) Operating Area as outlined on Schedule "A" to this Plan.

- 4.6.15.1.12 Despite Section 4.6.15.1.11 of this Plan, the existing sensitive land uses located at 25 Corporation Drive, 8525 Torbram Road, 9893 Torbram Road and 2021 Williams Parkway are acknowledged as permitted uses and shall be permitted to expand on the existing site without the need for an amendment to this Plan provided that airport noise issues are addressed in accordance with Provincial government guidelines and to the satisfaction of the City of Brampton prior to final approval.
- 4.6.15.1.13 Notwithstanding Sections 4.6.15.1.10 and 4.6.15.1.11 above, the existing sensitive land use located at 253 Summerlea Drive:
  - (i) Shall not have its temporary use permission for a private school renewed past its expiration date once the existing tenancy of the Al Iman School ceases; and,
  - (ii) Shall not be permitted to physically expand on the site during its tenancy.
- 4.6.15.1.14 For development applications in and outside the Lester B. Pearson International Airport (LBPIA) Operating Area affected by an NEP/NEF of 25 or greater for residences, day care centers, public and private schools, places of religious assembly, hospitals or nursing homes and if otherwise permitted by this Plan; an NEP/NEF of 30 or greater for hotels, motels, service commercial or office uses; and an NEP/NEF of 35 or greater for industrial or warehousing uses, a noise impact study shall be undertaken by a qualified acoustic consultant in accordance with Provincial government guidelines and to the satisfaction of the City prior to development approval to determine the appropriate acoustical design criteria.
- 4.6.15.1.15 For the purposes of this Section, redevelopment means an application for approval under the *Planning Act* for:
  - the creation of one or more lots;
  - the creation of one or more dwelling units;
  - a change in land use; or,
  - the construction of buildings or structures;

and where the subject lands have or previously had one or more buildings erected thereon.

- 4.6.15.1.16 For the purposes of this Section, infill means an application for approval under the *Planning Act* for:
  - the creation of one or more lots;



Natural Heritage & Environmental Management





Residential Rail Noise Wall– Ravenscliffe Court

- the creation of one or more dwelling units;
- a change in land use; or,
- the construction of buildings or structures;

and where the subject lands comprise less than 2 hectares and the lands have no buildings erected thereon, and are located in an area having existing uses of the same or similar character as the use proposed.

4.6.15.1.17 The Lester B. Pearson International Airport (LBPIA) Operating Area and the foregoing policies will be reviewed whenever the Airport Operating Area Policy within the Region of Peel Official Plan is amended and/or in conjunction with the periodic review of this Plan.

#### Rail Noise Policies

- 4.6.15.1.18 Noise sensitive areas will be considered as those areas of land lying within 300 metres of rail lines having a development component that includes outdoor passive recreation areas or a residential component such as dwellings, bedrooms, sleeping quarters, living rooms or reading rooms. Lands within 75 metres of railway rights-of-way shall be considered as vibration sensitive.
- 4.6.15.1.19 Prior to the approval of development applications within noise and vibration sensitive areas, the City may require that the proponent engages the services of the consultant to undertake an analysis of noise and vibration and to recommend noise and vibration abatement features as prescribed in the preceding general policies and subject to direct input from, and, consultation with the appropriate rail company.
- 4.6.15.1.20 New residential development will not be permitted within 300 metres of a rail yard.
- 4.6.15.1.21 All residential development or other sensitive land uses located between 300 metres and 1000 metres of a rail yard will be required to undertake noise studies, to the satisfaction of the City and the appropriate railway, to support its feasibility of development and, if feasible, the development proponent shall undertake appropriate measures to mitigate any adverse effects from noise that were identified.
- 4.6.15.1.22 Development of noise sensitive land uses will only be permitted where satisfactory sound levels can be achieved in accordance with the Ontario Ministry of the Environment Publication LU-131 Guidelines for Noise Control in Land Use Planning.

# Natural Heritage & Environmental Management



- 4.6.15.1.23 Proponents of development within any area which is likely to be adversely affected by excessive roadway noise levels will be required to complete a Noise Impact Analysis as prescribed in the preceding general policies.
- 4.6.15.1.24 In considering plans of subdivision, the City may require the development proponent to submit the Noise Impact Analysis as stated in 4.6.15.1.23. The Noise Impact Analysis shall be completed in two stages commencing with a preliminary feasibility study prior to draft plan approval and concluding with a detailed analysis prior to registration of the plan.



Road Buffer – Vegetation & Noise Wall

### **Stationary Source Noise Policies**

- 4.6.15.1.25 To the greatest extent practical, design and construction of industrial, utility and commercial developments shall be undertaken in a manner so that the noise generated by it does not exceed the existing combined sound level resulting from industrial activity and road traffic at a point on any residential or other sensitive land use area except as provided for in the detailed guidelines of the Ontario Ministry of the Environment Publication NPC-133.
- 4.6.15.1.26 In considering residential development proposed for a site, which is in proximity to existing stationary sources of noise, regard shall be had for the effect of the noise and development shall only be permitted if the attenuated sound levels would continue to be in compliance with the standards specified in the preceding policy.

#### 4.6.15.2 Culture of Conservation

To achieve sustainable development and create a complete community, municipalities must recognize and address the challenges and economic impacts that climate change poses to environmental and public health, and municipal infrastructure. Through the preparation of strategic documents and the management of municipal operations, the City must implement climate change adaptation and mitigation strategies and measures that are based on new science and technology, and environmental planning, conservation and management approaches.

The City of Brampton, and its' residents and businesses and all levels of government share the responsibility for eliminating and minimizing our actions and behaviours that affect climate change. By acting local, we can make a difference to the environmental health of our community, particularly in the areas of air quality, energy, water and cultural heritage conservation and, the ecological health and diversity of the natural heritage system.

OP2006-43 Section 4.6.15.2







- 4.6.15.2.1 The City will develop a culture of conservation that supports the application of practical and progressive energy, soil, land, water and air conservation and waste management, within our spheres of responsibility.
- 4.6.15.2.2 Further policies and programs to foster a culture of conservation will be provided in the Environmental Master Plan to be undertaken by the City.

### Air Quality

Air quality is important to public health as well as the long-term sustainability of the ecosystem and the economy. Brampton's air quality is affected not only by local sources of pollution, but also from regional, provincial and transboundary sources. Brampton recognizes that local emissions will not only impact residents, but our neighbours that are downwind. A key contributor to poor air quality is emissions from private automobiles. Land use planning and settlement patterns, particularly urban sprawl that is characterized by low density, separated land uses and poor connectivity between land uses contributes to an increased reliance on the car, and in turn, increased levels of air pollution. The City has an important role in developing a complete community that is characterized by multi-modal transportation systems, increased density that is transit oriented, mixed land uses, energy efficient development and green building designs that can minimize travel, and reduce energy consumption and therefore the potential environmental impact that may be caused.

#### **Policies**

- 4.6.15.2.3 The City will endeavour to protect and enhance air quality and contribute to energy conservation through implementing a sustainable planning framework which promotes:
  - A compact sustainable city structure by consolidating growth around major nodes and corridors, and existing and planned infrastructure;
  - An ecosystem approach to land use planning;
  - Integrated land use and transportation planning that:
    - o provides a balanced transportation system giving priority to public transit and active transportation including cycling and pedestrians; and
    - o creates complete communities;
  - A robust commercial and employment land use strategy that provides live-work opportunities within the City thus reducing or shortening work trips; and,
  - Green urban and building design standards, and the use of alternative or renewable energy and district energy systems.





- Coordinate with our municipal partners the development of strategies and guidelines that strive to limit the impacts from existing and planned sources of harmful emissions.
- 4.6.15.2.4 Development applications which have the potential to generate dust, odour and other emissions to air must be evaluated in accordance with the Ministry of Environment's Provincial guidelines and approval requirements.

### Energy

The City of Brampton recognizes that conventional energy consumption is unsustainable and creates adverse environmental, economic and social impacts. Energy efficiency, energy conservation and energy management are the key principles to creating sustainable energy and development solutions for the City, and its residents and businesses. We must conserve energy by promoting energy efficient land use, green urban and building design and alternative renewable energy systems, and we must plan and develop a healthy, green community by reducing greenhouse gas emissions and improving the air quality in the City of Brampton.

4.6.15.2.5 Given that the City intends to develop a long term energy plan for the City's Downtown, future proposals in the downtown may be required to submit studies that show how they contribute to the operation of the plan.

OMB Decision February 5, 2015 PL120151

4.6.15.2.6 A corporate energy management strategy for the City's owned facilities, operation and management programs and activities will be developed with a focus on increasing energy efficiency and reducing energy consumption to reduce greenhouse gas emissions and air pollution.

#### Water

The City of Brampton recognizes that surface and ground waters, including rainwater and snowmelt are valuable resources and are intrinsic to creating a healthy, complete community and protecting the natural heritage system. The City is committed to the protection, maintenance and management of the City's water resources, and will define sustainable water efficiency, conservation and management strategies, programs and activities in conjunction with the Province, Region of Peel and Conservation Authorities.

### **Cultural Heritage Resources**



Natural Heritage & Environmental Management



Brampton's rich cultural heritage is supported by the Flower City Strategy and the policies in Section 4.10 of this Plan, and celebrated through the annual Communities in Bloom competition. Brampton has developed a comprehensive Heritage Resources Management program for its architectural and archaeological site artefacts, traditions, and conservation of natural cultural heritage resources, such as landscapes, woodlots, wetlands, watercourses, valleys, lakes, flora and fauna within a defined areas, parks and historic corridors. Brampton recognizes that defined geographical areas of the City have been modified and characterized by human activity, and a holistic approach to natural and cultural heritage planning is necessary to protect the cultural heritage landscape. Conservation of natural and built cultural heritage is an integral part of the City's sustainable planning framework, especially in built up areas where intensification is planned.

#### 4.6.15.3 Hazardous Facilities

Certain industrial and commercial facilities and activities that involve manufacturing, use, handling, storage, transporting or disposing of hazardous materials present some risks to the general public and hazards to the environment. Hazard avoidance and reduction shall be achieved through land use planning in tandem with a process of risk identification, monitoring and management in accordance with the Provincial *Emergency Management Act*.

#### **Policies**

- 4.6.15.3.1 All sensitive development shall be directed away from potential man made hazards.
- 4.6.15.3.2 Hazardous facilities shall be separated from incompatible land uses and buffer zones shall be designated around these facilities. The designation shall include separation distance and other requirements specific to the identified hazard materials.
- 4.6.15.3.3 In planning development near a hazardous facility, consideration shall be given to the following factors:
  - The size of the new development in terms of number of users at any one time;
  - Type and quantity of hazardous materials onsite;
  - Vulnerability of individual using the development;
  - The proportion of time spent by individuals in adjacent land uses (eg. homes, shops, hotels);
  - Physical features of the development (eg. height of buildings, type of construction); and,
  - Ease of evacuation or other measures in the event of an emergency in an adjacent area.





The City's Fire and Emergency Services and Emergency Measures Office shall be consulted on these development plans.

### 4.6.15.4 Contaminated Sites and Waste Disposal Sites

Rehabilitation and revitalisation of contaminated lands is important to help ensure a clean and healthy environment. As well, redeveloping brownfield sites makes efficient use of land, resources and existing infrastructure, thus contributing to sustainable development. Development on, abutting or adjacent to a contaminated or potentially contaminated site must be assessed and remediated in accordance with the *Environmental Protection Act*, in particular Section XV.1 pertaining to brownfield assessment and clean up.

Under Part XV.1 of the EPA, the project proponent is required to file a Record of Site Condition (RSC) on the Ontario's Environmental Site Registry if the applicable standards are met for soil, ground water and sediment. An environmental site assessment (ESA) is required in order file a RSC. The ESA must be undertaken in accordance with the provision of Part XV.1 of the EPA and may be required in two phases. An initial assessment, known as Phase I ESA is required to determine the likelihood that one or more contaminants have affected all or part of the property. If Phase I ESA indicates that there may be contaminant(s) on site, a more detailed assessment i.e., Phase II ESA may be required to determine the location and concentration of one or more contaminants affecting all or part of the property. As well, a Phase II ESA is mandatory if residential development is proposed on a property that is previously used for industrial or certain commercial purposes as specified in the EPA.

Upon completion of the ESA and certification by the Ministry of Environment that the property meets the site condition standards or the property–specific standards, including remedial work if required, a RSC will be issued.

### **Policies**

- 4.6.15.4.1 Approval under Section 46 of the *Environmental Protection Act* from the Minister of Environment shall be required for a development proposal involving land previously used for waste disposal (within 25 years from the year when the use ceased operation). This approval shall be obtained prior to any approval granted by the City.
- 4.6.15.4.2 Where development is proposed on a contaminated or potentially contaminated site, the project proponent shall submit environmental site assessment and/or a Record of Site Condition (RSC), prepared by a qualified person and in accordance with Part XV.1 of the EPA, to the City prior to development.



Natural Heritage & Environmental Management



4.6.15.4.3 Where development is proposed on or within 500 metres of a known or suspected former waste disposal site, the following requirements shall be completed to the satisfaction of the City and the appropriate approval authority before approval is granted:

- Submission of technical studies (such as engineering study of residues, gas, leachate and hydrogeology) by a qualified engineer; and.
- (ii) Implementation of mitigation or remedial measures including those described in (i).
- 4.6.15.4.4 Notwithstanding policies 4.6.15.4.2 and 4.6.15.4.3 above, the land use designations on Schedule "A" of this Plan may be subject to review and the full range of uses may be restricted subsequent to site cleanup.
- 4.6.15.4.5 A Record of Site Condition is also required where property is changing use from a non-sensitive use, such as industrial or commercial, to a more sensitive use such as residential, institutional or parkland.
- 4.6.15.4.6 A 30-metre buffer zone shall be maintained around the perimeter of the fill area of a non-operating waste disposal site, where technical controls for leachate, or leachate and gas are required.
- 4.6.15.4.7 The Region of Peel will not accept dedication of lands which are contaminated or if there is the potential for contamination without a Record of Site Condition undertaken in accordance with the Provincial Policy Statement

### 4.6.15.5 Natural Hazards

Natural Hazards include Regulatory Storm floodplains, stability hazards of valley slope, and 100-year erosion and meader belt hazards of watercourse channels. Natural Hazards are based on data and/or mapping obtained from the Toronto and Region Conservation Authority and Credit Valley Conservation Authority, and/or reference guides developed by the Ministry of Natural Resources. Refinement of the boundaries of natural hazard areas may be made when subwatershed studies and other environmental studies are prepared as part of the development approval process from Blocks Plans to plans of subdivisions.

An important aspect of environmental planning and management is protecting public health and safety through eliminating, minimizing and mitigating the potential risks associated with natural and manmade hazards. This would be achieved through a proactive and precautionary approach to land use planning, in tandem with a process of risk identification, monitoring and management implemented in accordance with the Provincial Emergency Management Act.

OMB Order October 30, 2013 PL120151 PL130040 Section 4.6.15.5

# Natural Heritage & Environmental Management



### 4.6.15.5.1 Flooding Hazards

Located generally within the valleyland and watercourse corridors are areas which have been identified as a flood plain. These areas are usually low lands adjoining a watercourse, which has been or may be subject to flooding hazards. For the purposes of the City of Brampton, the flooding hazard has been measured based on the flood resulting from the Regional Storm Event that occurred in 1954. This flood hazard zone is better known as the floodplain which may be referred to as the floodway where a One Zone concept is applied.

#### **Policies**

- 4.6.15.5.1.1 Development and site alteration shall not be permitted within a floodplain given the risk to public health and safety and/or property damage. Notwithstanding this, there are some exceptions where development and site alteration may be permitted. These include:
  - i) in those exceptional situations where a Special Policy Area has been approved; or
  - ii) where the development is limited to uses which by their nature must locate within the floodway, including flood and/or erosion control works or minor additions to existing buildings or structures or passive non-structural uses which do not affect flood flows.

These proposals shall be supported by detailed studies such as floodproofing or flood protection measures, subject to the approval of the City and the policies and standards of the Province and relevant Conservation Authority.

- 4.6.15.5.1.2 At no time will development or site alteration be permitted in the floodplain where the uses are:
  - i) an institutional use associated with hospitals, nursing homes, pre-school, school nurseries, day care and schools, where there is a threat to the safe evacuation of the sick, the elderly, persons with disabilities or the young during an emergency as a result of flooding, failure of floodproofing measures or protection works, or erosion;
  - ii) an essential emergency service such as that provided by fire, police and ambulance stations and electrical substations, which would be impaired during an emergency as a result of flooding, the failure of floodproofing measures and/or protection work and/or erosion; and,

OMB Order October 3, 2014 PL120151 Section 4.5.15.5.1



Credit River

Natural Heritage & Environmental Management

City of Brampton Official Plan 2006 September 2020 Consolidation

FLOWER CITY



- iii) associated with the disposal, manufacturing, treatment or storage of hazardous substances.
- 4.6.15.5.1.3 For those floodplain areas where Two Zone or Special Policy Area status has been approved, site specific policies related to development and redevelopment will be detailed in the relevant Secondary Plans.



#### 4.7 RECREATIONAL OPEN SPACE

OP2006-43 Section 4.7

The City of Brampton is known for its extensive system of parks, pathways and open spaces. Not only is the recreational open space system important for the health of our City, but it also provides numerous benefits to residents and visitors of Brampton such as opportunities to participate in a variety of recreational activities, a contrast from the built environment as well as neighbourhood and inter-neighbourhood pathway connections. The recreational open space system is an integral component of the established communities in Brampton and will continue to be a key component as new communities are developing.

The City's Open Space System consists of both natural and cultural heritage as well as recreational open space features. The policies related to environmental open space are included in the Natural Heritage and Environmental Management Section of the Official Plan (Section 4.6). The recreational open space network is made up of Public Parkland, Conservation Areas and Private Commercial Recreation.

While recreational open space is an integral component of sustainable development, policies aimed at achieving sustainable development have been included in various sections of the Official Plan including Environmental Management, Cultural Heritage, Transportation, Residential and Development and Civic Design.

Policies aimed at promoting healthy, active communities through the safe, equitable and accessible planning of public spaces as well as the provision of opportunities for pedestrian and non motorized movement are in accordance with Pillar 3.0 Protecting Our Environment, Enhancing Our Community and Pillar 5.0 Community Lifestyle of the City's 'Six Pillars' Strategic Plan and provincial policies including the Provincial Policy Statement 2005 and the Growth Plan for the Greater Golden Horseshoe.

In addition to the Official Plan, there are a number of other documents that provide further policy guidance on recreational open space such as the Pathways Master Plan, which includes strategies for the long-term development of a citywide pathways system, and the Development Design Guidelines, which provide designbased criteria under which open space shall be provided and developed. The multi use trail system in Brampton has both a recreational and a utilitarian component. Due to the importance of these multi-use trails in providing active transportation the multi-use trail policies have been included within the Transportation section of the Official Plan (Section 4.5.6). In addition, the City is guided in its ability to provide open space by Provincial legislation such as the Planning Act which affects taking of land or cash for parks purposes and the Development Charges Act which among other things, prescribes rules around the development of open space.

Through the City's Parks, Culture & Recreation Master Plan, which will provide further detail on recreational open space policies and recognizes the importance of an integrated open space system, the City is committed to the completion and ongoing monitoring and updating of the Pathways Master Plan



Ken Whillans Square, Downtown Brampton





5.0 Community Lifestyle



Gage Park Downtown Brampton

Recreational Open Space







Brampton Soccer Leagues

OMB Order February 5, 2015 PL120151 Objective i)

### **Objectives**

It is the objective of the recreational open space policies to:

- a) Conceptually identify Brampton's recreational open space lands;
- b) Establish a system of parks and recreation facilities that accommodates a wide array of recreation, leisure, cultural and environmentally-focussed opportunities catering to persons of varying abilities and cultural backgrounds;
- c) To provide opportunities for a choice of recreational activities including: indoor and outdoor experiences, observation and appreciation of nature, athletic pursuits, social interaction and relaxation;
- d) Establish a hierarchy for municipal parks that responds to the public need and can adapt to changes in those needs and preferences in the future;
- e) Ensure that new recreational open space lands are adequately provided for through the planning process having regard for their compatibility with adjacent land uses;
- f) Provide a recreational open space system that supports the development of a City-wide, multi-use, recreational pathways network, having regard for the City of Brampton Pathways Master Plan and the Development Design Guidelines;
- g) Consider the planning and design of new pathway routes in a manner that promotes a safe, efficient and effective active transportation network;

OP2006-43

- h) Encourage the conservation and incorporation of significant natural heritage features into the recreational open space system, where appropriate, having regard for long term sustainability of these areas;
- i) Manage, restore and where possible, enhance recreational open space to support and link elements of the natural heritage system;
- Provide opportunities within open space features, both parks and natural and cultural heritage areas, which foster a better community and resident understanding and appreciation of environmental education and stewardship;

OP2006-43

- k) Locate and design active open space areas such that they enhance the character and safety of neighbourhoods; and,
- 1) To encourage the private sector to provide recreational facilities.

Recreational Open Space







### 4.7.1 General Recreational Open Space

#### **Policies**

- 4.7.1.1 Recreational open space includes City, and Community Parks, conservation areas, Cemeteries and Private Commercial Recreation facilities. These uses are generally depicted on Schedule "E" Major Recreational Open Space of this Plan. Natural heritage features and areas are shown for context purposes.
- 4.7.1.2 The Open Space designation on Schedule "A" indicates major open space features. These features include public and private open space, valleylands/watercourse corridors, wetlands and woodlands. Many of these environmental features have been recognized as having city-wide, regional or provincial significance, as described in Section 4.6 Natural Heritage and Environmental Management.
- 4.7.1.3 In addition to the features shown on Schedules "A" and "E" of this Plan, there are additional recreation open space lands such as Neighbourhood Parks that are identified as part of Secondary and Block Planning.
- 4.7.1.4 Development is generally prohibited within recreational open space areas identified on Schedule "E" with the exception of recreational and cultural facilities, conservation projects, cemeteries, public transit and essential public works and utilities.
- 4.7.1.5 The City has developed a Parks, Culture & Recreation Master Plan which will be updated periodically and will provide more detailed policies related to the provision of recreational facilities and service levels. The Parks, Culture & Recreation Master Plan will be formulated on the basis of the policies contained in this Plan and will be adopted by Council.
- 4.7.1.6 The provision of recreational facilities within public parkland will be responsive to the needs as determined by the Parks, Culture & Recreation Master Plan.
- 4.7.1.7 Relevant documents from all City Departments, Credit Valley Conservation Authority and the Toronto and Region Conservation Authority will be reviewed regularly to determine if amendments are required to the recreational open space policies of the Official Plan.
- 4.7.1.8 Where lands identified on Schedule "E" of the Official Plan are under private ownership, it shall not be construed that such areas are free and open to the general public or are to be acquired by the municipality or any other public agency to facilitate the development of the open space



Dincor Park Block



Fletcher's Meadow Trans Canada Pipeline Pathway

Recreational Open Space



system. However, consideration will be given to public acquisition of these lands through the development approval process.

- 4.7.1.9 In accordance with the Development Design Guidelines, the City shall encourage the creation of vistas blocks (to be conveyed to the City gratuitously) to provide strategic views and vistas onto dedicated open space (valley lands, storm water management ponds, and woodlands) to reinforce land use patterns and to enhance their visibility of such open space blocks. In addition, parks and community facilities are encouraged to locate at the termination of primary streets and areas that can be seen from multiple directions to enhance visual character and strengthen community elements.
- 4.7.1.10 In accordance with the valleylands and watercourse corridors policies in Section 4.6.7 and in consultation with the appropriate Conservation Authority, the City may consider the use of lands identified on Schedule "E" of this Plan, which are also identified as Valleylands/Watercourses on Schedule "D" for predominantly passive recreational purposes.
- 4.7.1.11 The design of the recreational open space system will be enhanced through interconnections of the City's pathways and multi-purpose trail systems as detailed in the Pathways Master Plan.
- 4.7.1.12 All parks and recreation facilities will be designed and developed to accommodate a wide range of passive and active activities in accordance with assessed need.
- 4.7.1.13 In instances where recreational open space (as designated on Schedule "E") abuts natural heritage features (as designated on Schedule "D"), the exact boundaries of each designation will be determined based on watershed, subwatershed or environmental studies, if available, on a site-specific basis, based on site visits and input from the City and the appropriate Conservation Authority.
- 4.7.1.14 Significant treed areas within the City will be, wherever possible, incorporated into the open space network. Active recreational activities will generally not be promoted in such areas.
- 4.7.1.15 Stormwater management facilities will be utilized for passive recreation opportunities, where appropriate.
- 4.7.1.16 Recognizing that school sites contribute to the overall provision of recreational open space in a neighbourhood, the City of Brampton shall:
  - (i) Cooperate with the school boards in determining the locations, acquisitions, development, maintenance and activity programming of sites;
  - (ii) Continue to arrange with the school boards for the shared use of buildings, sports fields and parking facilities where feasible; and,



Fletcher's Meadow Trans Canada Pipeline Pathway



- (iii) Monitor the open space opportunities provided on school lands and if significant shifts are evident, amendments may be required to the recreational open space policies in the Official Plan.
- 4.7.1.17 The City may lease undeveloped private or public land within any land use designation and may contribute to site improvements for recreation facilities to address public demand for such facilities.
- 4.7.1.18 Development and maintenance of recreational open space shall incorporate the principles and objectives of Brampton's Flower City Strategy where feasible including the provision of all types of gardens including community gardens where appropriate.
- 4.7.1.19 Crime Prevention Through Environmental Design (CPTED) principles shall be applied in the design and location of open spaces to minimise the fear and incidence of crime.
- 4.7.1.20 The open space system may include features such as rooftop gardens, communal courtyards, squares, plazas and other urban spaces particularly in areas such as the Central Area but also throughout the city, where appropriate.

OP2006-43

### 4.7.2 Public Parkland

Public parkland will be acquired through the development process to provide the means to support both active and passive recreational pursuits. The classifications of parkland express distinct parkland functions, which occur at different scales and levels of accessibility.

Service levels for Public Parkland is, in part, established through historical inventories acquired in developed areas of the City and strived for in new, developing communities. These service levels have regard for the capabilities of the City to assemble parkland with the tools available–principally the parkland dedication provisions of the *Planning Act*.

### **Policies**

- 4.7.2.1 The City shall develop a system of parks and recreation facilities that provide a wide selection of leisure opportunities for residents of all ages, ability levels and socio-economic backgrounds by:
  - (i) Utilizing the tools available to maximize the service level for public parkland. Service level targets will be established in the Parks, Culture & Recreation Master Plan;



White Spruce Park Heart Lake Road

Recreational Open Space





Trans Canada Pipeline Pathway

- (ii) Requiring that as a condition of development or redevelopment, the dedication of parkland or cash in lieu of parkland dedication be provided in accordance with the *Planning Act* and Section 5.21 of this Plan;
- (iii) Ensuring that lands dedicated to the City for public parkland purposes are in a location and condition satisfactory to the City (tableland for which a building permit can be obtained, fully serviceable on soils that satisfy Ministry of the Environment guidelines); and,
- (iv) Designing and locating parks and associated recreation facilities with regard to the City's Development Design Guidelines, Crime Prevention Through Environmental Design criteria, and the City's Accessibility Technical Standards.
- 4.7.2.2 Public parkland will be provided in a manner that respects the objective of sound management of public expenditures.
- 4.7.2.3 Utility easements will not be permitted on tableland parkland unless the City is satisfied they do not negatively impact the programmed use of the park. Parkland dedication credit shall not be given for these easements.
- 4.7.2.4 The City shall, where feasible, utilize valleys, watercourses and other linear natural features as open space connections between parks.
- 4.7.2.5 The City will require developers of multiple residential developments (i.e. block townhouses and apartments) to provide on-site recreational facilities to supplement the public parkland system.
- 4.7.2.6 To meet the projected demand for parkland the City may accept a parkland dedication on lands other than those contained in the particular subdivision or development plan.
- 4.7.2.7 Where permitted by legislation, the City shall collect charges in conjunction with all development and redevelopment to fairly apportion the cost of undertaking remedial, restoration and enhancement measures including landscaping in valley and watercourse corridors, from upstream development, in recognition of the need to maintain and ensure the ecological integrity, functions and biodiversity of these lands in the total open space system.
- 4.7.2.8 The City shall give consideration to locating and developing facilities for high noise and light generating recreational activities in areas adjacent to compatible land uses.





### 4.7.3 Parks Hierarchy

A parkland hierarchy has been established that is characteristic of the distribution and demand needs of the community, which includes City, Community and Neighbourhood Parks. Neighbourhood parks form an integral part of the recreational open space system, however they are not identified on Schedules "A" and "E" of this Plan. The precise distribution of such parks will be determined in Secondary Plans, Community Block Plans or other planning programs in accordance with the policies of this Plan.

The service radii included within the parks hierarchy is currently under review and may be revised upon completion of the Parks, Culture & Recreation Master Plan.

### **4.7.3.1 City Parks**

### **Policies**

City parks serve the entire population of Brampton.

### 4.7.3.1.1 City Parks, where feasible shall:

- (i) Serve as destinations for active recreation and become focal points for the City of Brampton;
- Be located along arterial roads, preferably at the intersection of major streets to act as gateway features to communities and the City and serviced by transit;
- (iii) Provide a range of opportunities for both outdoor active and passive recreation which may include but is not limited to the following: a large playground, shade structure, multi-purpose court, multiple sports fields, lighting, seating areas, walkways, open active area, landscaping, floral displays, and buffer areas.
- (iv) Contain natural or cultural heritage features;
- (v) Contain "attraction" types of facilities (such as formal gardens, display greenhouses, animal farms, splash pad, skating rink etc.);
- (vi) Provide opportunities catering to the local neighbourhood and community;
- (vii) Be specialized parks, to provide a specific purpose (i.e. sports park);
- (viii) Contain recreation facilities that have specialized location requirements (such as senior citizen recreation centres);
- (ix) Contain other facilities or features that could be considered to be specialized in a city-wide context for any other specific reasons; and,



Chinguacousy Park

Recreational Open Space



- (x) Contain facilities that are primarily intended to serve residents from the whole City or a major sector thereof.
- 4.7.3.1.2 The size of City Parks shall depend on the shape and constraints of the property, and the specific programs for the park.
- 4.7.3.1.3 In the event that a new City Park is established in accordance with the requirements of the Parks, Culture & Recreation Master Plan, it shall be considered to be a permitted use within all other designations shown on Schedule "A" to this Plan and may also be specifically recognized on Schedules "A" and "E" without the necessity of an amendment to this Plan.

### 4.7.3.2 Community Parks

Community parks shall be located throughout the City, to provide active, indoor and outdoor recreational-oriented parkland and facilities.

#### **Policies**

- 4.7.3.2.1 Community Parks, where feasible shall:
  - (i) Be planned as focal points for the community, generally located at the intersection of arterial roads or major thoroughfares, the street pattern shall ensure significant frontage of the park on adjacent streets to promote views and reinforce their focal nature and parking shall be accommodated on-site with minimum exposure to the street.
  - (ii) Be in locations serviced by transit.
  - (iii) Provide a range of opportunities for outdoor active and passive recreation which may include but is not limited to the following: a large playground, shade structure, multi-purpose court, splash pad, multiple sports fields and associated flood lighting, seating areas, walkways, lighting, open active area, landscaping, floral displays, and buffer areas.
  - (iv) Incorporate natural or cultural heritage features.
  - (v) Contain a recreation centre complex which may contain but is not limited to the following amenities, or combination of amenities: one or more arenas, one or more indoor soccer fields, indoor courts, swimming pool, fitness facilities, snack bar, and community space.
  - (vi) Generally be in the range of 10 to 12 hectares (25 to 30 acres) of tableland.
  - (vii) Generally be located to serve 15,000 to 20,000 persons within a 3.0 kilometre (1.86 mile) radius.



Etobicoke Creek Pathway System

# Recreational Open Space



- 4.7.3.2.2 The size of a community park in a specific location will depend on the shape and constraints of the property, the specific program for the park based on recreational needs and other criteria outlined in the Parks, Culture & Recreation Master Plan and more detailed evaluations undertaken in an Open Space Study.
- 4.7.3.2.3 Where practical, Community Parks should be located adjacent to senior elementary or secondary school sites to allow for the shared use of buildings, sports fields and parking facilities.

### 4.7.3.3 Neighbourhood Parks

Neighbourhood Parks generally represent the smallest park type, servicing the needs of the immediate or local neighbourhood.

#### **Policies**

- 4.7.3.3.1 Neighbourhood Parks where feasible shall:
  - (i) Provide a range of opportunities and experiences for active and passive recreation which may include but is not limited to the following: a playground, shade structure, multi-purpose court, seating areas, walkways, lighting, open active area, landscaping, floral displays, and buffer areas.
  - (ii) Incorporate natural or cultural heritage features as appropriate.
  - (iii) Be preferably located at the corner of two streets and when a Neighbourhood Park is associated with a school, the school block and school building should dominate the intersection of the two streets.
  - (iv) Be planned and designed to be focal points for neighbourhoods generally with at least two street frontages, and have residential development fronting on to the Neighbourhood Park where practical to create visually attractive edges with no dwellings backing onto these facilities.
  - (v) Generally be in the range of 0.8 to 1.2 hectares (2 to 3 acres).
  - (vi) Generally serve 4,000 to 5,000 people within a 0.4 kilometre (1/4 mile) radius.
  - (vii) Be provided within a shorter service radius if a major barrier (such as a highway, major or minor arterial road, natural features and other areas that do not allow safe crossing) results in an area that is not serviced.



Cottrelle Park



Fletcher's Parkette

### Recreational Open Space



- 4.7.3.3.2 In addition to the Neighbourhood Parks described above, there may be other Neighbourhood Parks that would be located during the Community Block Planning Process. They may not meet all of the criteria described in Policy 4.7.3.3.1 above. This flexibility enables the City to monitor the characteristics of the development and ensure that all areas are serviced with recreational open space.
- 4.7.3.3.3 Neighbourhood Park blocks less than 0.5 hectares (1.2 acres) will only be permitted in exceptional cases and in special situations including neighbourhood inconvenience, absence of activity opportunities or where there is a distinct shortage of open space alternatives or requirement for meeting certain urban design or community building objectives. In these circumstances the City may seek to provide alternative provision models provided that all other provision standards can be achieved (e.g. adequate buffering to limit nuisance, safety, etc.)

### 4.7.4 Natural Heritage Features

#### **Policies**

- 4.7.4.1 Where recreational open space lands include or abut natural heritage features such as woodlands, wetlands, valleylands and watercourse corridors, the relevant policies in Section 4.6 must be applied to ensure the protection of these features and the environmental functions and linkages they perform.
- 4.7.4.2 When considering the location of parks, the City shall examine the potential for the integration of natural features such as woodlands, hedgerows, significant natural features, cultural heritage landscape, undulating topography and areas performing an important ecosystem function. These factors should be considered while having regard for the tolerance of these features to the type of recreational usage expected in a particular park.
- 4.7.4.3 In instances where a park site is located on relatively flat topography, it may be appropriate to re-grade certain areas of the site to create topographical relief, provided that site drainage can be addressed.
- 4.7.4.4 When developing and maintaining parks, every effort should be made to not disturb any natural features that are integrated within or abutting the site.
- 4.7.4.5 The City shall manage, restore and where possible, enhance recreational open space to support and link elements of the natural heritage system.



Professors Lake

OMB Order February 5, 2015 PL120151 Section 4.7.4.5

Recreational
Open Space
City of Brampton Official Plan 2006
September 2020 Consolidation





### 4.7.5 Conservation Areas

### **Policies**

- 4.7.5.1 Conservation Areas designated on Schedule "E" of this Plan include lands owned by either Credit Valley Conservation or Toronto and Region Conservation Authority. In some instances the lands are owned by the Conservation Authority but operated and maintained by the City of Brampton through separate agreements.
- 4.7.5.2 Conservation Areas identify lands to be used for land and resource management, water management, flood control or related conservation purposes, or for public indoor/outdoor recreation and related facilities, which serve a population base extending beyond the City of Brampton.
- 4.7.5.3 Public use of Conservation Areas should be encouraged to the greatest extent practical while considering any site-specific environmental sensitivity.
- 4.7.5.4 In planning, developing or programming Conservation Areas, the City and Conservation Authorities shall work together to ensure coordination and have regard for opportunities to develop local, regional and inter-regional linkages as a component of the total open space system.

### 4.7.6 Private Commercial Recreation

### **Policies**

- 4.7.6.1 Private Commercial Recreation as designated on Schedule "E" shall include major outdoor private commercial recreation uses such as golf courses, driving ranges, swimming pools, sports courts and other similar uses and structures that are not publicly owned.
- When new private commercial recreation facilities are developed, they will be designated Private Commercial Recreation on Schedule "E" and on the relevant schedules in the applicable Secondary Plan. Existing commercial recreation facilities with an existing Secondary Plan designation other than commercial recreation may develop in accordance with that designation.
- 4.7.6.3 The City shall ensure that permitted uses and structures are appropriately designed and screened to minimize the potential impact on adjacent uses, in accordance with Section 4.11 Urban Design of this Plan.



Fletchers Creek Valley - Naturalization



Lionhead Golf Course

Recreational Open Space



### 4.7.7 Secondary Plan Considerations

### **Policies**

- 4.7.7.1 The Secondary Plan process shall adequately addresses the appropriate factors to support the selection and designation of more detailed elements of the open space system that are not identified on Schedule "A" or "E" of this Plan.
- 4.7.7.2 Secondary Plan studies shall include appropriate analysis and evaluation to support designations and policies prescribing the detailed role and locations of open space elements that are on Schedules "A" and "E" of the Plan.
- 4.7.7.3 During the Secondary Planning process, specific existing or potential use of lands designated Major Recreational Open Space on Schedule "E" of this Plan will be identified.
- 4.7.7.4 A financial analysis study may be required at the Secondary Plan stage to phase open space acquisition and development, to ensure that such phasing matches forecasts of overall development rates and of the associated open space related revenue flows.
- 4.7.7.5 For each Secondary Plan, an Open Space study will be completed which will:
  - (i) Determine the amount, type and proposed location of recreational open space required to serve the population of the new Secondary Plan based on the policies in the Parks, Culture & Recreation Master Plan;
  - (ii) Determine the appropriate use of all the open space lands which shall be consistent with the concurrent results and findings of the subwatershed management study and the evolving overall land use concept for the Secondary Plan and the recreational needs identified in the Parks, Culture & Recreation Master Plan;
  - (iii) Integrate unique attributes of the Secondary Plan into the planning of the open space system for the Secondary Plan;
  - (iv) Identify possible connections between open spaces (such as natural features, valleylands, school sites and parks), both within the Secondary Plan area and to open space elements in adjacent Secondary Plans;
  - (v) Identify City Wide and Community pathways based on their location as identified in the Pathways Master Plan; and,
  - (vi) Develop design and landscaping guidelines to ensure that an acceptable theme or design is carried throughout the overall Secondary Plan open space system.







- 4.7.7.6 The following recreational open space elements of a Secondary Plan are to be acquired or received for public use by the City in accordance with parkland dedication and acquisition policies of the Official Plan:
  - City Parks, Community Parks, and Neighbourhood Parks;
  - Some utility corridors (TransCanada Pipeline right-of-way, electric transmission facilities or easements as applicable); and,
  - Tableland linkages and tableland portions of pathways.
- 4.7.7.7 Some public open space or other public use land may be required in conjunction with development or subdivision plan approval, notwithstanding the fact that such land areas are not identified on Secondary Plans. These may include lands required to achieve the protection of significant tree specimens, walkways, buffers or minor drainage facilities including detention ponds.
- 4.7.7.8 When locating all parks in the hierarchy, providing adequate recreational open space within the designated service radii is the first priority. Where appropriate, the City will locate recreational open space where there are opportunities to preserve the following:
  - (i) Specimen trees and hedgerows that can tolerate the type of recreational usage expected in a particular park;
  - (ii) Cultural landscapes;
  - (iii) Significant natural features and undulating topography; and,
  - (iv) Areas performing an important ecosystem function.
- 4.7.7.9 Some forms of Neighbourhood Parks may not be designated in new Secondary Plans. The location of additional Neighbourhood Parks will be determined during the Community Block Planning process and where there is no Block Plan, they may be identified as part of the draft plan of subdivision process. This enables the City to monitor the characteristics of the development and ensure that all areas are serviced with recreational open space.





### 4.7.8 Community Block Plan Considerations

#### **Policies**

- 4.7.8.1 Recreational open space requirements to be addressed at the Community Block Plan Stage include the following:
  - (i) Determine the site-specific locations of all parks within the Parks Hierarchy outlined in Section 4.7.3;
  - (ii) Refine connectivity/linkage between all types of open space;
  - (iii) Build on the City-wide and Community pathways identified in the Secondary Plan to create neighbourhood pathway connections to school sites, recreation centers, libraries, parks, commercial sites and other destinations within the boundaries of the Community Block Plan area; and,
  - (iv) Identify opportunities for open space components to also provide a design element within the Community Block Plan area.

### 4.7.9 Open Space Linkages

In addition to the open space linkages identified below, the City of Brampton is committed to establishing a system of multi-use trails in accordance with Schedule "C1" of this Plan and the Brampton Pathways Master Plan. The policies related to the multi-use trails are included in Section 4.5.6 (Transportation) of this Plan.

### **Policies**

- 4.7.9.1 To achieve a linked system of open space by considering the following:
  - (i) The use of pedestrian underpasses where safe and practical;
  - (ii) Acquisition, maintenance and enhancement of valley and watercourse corridors, realigned drainage features and swales, hedgerows and other linear natural features and conservation buffers, as appropriate;
  - (iii) Utility rights-of-way, easements across private lands and similar means as feasible;
  - (iv) Buffer areas to storm water management ponds; and,
  - (v) Tableland connections where natural heritage feature system connections are not available and/or not feasible, due to private land ownership.





### 4.7.10 Specific Needs of Residents

### **Policies**

- 4.7.10.1 Public participation will be a key component in the preparation and periodic update of the Parks, Culture & Recreation Master Plan. The Master Plan will assess the needs in the City of Brampton with a corresponding strategy for implementation.
- 4.7.10.2 Resident participation may be involved in the design, redesign and programming of Community Parks, City Parks and recreation facilities. Such means as public meetings, surveys and workshop sessions may be used to foster the involvement of residents.
- 4.7.10.3 The City shall, where feasible, ensure that indoor and outdoor recreation facilities are designed or improved in a manner that is accessible in accordance with the City's Accessibility Technical Standards.
- 4.7.10.4 Based upon the needs identified in the Parks, Culture & Recreation Master Plan and through public consultation programs, the City shall consider the establishment of recreation programs for residents with disabilities.
- 4.7.10.5 The City shall, where appropriate, initiate and encourage integration of residents with disabilities in programs offered to the general population.





#### 4.8 INFRASTRUCTURE AND UTILITIES

The City of Brampton is well served by a comprehensive network of infrastructure and utilities. In accordance with "Pillar Two: Managing Growth" of the City's Six Pillars Strategic Plan and the objectives of its Growth Management Program, infrastructure and related services are to be provided in a coordinated, timely fashion and maintained at a level that is financially sustainable and meets the needs of the existing community as well as the future growth. As well, the City will ensure that these provisions are consistent with the ecosystem planning approach and are environmentally sustainable.

For the purpose of this Plan, Utilities include Sanitary Sewerage, Water Supply, Gas and Oil Transmission Pipelines, Hydro-Electric Power, Telecommunications and Other Cabled Services, and Waste Management. These are provided by various government agencies, public bodies and the private sector.

Schedule "F" identifies the location of the existing and anticipated major infrastructure and utility installations including trunk sanitary sewer lines and water lines, major hydro transmission lines, the TransCanada Gas Pipeline and former waste disposal sites. The information on Schedule "F" is general in nature and is only intended to convey general information that was available at the time of adoption. If future servicing corridors differ from those shown on Schedule "F", it shall not be construed as a matter that requires an amendment to this Official Plan.

### **Objectives**

It is the objective of the Infrastructure and Utilities policies to:

- a) Promote green, sustainable infrastructure and utility development;
- b) Work with the Region of Peel and all utility providers on the planning and installation of all water, wastewater and utility infrastructure to ensure infrastructure is established and phased as appropriate to accommodate new growth particularly within areas where increased intensity is encouraged;
- c) Work with the Region of Peel and all utility providers to ensure infrastructure is provided in a timely and efficient manner;
- d) Provide full municipal sanitary sewer facilities which adequately serve the City of Brampton, except for lands designated Estate Residential in the Official Plan;
- e) Ensure that municipal water services are available to all development within the City of Brampton to service the anticipated growth for the city to 2031;

2.0 Managing Growth

OP2006-43 Section 4.8, objectives a, b, c, e





OP2006-43 Section 4.8, objectives f, g, h

### Objectives (cont'd)

- Recognize the City's surface and ground waters, including rainwater and snowmelt, as a valuable resource, and implement a hierarchy of stormwater management that will aid in protecting both surface and ground waters for potable water supplies;
- g) Ensure the safe and efficient provision of gas and oil transmission pipelines and related facilities, in an environmentally acceptable manner and of attractive design while servicing the anticipated growth to 2031;
- h) Ensure the efficient provision, by appropriate authorities, of hydro electric power and modern cabled services observing desired streetscape aesthetics and environmental conservation principles while servicing the anticipated growth to 2031;
- i) Ensure efficient and economic local waste management that safeguards the physical, environmental and social health of the community; and,
- j) Minimize the impact of solid waste disposal on the environment by optimizing the amount of resource recovery and recycling from solid waste.

### 4.8.1 Sanitary Sewerage

Sanitary sewer services are the responsibility of the Region of Peel, and are implemented in part through agreements with the Province. Two major water pollution control plants are located in the City of Mississauga near Lake Ontario that treat sewage collected from the South Peel Service Area which includes the Cities of Mississauga, Brampton and part of the Town of Caledon. These plants, Lakeview and Clarkson, will periodically require expansion as new development continues. Similarly, the Etobicoke Creek (East Peel) trunk from the Lakeview water pollution control plant, and the Credit River (West Peel) trunk from the Clarkson water pollution control plant will require upgrading correspondingly.

### **Policies**

- 4.8.1.1 Brampton expects that the Region of Peel will provide appropriate and timely sanitary sewerage facilities to serve the City's development subject to the following principles:
  - (i) Appropriate protection, conservation and mitigation of the natural heritage system features, functions and linkages in which sewers are to be installed;





- (ii) Operate sewer systems on a gravity flow basis to avoid the need for pumping stations to the extent practicable and feasible;
- (iii) Sanitary sewer collection systems designed on the basis of long term development patterns as provided for in this Plan or for the total development of the drainage area tributary; and,
- 4.8.1.2 The City shall not consider proposals for interim servicing of lands unless evaluated in the context of its Growth Management Program.


### 4.8.2 Water Supply

Schedule "F" provides a basic level of mapped information about the location of existing and anticipated major components of the piped water supply and distribution system. The Region of Peel is responsible for the supply and distribution of water throughout the Region including Brampton. For the urban areas in the southern part of Peel Region including Brampton, water is supplied under the South Peel Servicing Scheme. This is accomplished through a system of trunk feedermains, storage reservoirs and pumping stations.

Conservation is another important component of the water resource and the City of Brampton recognizes that all area municipalities have a responsibility in developing and implementing water conservation strategies.

### **Policies**

- 4.8.2.1 To continue to provide a potable water supply, the following policies apply:
  - (i) That water purification supply facilities and distribution works be installed and maintained in accordance with Provincial requirements to adequately service the built-up and new developing areas of the City.
  - (ii) That the design of water supply and distribution facilities be based on ultimate development within the South Peel Servicing Scheme area.
  - (iii) That new development obtains water via the South Peel Servicing System. Development which is dependent upon a significant level of water-taking may be subject to the approval of a hydrogeological investigation/study. These studies must demonstrate to the satisfaction of the City and Peel Region that there are adequate groundwater resources to accommodate the development without a negative impact on the quantity or quality of such resources, private wells in the immediate area, and natural heritage features, functions and linkages dependent on the groundwater ecosystem, particularly fish habitat and wetlands.



Chinguacousy Lions Club Water Tower

### Infrastructure & Utilities



- (iv) That as a condition of development approval, a proponent may be required to guarantee to rectify any adverse impacts on a private well by providing a new water source for the affected party.
- 4.8.2.2 To educate the public and business community on sustainable methods of water conservation, the City shall encourage education initiatives and support the Region of Peel and the Conservation Authorities in any programs related to water conservation.
- 4.8.2.3 Only limited new development is allowed to be serviced by private wells within the City's estate residential designation. Where new development is to be serviced by private wells(s) and septic tank systems, a hydrogeological investigation/study will be prepared to demonstrate that there will be no negative impact on the quantity or quality of groundwater resources. This study will be prepared to the satisfaction of the City, the Region and the local Conservation Authority.
- 4.8.2.4 In order to address potential cumulative impacts to existing private well supplies in urbanizing areas, the City shall require private well monitoring, protection or mitigation strategies as part of the development approval process.

### 4.8.3 Gas and Oil Transmission Pipelines

TransCanada Pipelines Limited operates one high pressure natural gas pipelines within its rights-of-way as identified on Schedule "F".

### **Policies**

- 4.8.3.1 The City shall request the appropriate authorities to ensure that the location, design and construction standards used for any gas or oil transmission pipelines through undeveloped areas within Brampton take into account potential effects and the ultimate urbanization pattern near or adjacent to that pipeline.
- 4.8.3.2 In the interest of public safety, it is desirable that the TransCanada gas pipeline right-of-way be isolated from the activities of building contractors and private homeowners and that no structures or excavations be permitted within a certain setback from the limits of the right-of-way, as set out by TransCanada Pipelines in accordance with the advice of the National Energy Board and the Ontario Fuel Safety Branch.



- 4.8.3.3 Crossings of the gas pipeline right-of-way by roads, services, utilities, drainage features or construction vehicles must be first authorized by TransCanada Pipelines. Such authorization must be obtained prior to the commencement of any crossing work and may require the proponent to enter into a crossing agreement with TransCanada.
- 4.8.3.4 Any excavation within 30 metres (98 feet) of the gas pipeline right-of-way involving power equipment or explosives is subject to authorization by the National Energy Board and advance notice to TransCanada Pipelines. A minimum setback of 10 metres shall be maintained from the limits of the pipeline right-of-way for all permanent structures and excavations. A reduced setback will be subject to the necessary municipal approval and demonstration that the safety and integrity of the pipeline will not be compromised.
- 4.8.3.5 Gas regulator facilities may be permitted on the lands in the Plan except lands designated Open Space, Special Study Area or Parkway Belt West subject to the following:
  - (i) Gas regulator facilities may be permitted as-of-right on lands zoned primarily for commercial, industrial, large institutional and agricultural purposes;
  - (ii) A site-specific zoning by-law amendment will be required to permit the establishment of a gas regulator facility in an area zoned primarily for residential purposes;
  - (iii) Gas regulator facilities on lands zoned primarily for commercial purposes or on lands abutting a residential zone shall be screened by means of opaque fencing and other means to minimize the visual effects of such facilities; and,
  - (iv) Where a gas regulator facility is established on lands zoned primarily for agricultural purposes but designated for urban development in this plan, the location and siting of such a facility shall take into account the type and pattern of the future urban development.
- 4.8.3.6 The City shall encourage the development of TransCanada's right-ofway for passive parkland or open space purposes subject to TransCanada's easement rights and the other provisions of this Plan.



Cell Tower – Mount Pleasant GO Station

### Infrastructure & Utilities



### 4.8.4 Hydro-Electric Power, Telecommunications and Other Cabled Services

#### **Policies**

- 4.8.4.1 The City shall endeavour to have local service power lines, telecommunications, and other cabled services located underground, where feasible. Above ground installations shall be visually screened by the use of "unique" utility box designs, street furniture, light standards and other streetscape elements in accordance with the Urban Design policies of this Plan and the City's Development Design Guidelines.
- 4.8.4.2 The City shall endeavour to ensure that utility installations for electric power and telecommunications services will not be permitted within residential areas if such installations are of a magnitude, function, or character incompatible with the surrounding residential environment, and are not required to service the residential area. In instances where the utility installations must be located in proximity to a residential area, the infrastructure will be located in a sensitive manner and designed to be compatible with the surrounding residential area in accordance with the Urban Design policies of this Plan.
- 4.8.4.3 The City shall endeavour to integrate utilities in future subdivision designs, by ensuring that services shall be located in road rights-of-way, wherever feasible.
- 4.8.4.4 The City shall endeavour to ensure that where utilities cannot be located in road rights-of-way, the provision of utility easements shall have minimal detrimental effect on the use of land and enjoyment of property.
- 4.8.4.5 Electric power supply facilities, including all works as defined in the *Power Corporation Act* (such as transmission lines, transformer stations and distributing stations), shall be permitted in any land use designation without an amendment to this Plan, provided that the planning of all such facilities has regard to the policies of this Plan and that such development satisfies the provisions of the *Environmental Assessment Act*, including regulations made under the *Act*, and any other relevant statutes. Furthermore, Hydro One shall consult with the City on the location of all new electric power facilities and submit for site plan approval and implement associated conditions of approval.
- 4.8.4.6 Electric power facilities including buildings not used directly for the generation and supply of power, shall comply with the other provisions of this Plan and the implementing Zoning By-law.



Jim Yarrow Municipal Transfer Station



- 4.8.4.7 All utility providers should confirm that serving requirements can be met as part of the block planning process, including locations for large utility equipment and utility cluster sites.
- 4.8.4.8 The City shall set criteria for the development of power generating plants including but not limited to:
  - land use compatibility;
  - urban design;
  - traffic;
  - environmental;
  - supply of employment lands; and
  - financial.
- 4.8.4.9 Telecommunication facilities shall be permitted in all land use designations except where (but not limited to) such factors as land use compatibility, natural heritage features or environmental considerations would otherwise preclude such an installation.

### 4.8.4.10 Power Generation (Fuel Combustion) Use

- (i) A Power Generation (Fuel Combustion) Use may only be permitted as a primary use on lands designated Industrial by way of a Site-Specific Zoning By-law Amendment, provided the use is located a minimum of 300 meters from a Sensitive Land Use, and where the following matters have been demonstrated to the satisfaction of the City:
  - the applicant shall demonstrate the appropriate traffic management measures through a Traffic Impact Study;
  - the applicant shall demonstrate appropriate wastewater and stormwater management measures;
  - the applicant shall provide appropriate urban design measures including visual screening of the operation;
  - the applicant shall provide sufficient development setbacks and/or buffers to protect, preserve and enhance the natural heritage system; and
  - the applicant shall provide a Fire Safety Consultant Report.
- (ii) Where it is required to provide the following information to support an application for a Certificate of Approval, as required under the Ontario *Environmental Protection Act*, the applicant shall provide the following information to the City:
  - Air Quality Impact Report; and



OP2006-009

### Infrastructure & Utilities



- Noise Study.
- (iii) Where the City requires a technical report from an applicant, as described in the foregoing, the City may, at its sole discretion, require a Peer Review of that technical report and may require the costs of such Peer Review to be borne by the applicant.
- (iv) Where a proposed use requires a Zoning By-law Amendment as provided for in the foregoing policies, the city may place a holding symbol on the zone that prevents the development from occurring until the City is satisfied that appropriate environmental approvals from the Province of Ontario or the Government of Canada have been granted. Specific actions or requirements for the lifting of the holding provision shall be set out in the City's Zoning By-law or the amendment thereto. Once the required conditions are satisfied, a by-law removing the holding symbol will be passed.
- (v) Through the Zoning By-law and Site Plan Control process, the City will manage outside storage associated with a Power Generation (Fuel Combustion) Use to address the visual and aesthetic mitigation, which may include the use of enclosed bins, containers, screening walls and/or landscaping, as well as pest and vermin control.
- (vi) Nothing in this Section shall affect the continuance of any legally existing Power Generation (Fuel Combustion) Use that existed legally on or before the date of passing of the Zoning By-law. The City may recognize the existing use in the Zoning By-law. However, the City, in co-operation with the affected businesses, shall attempt to reduce the number of non-conforming uses wherever possible according to the policies of this Plan.
- (vii) An application for the enlargement or extension of an existing legal non-conforming Power Generation (Fuel Combustion) Use shall be considered by way of a Site-Specific Zoning By-law Amendment or Committee of Adjustment permission, depending upon the nature of the proposal. Consideration of such applications shall be given based on the following:
  - a) the proposed expansion does not significantly increase the size of the existing use;
  - b) the proposed expansion does not further deteriorate the non-compliance with the minimum separation distances required in this Section of the Plan;



- c) the proposed expansion does not significantly increase its incompatibility with the surrounding area; and
- d) conditions that may minimize any potential nuisances can be imposed, including but not limited to: landscaping, screening, and setbacks.
- Sensitive Land Uses shall only be permitted in proximity to a (viii) Power Generation (Fuel Combustion) Use provided that they comply with policy 4.6.15.3 and they do not intrude into established separation distances described in policy 4.8.4.10 i).

#### 4.8.5 **Integrated Waste Management**

In accordance with the ecosystem planning approach and sustainable development principles of this Plan, the City supports a culture of conservation that promotes more efficient use of materials and resources, and the reduction of unnecessary waste generation. As well, every endeavour will be made by the City to ensure that waste disposal and treatment facilities and processes will have no adverse impact on the environment. Recycling and reuse of waste will continue to be promoted as an integral component of the City' sustainable integrated waste management strategy.

The Region of Peel is responsible for the collection, processing, transfer and safe disposal of waste generated by the area municipalities, while the latter are responsible for collecting and transporting non-residential waste to waste disposal sites operated by the Region.

The City has identified on Schedule "F" the former waste disposal sites /public sanitary landfill sites. All the public landfill sites in Brampton have ceased operation and are closed. The Caledon Sanitary Landfill is the only active public landfill in the Region of Peel.

For the closed landfill and other former waste disposal sites which are or potentially contaminated, rehabilitation and remediation is required to help ensure a clean and healthy environment. Re-use and redevelopment of these sites are also promoted as they represent more efficient use of land, resources and existing infrastructure, thus contributing to sustainability. Prior to development, land with known or suspected hazards must be rehabilitated and/or remediated in accordance with the Environmental Protection Act, and the Natural Heritage and Environmental Management policies of this Plan.

### **Policies**

4.8.5.1 The direction of waste management uses including thermal degradation, waste processing, transfer and disposal shall be guided by the policies of this Plan and the provisions of the Zoning By-law. In particular, the City shall ensure:

OP2006-43

OP2006-009

### Infrastructure & Utilities







Main Street

- (i) the compatibility between existing and proposed land uses (may vary by extent/intensity of the potential hazard);
- (ii) the adequate provision and efficient use of waste management systems;
- (iii) the protection of public health and safety;
- (iv) the protection of the natural heritage system;
- (v) the provision of an adequate transportation system, which directs truck traffic away from residential neighbourhoods; and
- (vi) appropriate site design, through such matters as access, aesthetics, safety, fire protection and protection of natural heritage features.

In this regard, the City shall:

- a) encourage and promote efforts to reduce, reuse, recycle and recover energy;
- b) promote sustainable local energy production and alternative energy sources that adhere to the foregoing; and
- c) promote extended producer responsibilities such as material recovery operations.

OP2006-43

4.8.5.2 Encourage that all waste material be considered a potential resource stream and the City and local businesses should investigate options for establishing new value-added products or services from existing water resources.

### Solid Waste

- 4.8.5.3 Collection and direct haul of residential waste to waste disposal sites, as well as the coordination of the overall waste management system, is the responsibility of the Region of Peel.
- 4.8.5.4 The City recognizes that the Region will endeavour to establish disposal and transfer facilities within the region to equitably serve the citizens of the Region in the most economical and environmentally acceptable manner available.

Infrastructure & Utilities





- 4.8.5.5 The City shall continue to encourage the Region of Peel to initiate resource recovery programs and provide resource recovery facilities, consistent with the financial means of the Region and available markets for recovered resources.
- 4.8.5.6 The City shall encourage households and businesses to recycle solid waste materials, and the City may undertake such activity when practicable and compatible with the overall waste management system of the Region.
- 4.8.5.7 The City shall also encourage any cost effective and practical programs to reduce the quantities of solid waste generated at source.

### Transfer Stations, Incinerators and Waste Processing Plants

### 4.8.5.8 Waste Disposal Uses

Waste Disposal Uses may only be permitted on lands designated Industrial on Schedule "A", subject to the specific policies for the following types of Waste Disposal uses as outlined in Section 4.8.5.8 of this Plan.

Through the Zoning By-law and Site Plan Control process, the City will manage outside storage associated with Waste Disposal Uses to address the visual and aesthetic mitigation, which may include the use of enclosed bins, containers, screening walls and/or landscaping, as well as pest and vermin control.

Sensitive Land Uses shall only be permitted in proximity to a Waste Disposal Use provided that they comply with policy 4.6.15.3 and they do not intrude into established minimum separation distances described in policy 4.8.5.8.

### 4.8.5.9 Non-Hazardous Solid Waste Transfer Use or Non-Hazardous Solid Waste Processing Use

- (i) Non-Hazardous Solid Waste Transfer Use or Non-Hazardous Solid Waste Processing Use, may only be permitted on lands designated Industrial, provided the use is located a minimum of 300 meters from a Sensitive Land Use, and where the following matters have been demonstrated to the satisfaction of the City:
  - the applicant shall demonstrate the appropriate traffic management measures through a Traffic Impact Study;



Brampton Community Recycling Centre Chrysler Drive

OP2006-009

OP 2006-009 (all of Section 4.7.5.8)





- the applicant shall provide an Operational Management Plan to demonstrate how they will manage litter, vermin and odour;
- the applicant shall demonstrate appropriate wastewater and stormwater management measures;
- the applicant shall provide sufficient development setbacks and/or buffers to protect, preserve and enhance the natural heritage systems; and
- the applicant shall provide a Fire Safety Consultant Report.

Where it is required to provide the following information to support an application for a Certificate of Approval, as required under the Ontario *Environmental Protection Act*, the applicant shall provide the following information to the City

- Air Quality (including odour) Impact Report; and
- Noise Study.
- (ii) Notwithstanding Section 4.8.5.8 (i), Non-Hazardous Solid Waste Transfer Use or Non-Hazardous Solid Waste Processing Use may only be permitted by way of a Site-Specific Zoning By-law Amendment or Committee of Adjustment Permission, subject to meeting the four tests of the Planning Act, on lands designated Industrial, provided the use is located a minimum of 70 meters from a Sensitive Land Use, and where the following matters have been demonstrated to the satisfaction of the City:
- the applicant shall conduct a review of surrounding land uses to demonstrate the compatibility of the proposed facility with land uses in the potential influence area of the application;
- the applicant shall demonstrate that appropriate mitigation and/or buffering measures can be implemented to address any potential adverse impacts from the operation including, but not limited to noise, odour, vibration, dust, traffic and the impacts of an operational upset or accident;
- the applicant shall demonstrate the appropriate traffic management measures through a Traffic Impact Study;
- the applicant shall provide an Operational Management Plan to demonstrate how they will manage litter, vermin and odour;
- the applicant shall demonstrate appropriate visual screening of the operation;







- the applicant shall provide sufficient development setbacks and/or buffers to protect, preserve and enhance the natural heritage system; and
- the applicant shall provide a Fire Safety Consultant Report.

Where it is required to provide the following information to support an application for a Certificate of Approval, as required under the Ontario *Environmental Protection Act*, the applicant shall provide the following information to the City:

- Air Quality (including odour) Impact Report; and
- Noise Study.

### Thermal Degradation (Non-Energy Producing) Use or Thermal Degradation (Energy from Waste) Use

- (iii) Thermal Degradation (Non-Energy Producing) Use and Thermal Degradation (Energy from Waste) Use may only be permitted as a primary use on lands designated Industrial, provided the use is located a minimum of 1,000 meters from a Sensitive Land Use, and where the following matters have been demonstrated to the satisfaction of the City:
  - the applicant shall demonstrate the appropriate traffic management measures through a Traffic Impact Study;
  - the applicant shall provide an Operational Management Plan to demonstrate how they will manage litter, vermin and odour;
  - the applicant shall demonstrate appropriate wastewater and stormwater management measures;
  - the applicant shall provide appropriate visual screening of the operation;
  - the applicant shall provide sufficient development setbacks and/or buffers to protect, preserve and enhance the natural heritage systems; and
  - the applicant shall provide a Fire Safety Consultant Report.

Where it is required to provide the following information to support an application for a Certificate of Approval, as required under the Ontario *Environmental Protection Act*, the applicant shall provide the following information to the City:

- Air Quality (including odour) Impact Report; and
- Noise Study.





- (iv) Notwithstanding Section 4.8.5.8 (iii), Thermal Degradation (Non-Energy Production) Use and Thermal Degradation (Energy from Waste) Use may only be permitted as a primary use by way of a Site-Specific Zoning By-law Amendment on lands designated Industrial, provided the use is located a minimum of 300 meters from a Sensitive Land Use, and where the following matters have been demonstrated to the satisfaction of the City:
  - the applicant shall conduct a review of surrounding land uses to demonstrate the compatibility of the proposed facility with land uses in the potential influence area of the application;
  - the applicant shall demonstrate that appropriate mitigation and/or buffering measures can be implemented to address any potential adverse impacts from the operation including, but not limited to noise, odour, vibration, dust, traffic and the impacts of an operational upset or accident:
  - the applicant shall demonstrate the appropriate traffic management measures through a Traffic Impact Study;
  - the applicant shall provide an Operational Management Plan to demonstrate how they will manage litter, vermin and odour.
  - the applicant shall demonstrate appropriate wastewater and stormwater management measures;
  - the applicant shall provide appropriate visual screening of the operation;
  - the applicant shall provide sufficient development setbacks and/or buffers to protect, preserve and enhance the natural heritage system; and
  - the applicant shall provide a Fire Safety Consultant Report.

Where it is required to provide the following information to support an application for a Certificate of Approval, as required under the Ontario Environmental Protection Act, the applicant shall provide the following information to the City:

- Air Quality (including odour) Impact Report; and
- Noise Study.
- (v) Thermal Degradation (Energy from Waste) Use may only be permitted as an accessory use in the Industrial designation, provided that the source of waste input to the energy generation is a by-product of the principal use of the site.

#### Hazardous Waste Transfer Use of Mechanical Sterilization

(vi) Hazardous Waste Transfer Use for Hazardous Waste Chemicals or Manufacturing Intermediaries, or Medical, Veterinary or Pathological Waste, and Mechanical Sterilization of Waste may only be permitted on lands designated Industrial, provided the use is located a minimum of 300 meters





from a Sensitive Land Use, and where the following matters have been demonstrated to the satisfaction of the City:

- the applicant shall demonstrate the appropriate traffic management measures through a Traffic Impact Study;
- the applicant shall provide an Operational Management Plan to demonstrate how they will manage litter, vermin and odour;
- the applicant shall demonstrate appropriate wastewater and stormwater management measures;
- the applicant shall provide sufficient development setbacks and/or buffers to protect, preserve and enhance the natural heritage system; and
- the applicant shall provide a Fire Safety Consultant Report.

Where it is required to provide the following information to support an application for a Certificate of Approval, as required under the Ontario *Environmental Protection Act*, the applicant shall provide the following information to the City:

- Air Quality (including odour) Impact Report; and
- Noise Study.
- (vii) Notwithstanding Section 4.8.5.8 (vi), Hazardous Waste Transfer Use for Hazardous Waste Chemicals or Manufacturing Intermediaries, or Medical, Veterinary or Pathological Waste, and Mechanical Sterilization of Waste may only be permitted by way of a Site-Specific Zoning By-law Amendment on lands designated Industrial, provided the use is located a minimum of 70 meters from a Sensitive Land Use, and where the following matters have been demonstrated to the satisfaction of the City:
  - the applicant shall conduct a review of surrounding land uses to demonstrate the compatibility of the proposed facility with land uses in the potential influence area of the application;
  - the applicant shall demonstrate that appropriate mitigation and/or buffering measures can be implemented to address any potential adverse impacts from the operation including, but not limited to noise, odour, vibration, dust, traffic and the impacts of an operational upset or accident;
  - the applicant shall demonstrate the appropriate traffic management measures through a Traffic Impact Study;
  - the applicant shall provide an Operational Management Plan to demonstrate how they will manage litter, vermin and odour;
  - the applicant shall demonstrate appropriate wastewater and stormwater management measures;
  - the applicant shall provide appropriate visual screening of the operation;





- the applicant shall provide sufficient development setbacks and/or buffers to protect, preserve and enhance the natural heritage system; and
- the applicant shall provide a Fire Safety Consultant Report.

Where it is required to provide the following information to support an application for a Certificate of Approval, as required under the Ontario *Environmental Protection Act*, the applicant shall provide the following information to the City:

- Air Quality (including odour) Impact Report; and
- Noise Study.

### Hazardous Waste Processing Use or Thermal Degradation (Hazardous Waste) Use

- (viii) Hazardous Waste Processing Use for Hazardous Waste Chemicals or Manufacturing Intermediaries, or Medical, Veterinary or Pathological Waste, and Thermal Degradation (Hazardous Waste) Use for Medical, Veterinary or Pathological Waste may only be permitted on lands designated Industrial, provided the use is located a minimum of 1,000 meters from a Sensitive Land Use, and where the following matters have been demonstrated to the satisfaction of the City:
  - the applicant shall demonstrate the appropriate traffic management measures through a Traffic Impact Study;
  - the applicant shall provide an Operational Management Plan to demonstrate how they will manage litter, vermin and odour;
  - the applicant shall demonstrate appropriate wastewater and stormwater management measures;
  - the applicant shall provide sufficient development setbacks and/or buffers to protect, preserve and enhance the natural heritage system; and
  - the applicant shall provide a Fire Safety Consultant Report.

Where it is required to provide the following information to support an application for a Certificate of Approval, as required under the Ontario *Environmental Protection Act*, the applicant shall provide the following information to the City:

- Air Quality (including odour) Impact Report; and
- Noise Study.
- (ix) Notwithstanding Section 4.8.5.8 (viii), Hazardous Waste Processing Use for Hazardous Waste Chemicals or Manufacturing Intermediaries,





or Medical, Veterinary or Pathological Waste, and Thermal Degradation (Hazardous Waste) Use for Medical, Veterinary or Pathological Waste may only be permitted by way of a Site-Specific Zoning By-law Amendment on lands designated Industrial, provided the use is located a minimum of 300 meters from a Sensitive Land Use, and where the following matters have been demonstrated to the satisfaction of the City:

- the applicant shall conduct a review of surrounding land uses to demonstrate the compatibility of the proposed facility with land uses in the potential influence area of the application;
- the applicant shall demonstrate that appropriate mitigation and/or buffering measures can be implemented to address any potential adverse impacts from the operation including, but not limited to noise, odour, vibration, dust, traffic and the impacts of an operational upset or accident;
- the applicant shall demonstrate the appropriate traffic management measures through a Traffic Impact Study;
- the applicant shall provide an Operational Management Plan to demonstrate how they will manage litter, vermin, and odour;
- the applicant shall demonstrate appropriate wastewater and stormwater management measures;
- the applicant shall provide appropriate visual screening of the operation;
- the applicant shall provide sufficient development setbacks and/or buffers to protect, preserve and enhance the natural heritage system; and
- the applicant shall provide a Fire Safety Consultant Report.

Where it is required to provide the following information to support an application for a Certificate of Approval, as required under the Ontario *Environmental Protection Act*, the applicant shall provide the following information to the City:

- Air Quality (including odour) Impact Report; and
- Noise Study.

### Hazardous Waste Transfer Use or Hazardous Waste Processing Use

(x) To address the protection of public health and safety, Hazardous Waste Transfer Use or Hazardous Waste Processing Use for Severely Toxic Waste, Radioactive Waste, and PCB Waste may only be permitted on lands designated Industrial by way of Site-Specific Official Plan and Zoning By-law Amendments, wherein the City will review the characteristics of the proposed land use.





At a minimum, the following matters shall be demonstrated to the satisfaction of the City:

- the appropriateness of the land use in the context of surrounding land uses;
- the adverse impacts to the natural environment, including the natural heritage systems, can be avoided or mitigated;
- that appropriate mitigation and public safety measures can be implemented and secured through Site Plan approvals and/or Certificates of Approval, as required under the Ontario Environmental Protection Act;
- the appropriate environmental approvals from the Province of Ontario or the Government of Canada have been or will be granted; and
- that the application conforms to the intent and policies of the City of Brampton Official Plan.

### Thermal Degradation (Hazardous Waste) Use

- (xi) To address the protection of public health and safety, Thermal Degradation (Hazardous Waste) Use of Severely Toxic Waste, Hazardous Waste Chemicals of Manufacturing Intermediaries, Radioactive Waste, and PCB Waste may only be permitted on lands designated Industrial by way of Site-Specific Official Plan and Zoning By-law Amendments, wherein the City will review the characteristics of the proposed land use. At a minimum, the following matters shall be demonstrated to the satisfaction of the City:
  - the appropriate separation distance to ensure that a Sensitive Land Use, and a general public health and safety, are protected against adverse impacts from odour or emissions, which shall in no instance be less than 1,000 meters from a Sensitive Land Use;
  - the appropriateness of the land use in the context of surrounding land uses;
  - that adverse impacts to the natural environment, including the natural heritage systems, can be avoided or mitigated;
  - an analysis of the potential public health and safety risks in an
    accident or malfunction scenario and a description of the
    measures to prevent such accidents or malfunctions,
    contingency measures, and proposed means to protect public
    health and safety in the event of an accident or malfunction;
  - that appropriate mitigation and public safety measures can be implemented and secured through Site Plan approvals and/or Certificates of Approval, as required under the Ontario Environmental Protection Act;







- the appropriate environmental approvals from the Province of Ontario or the Government of Canada have been or will be granted; and
- that the application conforms to the intent and policies of the City of Brampton Official Plan and the relevant Secondary Plan.

### Mechanical Sterilization as an Accessory Use

(xii) Notwithstanding Sections 4.8.5.8 (vi) and 4.7.5.8 (vii), Mechanical Sterilization shall be permitted as an accessory use to hospitals, clinics, veterinary clinics and laboratories, wherever those uses are permitted by this Plan.

### New Sanitary Landfill Site

(xiii) New Sanitary Landfill Sites are not contemplated in the City of Brampton.

### **Peer Review**

(xiv) Where the City requires a technical report from an applicant, the City may, at its sole discretion, require a Peer Review of that technical report and may require the costs of such Peer Review to be borne by the applicant.

### **Holding Symbol**

(xv) Where a proposed use requires a Zoning By-law Amendment as provided for in the foregoing policies, the City may place a holding symbol on the zone that prevents the development from occurring until the City is satisfied that appropriate environmental approvals from the Province of Ontario or the Government of Canada have been granted. Specific action or requirements for the lifting of the holding provision shall be set out in the City's Zoning By-law or the amendment thereto. Once the required conditions are satisfied, a by-law removing the holding symbol will be passed.

### Legally Existing Waste Disposal Use

(xvi) Nothing in this Section shall affect the continuance of any legally existing Waste Disposal Use that existed legally on or before the passing of the Zoning By-law. The City may recognize the existing use in the Zoning By-law. However, the City, in co-operation with the affected businesses, shall attempt to reduce the number of non-conforming uses wherever possible according to the policies of this Plan.







### Legally Existing Non-Conforming Waste Disposal Use

- (xvii) An application for the enlargement of an existing legal nonconforming Waste Disposal Use shall be considered by way of a Site-Specific Zoning By-law Amendment or Committee of Adjustment permission, depending upon the nature of the proposal. Consideration of such applications shall be given based on the following:
  - a) the proposed expansion does not significantly increase the size of the existing use;
  - b) the proposed expansion does not further deteriorate the noncompliance with the minimum separation distances required in this Section of the Plan;
  - c) the proposed expansion does not significantly increase its compatibility with the surrounding area; and
  - d) conditions that may minimize any potential nuisances can be imposed, including but not limited to: landscaping, screening, and setbacks.

### Municipally Administered Waste Disposal Uses

(xviii) Waste Disposal Uses, including those involving hazardous waste, owned, operated or managed by or used for the purposes of a waste program administered by the City of Brampton or the Regional Municipality of Peel are permitted on lands designated Industrial, in accordance with the provisions of the Zoning By-law.





### Liquid Waste

4.8.5.10 No Hauled Sewage, Hauled Liquid Industrial Waste or Hazardous Waste shall be disposed of or handled at Sanitary Landfill Sites, Transfer Stations or Waste Processing Plants in Brampton unless approved by the Region and the City, in conformity with the relevant Acts and Regulations of the Provincial and Federal Governments.

### Certificates of Approval and Approval from Other Jurisdictions

4.8.5.11 The City will provide comments to the Ministry of the Environment on applications for Certificates of Approval, as required under the Ontario *Environmental Protection Act* or the Ontario *Water Resources Act*, for waste management uses in the City of Brampton. In addition, the City is circulated by adjacent municipalities when there are applications for planning approval in the vicinity of the City boundary. The City will encourage the applicable approval authority to request appropriate technical studies to support the applications. The City may request that it be provided those studies to assist the City's review and commenting process.

OP2006-009



# Our Future

### 4.9 INSTITUTIONAL AND PUBLIC USES

Brampton's rapid population growth has resulted in increased demand for public services and related infrastructure. Institutional and Public Uses include a full range of social, recreational, educational and public safety, security and protection services that are provided for the benefit of the entire community. Services within lands designated Institutional and Public Uses contribute to the creation of a complete community and are provided for the use and enjoyment of all residents without exclusion and irrespective of their social, economic or physical status. While physical or hard infrastructure like roads facilitates the movement of people and goods, services within the Institutional and Public Uses designation provides the social or soft infrastructure enhances the health, social well-being and the quality of life of the City's residents.

Services within Institutional and Public Uses designation are generally provided by various levels of government. The City of Brampton works with the Regional, Provincial and Federal governments and various external agencies to identify needs in the community and ensure efficiency in the delivery of public services and infrastructure.

Polices in the Institutional and Public Use section are consistent with and intended to achieve the goals of City of Brampton's Strategic Plan that forms the underlying foundation of the Official Plan.

### **Objectives**

OP2006-74

It is the objective of the Institutional and Public Uses policies to:

- a) Ensure the equitable allocation and integration of Institutional and Public Uses throughout the City;
- b) Encourage and support a partnership with all the providers of services in Institutional and Public Uses designation, including both public and non-profit agencies;
- c) Identify needs and location of institutional and public services and promote public awareness; and,
- d) Provide linkages between all major Institutional and Public Uses and other municipal services to ensure that these services are accessible to all residents of the community, including persons with disabilities.



5.0 Community Lifestyle



Flower City Campus







OP2006-044 Section 4.9.1.1

#### 4.9.1 General Policies

4.9.1.1 The City shall interpret the large scale Institutional Uses designation as shown on Schedule "A" to include hospitals, correctional institutions and associated facilities, colleges, universities, and public, major places of worship and related uses, military and cultural buildings, community recreation facilities, libraries and fire and police stations. Smaller scale institutional and public uses such as service clubs, day care centres, residential care facilities for more than 10 persons, and long term care centres shall be permitted as complementary uses within all relevant designations provided that such uses are specifically designated in the appropriate Secondary Plan.

Notwithstanding the foregoing, development, infilling and redevelopment for certain noise sensitive Institutional and Public Uses such as nursing homes and other types of residential care facilities, day care centers, schools and hospitals will not be permitted within the Lester B. Pearson International Airport (LBPIA) Operating Area.

- 4.9.1.2 The City may permit secondary uses in areas designated for Institutional and Public Uses so long as they do not detract from the development of the area for the main permitted use. These may include residential and convenience commercial uses which directly serve or are complementary to the primary institutional and public use.
- 4.9.1.3 The City shall, through Secondary and Block Planning, identify the specific type of Institutional and Public Uses designated on Schedule "A" of this Plan, and shall also identify those specific Institutional and Public Uses to be permitted within other designations of the Secondary Plan, such as libraries, day care centres and schools, together with certain use restrictions related thereto.
- 4.9.1.4 The City shall generally require that undeveloped small scale Institutional and Public Use designation in Secondary Plans be deemed to have an alternative use for Low Density Residential for the purpose of land value determination.
- 4.9.1.5 The City shall permit Residential Care Facilities for more than 10 persons within the Institutional and Public Uses designation indicated on Schedule "A" in accordance with the general policies of this Plan and also within the Residential and Commercial designations of this Plan provided that such use has been designated in the relevant Secondary Plan.
- 4.9.1.6 Development proposed within Institutional and Public Uses designation shall be subject to Site Plan Approval in accordance with the Province of Ontario *Planning Act*.





- 4.9.1.7 The City shall, in considering appropriate locations for Institutional and Public Uses during the preparation of Secondary and/or Block Plans and in reviewing development applications, have regard for the following principles:
  - (i) Convenient access to at least one arterial or collector road;
  - (ii) Access to public transit;
  - (iii) Integration with the host neighbourhood;
  - (iv) Access to municipal water and sewage disposal;
  - (v) Impact on ecosystem function and natural environmental features;
  - (vi) Central location within defined catchment or service area; and,
  - (vii) Accessibility for persons with disabilities.

### 4.9.2 Design

Buildings and structures in areas designated as Institutional and Public Uses have the potential to act as landmarks and focal points within the area of the community where they are located. Major Institutional Uses should be designated on Schedule "A" of this Plan and in Secondary and Block Plans so as to reinforce the significance of future development such as schools, libraries, community centres, and fire stations that will function as focal points within the community.

### **Policies**

- 4.9.2.1 Development proposals in Institutional and Public Uses designations shall be in accordance with the City's Development Design Guidelines.
- 4.9.2.2 Development in Institutional and Public Uses designations should promote sustainable management practices green infrastructure and green building design standards (such as the principles of Leadership in Energy and Environmental Design (LEED) which supports a framework for environmentally sustainable development;

### 4.9.3 Accessibility

Barrier free access to services and amenities is essential to achieving a truly vibrant City. The City has established the Accessibility Advisory Committee, and implemented the Accessibility Technical Standards to ensure that all residents of Brampton can live in a barrier free environment, including full access to all City







buildings. With the public sector taking the lead, the City shall promote barrier free access to private sector buildings and facilities as well as enforce the Ontario Building Code related to the provision of barrier free access.

#### **Policies**

- 4.9.3.1 The City shall ensure that all new public buildings are accessible to persons with disabilities and ensure that existing public and private buildings are adapted to be accessible, in accordance with the Ontario Building Code and the City of Brampton Accessibility Technical Standards.
- 4.9.3.2 The City shall encourage the use of the International Symbol of Access for all institutional and public buildings and structures to identify them as buildings that are accessible to persons with disabilities.

#### 4.9.4 Long Term Care Centres

The demand for special needs housing including long term care centres and retirement homes is growing as the population of Brampton matures. In opting for these types of housing, there is a strong tendency for Brampton residents to remain in the community closer to areas and places that are familiar to them. The provision of special housing in appropriate locations throughout the City is essential to improving access to these facilities and enhancing the range of choice of location available to older residents with special housing needs.

#### **Policies**

- 4.9.4.1 The City shall permit Long Term Care Centres in Institutional and Public Uses, Residential and Commercial designations in the Official Plan, subject to the following provisions:
  - (i) The long term care centre shall comply with all zoning requirements set out in the City's Zoning By-law;
  - (ii) In determining the suitability of a site for use as a long term care centre, due regard shall be given to:
    - (a) The accessibility of the site to public transportation, shopping facilities, Places of Worship, libraries, public parks and other community service facilities;
    - (b) Adequate vehicular ingress/egress and on-site parking;
    - (c) Adequate on-site landscaped open space suitable for passive recreational use by the residents of the home;
    - (d) Siting and landscaping to minimize any adverse impact on adjacent uses;





Tall Pines Long Term Care Centre



Woodhall Park Long Term Care Centre

### Institutional & Public Uses



- (e) Impact of the development on the ecosystem and natural environmental features;
- (f) Appropriate integration of the proposed use with adjacent uses and the host neighbourhood;
- (g) Access to municipal water and sanitary waste; and,
- (h) Accessibility for persons with disabilities.
- 4.9.4.2 The City shall encourage the use of the City of Brampton Accessibility Technical Standards in the design and improvement of Long Term Care Homes.

#### 4.9.5 Health Care Facilities

Health care facilities such as hospitals are primarily the responsibility of the Province of Ontario. The City of Brampton works in collaboration with senior levels of government to identify needs and ensure the provision of high quality health care facilities and related services to the community. Health care facilities are to be located in proximity to major roads for ease of access by all forms of transportation. Alternative access routes to Health Care Facilities are to be planned to provide options in times of emergency.

The Brampton Hospital campus of the William Osler Health Centre, located at the north east quadrant of Bramalea Road and Bovaird Drive, was a main health care facility in the City in 2007. With the development of the Brampton Hospital campus, the City will promote the Peel Memorial Hospital campus as providing an important health related function in the Urban Growth Centre and Central Area which will continue provide medical related services to the general public.

#### **Policies**

- 4.9.5.1 The City shall, in conjunction with the Region of Peel, continue to pursue funding from the Province and other sources for the development and improvement of Health Care Facilities in Brampton including reinvestment in the Peel Memorial Hospital campus located in the City's Urban Growth Centre and Central Area.
- 4.9.5.2 The City shall encourage and support the establishment of facilities that provide a comprehensive range of health care services within existing and new communities in locations accessible by public transportation.
- 4.9.5.3 The City shall support, in association with the Region of Peel, the establishment and expansion of private and public ambulatory care centres in Brampton.

OP2006-43

Institutional & Public Uses





Springdale Secondary School



Edenbrook Hill Public School (Fletchers Meadow)



St. Edmund Campion Secondary School

### Institutional & Public Uses

City of Brampton Official Plan 2006 September 2020 Consolidation 4.9.5.4 The City shall encourage the use of the City of Brampton Accessibility Technical Standards in the design and improvement of health care facilities.

#### 4.9.6 Educational Facilities

Educational facilities are to be located throughout the City based on identified needs and to provide opportunities for learning for all members of the community, including opportunities for life long learning. The City shall work in cooperation with the school boards and other educational services providers to ensure that educational facilities are located in close proximity to the population they are intended to serve to minimize automobile dependency and to maximize pedestrian access.

#### **Policies**

#### **Schools**

- 4.9.6.1 The City shall permit school sites and ancillary uses within Residential, Institutional and Public Uses, Retail and Industrial designations of this Plan, provided that they are specifically designated for the purpose in the appropriate Secondary or Block Plan.
- 4.9.6.2 The City shall, in the case of a proposed shift in the location of a designated school site at the subdivision approval stage, ensure that such changes be of a minor nature or that such a shift is designed to improve the centrality of the school site relative to its intended service area or to improve its overall functionality.
- 4.9.6.3 The City shall, during Secondary Planning, ensure that school sites are designated for a specific School Board and for a specific grade category to establish a priority claim and use for each site. Notwithstanding the preceding, a school site designation may be used for a different category of school or by the other School Board, rather than the designated board, if the latter should declare its intention not to use the site.
- 4.9.6.4 The City shall, in reviewing subdivision plans, ensure that each Secondary Plan designated school site is identified with a shape, size and frontage that conforms to the standards of the appropriate School Board.
- 4.9.6.5 The City in consultation with the school boards shall, in the Secondary Plan process, consider the designation of school sites abutting appropriate scale active parkland designations to allow for effective shared use of these related land uses including uses for parking purposes.





- 4.9.6.6 The City reserves the right to acquire all or a portion of any such designated school sites that are not required by either Board prior to their release for residential purposes so that such lands can be used to maintain an identified open space network or provide some of the recreation facilities that would otherwise have been provided on these designated school sites.
- 4.9.6.7 The City shall, as appropriate, prior to draft approval of any related subdivision plans, ensure that either a conventional Master School Agreement or a Special School Levy, or other mechanism satisfactory to the School Boards is in place to guarantee that the school sites designated in a Secondary Plan will be provided in the general locations indicated.
- 4.9.6.8 The minimum street classification for school frontage shall be a local road with a minimum 23 metre road right-of-way width or a collector road as defined in the applicable Secondary Plan.

### Satellite University/College Campus

- 4.9.6.9 The City shall encourage the development of a university or other institution of higher learning or a satellite campus of an existing institution in the City in Institutional and Public Uses designation to provide learning opportunities for residents of Brampton and to encourage residents to remain close to home while furthering their education.
- 4.9.6.10 The City shall encourage the use of the City of Brampton Accessibility Technical Standards in the design and improvement of educational facilities.

#### 4.9.7 Public Recreation Facilities

- 4.9.7.1 The City shall provide indoor and outdoor recreational facilities and programs to meet the needs of all residents to ensure physical, creative, social and intellectual opportunities in accordance with the Parks, Culture and Recreation Master Plan.
- 4.9.7.2 The City of Brampton Accessibility Technical Standards shall be applied in the design and improvement of all Public Recreation facilities owned and operated by the City.



Sheridan College



Powerade Centre

### Institutional & Public Uses



OP2006-044 all of Section 4.9.8



St Andrews Presbyterian Church

#### 4.9.8 Places of Worship

Places of Worship are religious institutions used for faith-based, spiritual purposes including religious worship, fellowship, religious teaching and charitable community outreach, and all associated activities that support these objectives. In addition, many Places of Worship provide social and community related functions and services, and often serve as the focal point of the community.

Accessory uses which are integral to the primary religious use include but are not limited to: classrooms for religious instructions, small-scale nursery or daycare facilities, assembly areas related to faith-based activities, kitchens and eating areas, fellowship halls, recreation facilities and administrative offices related to the place of worship, and one habitable living unit with up to 5 guest rooms. Accessory uses shall be permitted, unless specifically prohibited by the Lester B. Pearson International Airport Area policies of this Plan, or result in land use compatibility concerns.

Auxiliary uses are defined as uses that do not represent an integral part of the Place of Worship and the primary use of religious practices, but may be planned to function together on sites that are of a sufficient size to accommodate the use. Auxiliary uses shall include but not be limited to: cemeteries, schools which offer an academic program in addition to religious instruction, supportive housing, and assembly areas which have a commercial function operated on a profit-making basis such as banquet halls. Except for those uses permitted in the Zoning By-law, auxiliary uses will require a zoning amendment.

The City of Brampton recognizes the important role faith groups play and the contribution Places of Worship make to the objective of building sustainable, complete communities.

Places of worship policies shall be reviewed and monitored by the City in consultation with the Brampton faith communities on a regular basis and shall be amended or modified whenever it is deemed necessary to accommodate the diverse needs of existing and future faith groups.

Places of Worship may be located in a full range of land use designations to meet the diverse needs of the various faith groups, subject to the specific policies of the land use designation of the Official Plan in which they are proposed. Land use compatibility, traffic impacts, community integration and performance standards, which shall be implemented in the Zoning By-law must be taken into consideration to ensure the site is able to accommodate the functional demands of Places of Worship.



## Our Future

#### **Policies**

4.9.8.1 Places of Worship shall be generally permitted within the Residential, Central Area, Regional Retail, District Retail, Convenience Retail, Business Corridor, Industrial and Major Institutional designations of this Plan subject to the criteria specified in the land use designation, except where it is expressly prohibited in the applicable Secondary Plan.

Places of Worship may be permitted on lands designated Residential with the exception of areas designated "Estate Residential", subject to Sections 4.2.1.1 and 4.9.8.1 of this Plan where it has been demonstrated that they are compatible with the character of the surrounding residential area. "Estate Residential" areas are characterized by low density, low intensity forms of development on private servicing. Therefore, uses such as Places of Worship shall be directed away from these areas of the City.

Places of Worship shall not be permitted in areas designated "Upscale Executive Housing" unless through the comprehensive amendment to the specific Secondary Plan and Zoning By-law is demonstrated that the built form and site characteristics of the proposed Place of Worship can be physically integrated within the Upscale Executive neighbourhood, including but not limited to scale, access and parking.

In order to protect the designated employment lands within the City, Places of Worship shall be permitted in areas designated for employment purposes only in accordance with the criteria outlined in this Plan. The relevant Official Plan land use designation and implementing Zoning Bylaw will set out provisions and performance standards with respect to location and size.

Places of Worship shall be subject to the following general functional and land use compatibility criteria, as well as the specific criteria of the land use designation in which they are located:

- i) On-site parking shall be provided to accommodate regular worship attendance and other regular events in accordance with the City's Zoning By-Law standards, which are based on the worship area/person capacity of the Place of Worship. Sufficient parking shall be provided to meet typical peak demand, unless reduced standards or alternative arrangements, including shared parking or on-street parking are approved by the City.
- ii) Places of Worship shall be properly integrated into the surrounding neighbourhood in a manner that will not adversely impact adjacent land uses. The size, height, massing and scale of



St. Dimitar Bulgarian Eastern Orthodox Church

### Institutional & Public Uses





Hindu Temple

- the building shall be compatible with the character of adjacent uses.
- iii) Places of worship that include a sensitive land use, as defined by the Provincial Policy Statement (such as residences and day care centres), shall not be permitted in areas where they are likely to experience an adverse effect from contaminant discharges generated by a major facility, or within the Lester B. Pearson International Airport (LBPIA) Operating Area.
- iv) Places of Worship shall generally be located on arterial and collector roads, and not on local residential roads.
- v) Applications for a Place of Worship submitted under the Planning Act shall be subject to a planning review that takes into consideration the criteria set out in Section 4.9.8 and other relevant policies of the Official Plan, and shall demonstrate the ability to physically integrate the Place of Worship with the host neighbourhood in an appropriate manner, including but not limited to scale, access and parking. Exceptions to the criteria shall only be accommodated if it can be clearly demonstrated to the satisfaction of the City that the built form and site characteristics of the proposed Place of Worship and the surrounding neighbourhood can support the use.
- 4.9.8.2 The City shall designate reserve sites for Places of Worship
  - i) A ratio of one Place of Worship site per 10,000 persons will be used in determining the minimum number of sites to be reserved in secondary plan areas.
  - ii) Each reserve site shall have a minimum size of 0.8 hectares (2 acres). A variety of sizes and locations should be provided and distributed to meet the diverse needs and requirements of various faith groups.
  - iii) Reserve sites shall be retained for use as a Place of Worship for a period of five years from the date of assumption of the plan of subdivision containing such sites, unless in recognition of the community benefits, a voluntarily alternative process is formalized in agreements in which the end use of a reserve site for a Place of Worship is facilitated such as by providing for the means of valuation as the underlying same methodology/formula used to calculate the Educational Development Charge and based on which school sites are presently purchased. If this alternative option is elected by landowners/developers and secured by appropriate agreements such as landowner cost sharing agreements, the retention period





shall be reduced to a period of five years from the date of registration of the plan of subdivision containing the reserve site.

- 4.9.8.3 Places of Worship reserve sites may be zoned to permit alternative use(s), which shall only be permitted through the lifting of a holding zone after the expiry of the retention period stated in Section 4.9.8.2. The holding designation shall be lifted by enacting a By-law to remove the Holding designation, subject to satisfying the following criteria:
  - i) The landowner provides evidence to the satisfaction of the City that the site will not be a viable Place of Worship site;
  - ii) The landowner or developer provides justification to the City that demonstrate how the alternative development can be accommodated on the site, including but not limited to the provision for any public roads required to accommodate the alternative use, in conformity with all City standards and guidelines.
  - iii) If in advance of the expiration of the retention/reservation period, the Brampton Faith Coalition advises the City in writing that a site is not required, then the City shall pass a Bylaw to remove the Holding (H) provision in advance of the expiration of the reservation period as outlined in Section 4.9.8.2 (iii).
- 4.9.8.4 The City shall, during secondary and block planning, require developers, faith groups and organizations to collaborate and negotiate at the earliest possible stage to work out an equitable allocation of the Place of Worship reserve sites.
- 4.9.8.5 The City shall require the landowner or developer to post a suitable sign on the Place of Worship reserve site immediately following the registration of the subdivision plan. The sign should indicate the site's designation and zoning for a Place of Worship, any alternative use that may be permitted, and provide contact information of the property owner and the City.
- 4.9.8.6 An Official Plan Amendment application will be required to permit Places of Worship on lands where there is no approved secondary plan in place. The application shall demonstrate that the Place of Worship will not prejudice or negatively impact future development in the secondary plan area and must be accompanied by supporting materials, which include a planning justification report. This report



Brampton's Church of Latter-Day Saints

### Institutional & Public Uses





Mississauga Example Erin Meadows – Joint Facility (High School, Library,



Cyril Clark Brampton Library Branch

### Institutional & Public Uses

City of Brampton Official Plan 2006 September 2020 Consolidation will take into account the proximity of the site to existing development, ability to front on a public road, ability to be serviced with municipal services and the impact on the future planning of the secondary plan.

4.9.8.7 The City shall encourage the application of the City of Brampton Accessibility Technical Standards in the design and improvement of Places of Worship.

#### 4.9.9 Libraries

Libraries provide a collection of resources for information, knowledge and learning. Libraries also continue to serve as venues for community functions and events. Libraries shall be accessible to all residents regardless of social, economic or physical status.

The Brampton Library Board in consultation with City Council determines locations of library facilities based on population forecast. The Brampton Library Board provides services and operates through a central resource library and several district or community libraries to bring its services closer to residents and businesses, encourage pedestrian traffic and reduce the reliance on using the automobile.

#### **Policies**

- 4.9.9.1 The City shall encourage Library uses to be incorporated into multi-functional building complexes such as retail plazas or community recreation centres, or to be located in proximity to other compatible Institutional or Public Uses so as to optimize municipal investments, to share parking, to conserve energy, to provide convenience.
- 4.9.9.2 The design of Libraries shall reinforce their social function and their function as focal points for the community.
- 4.9.9.3 Institutional and Public Uses or other designations that incorporate a library as a permitted use in the Secondary Plan shall be sized at the block plan or subdivision approval stage to determine the land and building area to be occupied by the library so that land or rental cost to the Library Board can be based on the value of the displaced Low Density Residential uses.
- 4.9.9.4 The City shall encourage the use of the City of Brampton Accessibility Technical Standards in the design and improvement of libraries.



## Our Future

#### 4.9.10 Police, Fire and Emergency Services

The safety and security of residents and properties is key to maintaining social cohesion and citizen involvement in civic affairs. Therefore, fire and police protections shall be available to the Brampton residents at all times. Peel Regional Police and Brampton Fire and Emergency Services will work in collaboration to identify needs and determine appropriate locations of fire, police and other emergency services to ensure a prompt response in delivering efficient and effective services to all Brampton residents, including the new development areas of the City.

#### **Policies**

- 4.9.10.1 To ensure fire safety and rapid deployment of fire and emergency services, due regard shall be given to fire safety and emergency services considerations in the planning and development of all land uses, roads and infrastructure.
- 4.9.10.2 The City may restrict development where satisfactory fire and emergency services are not available to serve the area.
- 4.9.10.3 The City shall, in the Secondary and Block Plan processes, have regard for the following site development and location guidelines for Fire or Police Stations:
  - (i) Convenient access to arterial roads;
  - (ii) Relationship to intended service area;
  - (iii) Design and site plan integration with the host neighbourhood, including the use of appropriate landscaping, and
  - (iv) Adequate screening from residential buildings.
- 4.9.10.4 The location of Fire stations shall be determined based on the advice of the Brampton Fire and Emergency Services and other external experts on fire protection services. A system-wide fire station location study shall be conducted as appropriate.
- 4.9.10.5 The City shall, during Secondary or Block Planning, identify appropriate locations for Police Stations based on the needs and requirements of Peel Regional Police.
- 4.9.10.6 The City shall use the City of Brampton Accessibility Technical Standards in the design and improvement of all City fire stations and encourage the use of the same for all police stations.



Fire Station 207



Fire Station 209



Peel Regional Police Headquarters



Institutional & Public Uses
City of Brampton Official Plan 2006
September 2020 Consolidation





#### 4.9.11 **Day Care Centres**

The development of social skills is essential for the younger members and future residents of Brampton. Day Care Centres provide parents with secured places away from home and provide children with safe environment to play. The City, in collaboration with the Region of Peel and appropriate provincial agencies, shall plan for and establish Day Care Centres at appropriate and convenient locations throughout the City that are not within the limits of the Lester B. Pearson International Airport Operating Area boundary.

#### **Policies**

- 4.9.11.1 The City shall encourage the location of Day Care Centres on new elementary school sites with the consent of the School Boards to encourage share use and concentration of related land uses.
- 4.9.11.2 The City shall permit Day Care Centres within a Place of Worship or other place of public assembly, a place of employment, a community centre, an apartment building or a multiple housing project, subject to provincial licensing policies.
- 4.9.11.3 Day Care Centres shall be designed to provide appropriate facilities for parking, pick-up and drop-off areas.
- 4.9.11.4 The City shall encourage the use of the City of Brampton Accessibility Technical Standards in the application design and improvement of Day Care Centres.
- 4.9.11.5 Day Care Centre shall not be permitted within the area identified as the LBPIA Operating Area on Schedule "A".

#### 4.9.12 Other Public Uses

The City shall make provisions for the following public uses within the Institutional and Public Uses designations indicated on Schedule "A" provided that such uses are more specifically designated in the appropriate Secondary Plan:

- recreation centre facilities;
- court house:
- municipal office;
- municipal water reservoir or filtration plant, sewage treatment plant, or other similar municipal structure;
- municipal water reservoir or filtration plant, sewage treatment plant, or other public health centre;
- municipal yards;
- public recreational or cultural facility;
- public utility installation;





Chinguacousy Wellness Centre

### Institutional & Public Uses



- a protection and emergency services facility (i.e: police, fire and ambulance stations); and,
- an educational facility (i.e.: schools, meeting rooms and colleges).

#### **Policies**

- 4.9.12.1 Public Uses under the ownership of, or leased by, the Corporation of the City of Brampton shall be permitted in all land use designations on Schedule "A" to this Plan, subject to the City having due regard to all other relevant land use compatibility policies of this Plan and subject to conformity with Section 4.5 Natural Heritage and Environmental Management of this Plan, including references to Schedule "D".
- 4.9.12.2 All City of Brampton facilities shall be designed and improved in accordance with the City of Brampton Accessibility Technical Standards.



Brampton Provincial Offences Court

#### 4.9.13 Cemeteries

#### **Policies**

- 4.9.13.1 The Cemetery designation identified on Schedule "E" of this Plan include both public and private cemeteries and identifies land intended for the interment of human remains, and shall include crematoria, columbaria and mausoleums and other facilities that are ancillary or related to cemeteries.
- 4.9.13.2 Cemeteries are permitted within the areas designated as Cemeteries on Schedule "E".
- 4.9.13.3 The City shall discourage the acquisition of additional lands within the urban development area for the purpose of enlargement of existing cemeteries. However, subject to conformance with licensing limits and the criteria of policy 4.9.13.4, expansion of existing cemeteries will be permitted.
- 4.9.13.4 When considering applications for new cemeteries or the enlargement of existing cemeteries, the City will have regard for the following matters pursuant to the *Planning Act*, the *Cemeteries Act, the Ontario Heritage Act*, and Section 4.6 Natural Heritage and Environmental Management and Section 4.11 Urban Design of this Plan:
  - (i) The impact of traffic on surrounding properties and the road system;



Main Street Cemetery

### Institutional & Public Uses





Brampton Cemetery

- (ii) The appropriate limitation of ingress and egress points;
- (iii) The adequacy of off-street parking and internal traffic circulation;
- (iv) The use of tree planting and landscaping, particularly encouraging the use of native species, to complement the plot plan, existing contours and the surrounding area;
- (v) The provision of screening where deemed appropriate;
- (vi) The soil and sub-soil conditions including drainage;
- (vii) Natural heritage features, functions and linkages as well as environmental and ecosystem impacts;
- (viii) Massing and the relationship of proposed buildings to each other and to adjacent roads and properties; and,
- (ix) The financial ability of the proponent to be able to provide perpetual care and maintenance so that the City reduces the future possibility of having to assume an abandoned cemetery.
- 4.9.13.5 Acquisition of additional lands for cemeteries within lands designated for urban development will need to be in conformance with licensing limits and the criteria identified above.
- 4.9.13.6 The City shall designate all historic cemeteries subject to the provisions of the *Ontario Heritage Act* and the advice of the Brampton Heritage Board, and in accordance with the Cultural Heritage section of this Plan.
- 4.9.13.7 The City will continue to maintain abandoned cemeteries as required under the *Cemeteries Act*.

## Our Future


#### 4.10 CULTURAL HERITAGE

The City of Brampton has inherited a rich legacy of cultural heritage resources. Much of the City's heritage is linked to its historical roots as the "Flowertown of Canada" which is being revived and re-established under the City's Flower City Strategy. Another important piece of the City's history is its role as the capital or county seat of the former Peel County.

The preservation of Brampton's heritage is important for many reasons. Heritage resources are non-renewable and once lost, can never be regained. A well preserved heritage contributes to a sense of permanence and continuity. The preservation of heritage resources provides a vital link with the past and a foundation for planning the future, enabling these important assets to continue to contribute to the identity, character, vitality, economic prosperity and quality of life of the community as a whole.

Heritage is more than just old buildings and monuments. It also includes heritage trees, natural features and traditions that define the culture of a place. The definition of heritage has indeed been broadened in recent years to include a diversity of resources, including tangible and intangible. Today, heritage resources are defined as structures, sites, environments, artefacts and traditions which are of historical, architectural, archaeological, cultural and contextual values, significance or interest. These include, but are not necessarily restricted to, structures such as buildings, groups of buildings, monuments, bridges, fences and gates; sites associated with a historic event; natural heritage features such as landscapes, woodlots, and valleys, streetscapes, flora and fauna within a defined area, parks, scenic roadways and historic corridors; artefacts and assemblages from an archaeological site or a museum; and traditions reflecting the social, cultural or ethnic heritage of the community. The adoption of the term "cultural heritage landscape" reflects this evolution and promotes the need for a more holistic approach to heritage planning. The City's cultural heritage landscapes, includes natural, established and old growth vegetation elements which contribute to ecosystem values such as the capture and treatment of stormwater, reduced urban heat island, and improved air quality.

Policies aimed at preserving heritage resources are consistent with the City's 'Six Pillars' Strategic Plan that forms the underlying foundation of this Plan, in particular Pillar Three: "Protecting Our Environment, Enhancing Our Community" and Pillar Five: "Community Lifestyle and Participation."







OP2006-74





Brampton's Historical Root as the Flowertown of Canada

Cultural Heritage
City of Brampton Official Plan 2006
September 2020 Consolidation



#### **Objectives**

It is the objective of the cultural heritage resource policies to:

- a) Conserve the cultural heritage resources of the City for the enjoyment of existing and future generations;
- b) Preserve, restore and rehabilitate structures, buildings or sites deemed to have significant historic, archaeological, architectural or cultural significance and, preserve cultural heritage landscapes; including significant public views; and,
- c) Promote public awareness of Brampton's heritage and involve the public in heritage resource decisions affecting the municipality.

#### 4.10.1 Built Heritage

Built heritage is the most common and most recognizable type of heritage resources. The City of Brampton currently has almost forty designated heritage properties with more designations pending. The City also maintains a heritage inventory, also known as the Cultural Heritage Resources Register, with listing of over 400 heritage resources.

Built heritage resources refer to one or more significant buildings, structures, monuments, installations, or remains associated with architectural, cultural, social, political, economic, or military history, and identified as being important to a community. Ancillary and accessory structures and the immediate environs including roads, vegetation, and landscape that are an integral part of the main constituent building or of significant contextual value or interest should be provided with the same attention and protection.

Retention, integration and adaptive reuse of heritage resources are the overriding objectives in heritage planning while insensitive alteration, removal and demolition will be avoided.

#### **Policies**

- 4.10.1.1 The City shall compile a Cultural Heritage Resources Register to include designated heritage resources as well as those listed as being of significant cultural heritage value or interest including built heritage resources, cultural heritage landscapes, heritage conservation districts, areas with cultural heritage character and heritage cemeteries.
- 4.10.1.2 The Register shall contain documentation for these resources including legal description, owner information, and description of the heritage attributes for each designated and listed heritage resources to ensure



Gore & Ebenezer Road





effective protection and to maintain its currency, the Register shall be updated regularly and be accessible to the public.

- 4.10.1.3 All significant heritage resources shall be designated as being of cultural heritage value or interest in accordance with the *Ontario Heritage Act* to help ensure effective protection and their continuing maintenance, conservation and restoration.
- 4.10.1.4 Criteria for assessing the heritage significance of cultural heritage resources shall be developed. Heritage significance refers to the aesthetic, historic, scientific, cultural, social or spiritual importance or significance of a resource for past, present or future generations. The significance of a cultural heritage resource is embodied in its heritage attributes and other character defining elements including: materials, forms, location, spatial configurations, uses and cultural associations or meanings. Assessment criteria may include one or more of the following core values:
  - Aesthetic, Design or Physical Value;
  - Historical or Associative Value; and/or,
  - Contextual Value.
- 4.10.1.5 Priority will be given to designating all heritage cemeteries and all Class A heritage resources in the Cultural Heritage Resources Register under the *Ontario Heritage Act*.
- 4.10.1.6 The City will give immediate consideration to the designation of any heritage resource under the *Ontario Heritage Act* if that resource is threatened with demolition, significant alterations or other potentially adverse impacts.
- 4.10.1.7 Designated and significant cultural heritage resources in the City are shown in the Cultural Heritage Map. The Map will be updated regularly without the need for an Official Plan amendment.
- 4.10.1.8 Heritage resources will be protected and conserved in accordance with the Standards and Guidelines for the Conservation of Historic Places in Canada, the Appleton Charter for the Protection and Enhancement of the Built Environment and other recognized heritage protocols and standards. Protection, maintenance and stabilization of existing cultural heritage attributes and features over removal or replacement will be adopted as the core principles for all conservation projects.
- 4.10.1.9 Alteration, removal or demolition of heritage attributes on designated heritage properties will be avoided. Any proposal involving such works will require a heritage permit application to be submitted for the approval of the City.



Downtown Brampton Historic Housing

Cultural Heritage

4.10.1.10





Historic Alderlea



Lundy Burial - Dixie Road

### Cultural Heritage City of Brampton Official Plan 2006 September 2020 Consolidation

A Heritage Impact Assessment, prepared by qualified heritage conservation professional, shall be required for any proposed alteration, construction, or development involving or adjacent to a designated heritage resource to demonstrate that the heritage property and its heritage attributes are not adversely affected. Mitigation measures and/or alternative development approaches shall be required as part of the approval conditions to ameliorate any potential adverse impacts that may be caused to the designated heritage resources and their heritage attributes. Due consideration will be given to the following factors in reviewing such applications:

- (i) The cultural heritage values of the property and the specific heritage attributes that contribute to this value as described in the register;
- (ii) The current condition and use of the building or structure and its potential for future adaptive re-use;
- (iii) The property owner's economic circumstances and ways in which financial impacts of the decision could be mitigated;
- (iv) Demonstrations of the community's interest and investment (e.g. past grants);
- (v) Assessment of the impact of loss of the building or structure on the property's cultural heritage value, as well as on the character of the area and environment; and,
- (vi) Planning and other land use considerations.
- 4.10.1.11 A Heritage Impact Assessment may also be required for any proposed alteration work or development activities involving or adjacent to heritage resources to ensure that there will be no adverse impacts caused to the resources and their heritage attributes. Mitigation measures shall be imposed as a condition of approval of such applications.
- 4.10.1.12 All options for on-site retention of properties of cultural heritage significance shall be exhausted before resorting to relocation. The following alternatives shall be given due consideration in order of priority:
  - (i) On-site retention in the original use and integration with the surrounding or new development;
  - (ii) On site retention in an adaptive re-use;
  - (iii) Relocation to another site within the same development; and,
  - (iv) Relocation to a sympathetic site within the City.



OP2006-43

4.10.1.13 In the event that relocation, dismantling, salvage or demolition is inevitable, thorough documentation and other mitigation measures shall be undertaken for the heritage resource. The documentation shall be made available to the City for archival purposes.

- 4.10.1.14 The City will investigate the feasibility of establishing one or more heritage subdivisions in the municipality for accommodating relocated heritage homes. Heritage subdivisions will only be implemented after other options are exhausted as set out in Section 4.10.1.12.
- 4.10.1.15 Minimum standards for the maintenance of the heritage attributes of designated heritage properties shall be established and enforced.
- 4.10.1.16 Every endeavour shall be made to facilitate the maintenance and conservation of designated heritage properties including making available grants, loans and other incentives as provided for under the Ontario Heritage Act, the Heritage Property Tax Relief Program under the Municipal Act and municipal sources.
- 4.10.1.17 The City shall modify its property standards and by-laws as appropriate to meet the needs of preserving heritage structures.
- 4.10.1.18 The City's "Guidelines for Securing Vacant and Derelict Heritage Buildings" shall be complied with to ensure proper protection of these buildings, and the stability and integrity of their heritage attributes and character defining elements.
- 4.10.1.19 Adoption of the Guidelines may be stipulated as a condition for approval of planning applications and draft plans if warranted.
- 4.10.1.20 City Council may delegate to staff the power to approve certain classes of alterations of designated properties to facilitate timely processing of such applications.

#### 4.10.2 Cultural Heritage Landscape

A Cultural Heritage Landscape refers to a defined geographical area which has been modified and characterized by human activity. It usually involves a grouping of features that are both man-made and natural. Collectively, they create unique cultural heritage that is valued not only for their historical, architectural or contextual significance but also, their contribution to the understanding of the forces that have shaped and may continue to shape the community including social, economic, political and environmental. Examples of cultural heritage landscape include heritage conservation districts designated under the *Ontario Heritage Act*, villages, parks, gardens, cemeteries, main streets, neighbourhoods, valley and watercourses, lakes, woodlands, wetlands, hedgerows, scenic vistas etc.



Cultural Heritage Landscape Countryside Drive

### Cultural Heritage





Cultural Heritage Landscape Credit River



Village of Churchville

OP2006-007

Cultural Heritage
City of Brampton Official Plan 2006
September 2020 Consolidation

#### **Policies**

- 4.10.2.1 The City shall identify and maintain an inventory of cultural heritage landscapes as part of the City's Cultural Heritage Register to ensure that they are accorded with the same attention and protection as the other types of cultural heritage resources.
- 4.10.2.2 Significant cultural heritage landscapes shall be designated under either Part IV or Part V of the *Ontario Heritage Act*, or established as Areas of Cultural Heritage Character as appropriate.
- 4.10.2.3 Owing to the spatial characteristics of some cultural heritage landscapes that they may span across several geographical and political jurisdictions, the City shall cooperate with neighbouring municipalities, other levels of government, conservation authorities and the private sector in managing and conserving these resources.

### 4.10.3 Heritage Conservation District

Heritage Conservation District is the most common type of cultural heritage landscape. The Village of Churchville is currently Brampton's only designated Heritage Conservation District.

Designation under Part V of the Ontario Heritage Act enables the protection of the heritage of a district while at the same time allowing for compatible new development. The City will continue to use designation to protect other areas of heritage interest such as portions of Downtown Brampton and Huttonville if determined appropriate by future studies.

It is necessary to conserve the District in its entirety including all the elements and features including built and natural heritage which give the District its distinctive character and contribute to its merits as a designated district as described in the Plan. Examples of these attributes would include not only buildings but also streetscape. In particular, an attempt should be made to retain the existing pavement widths which would maintain rural cross sections and vegetative features, that are a major contributor to the character of the District, and to maintain and enhance the overall streetscape.

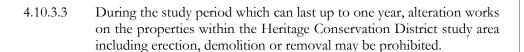
#### **Policies**

4.10.3.1 An advisory committee shall be established for each Heritage Conservation District to advise the City on matters pertaining to it. In particular, the advisory committee shall provide recommendations to the City Council regarding heritage permit applications within the Heritage Conservation District. As well, all proposed public works and planning applications (including minor variances and consents) affecting lands within the Heritage Conservation District or adjacent to



it shall be circulated to the advisory committee for review and comment.

- 4.10.3.2 Prior to designating an area as a Heritage Conservation District, the City shall undertake a study to:
  - (i) Assess the feasibility of establishing a Heritage Conservation District;
  - (ii) Examine the character, appearance and cultural heritage significance of the Study area including natural heritage features, vistas, contextual elements, buildings, structures and other property features to determine if the area should be preserved as a heritage conservation district;
  - (iii) Recommend the geographic boundaries of the area to be designated and the objectives of the designation;
  - (iv) Recommend the content of the Heritage Conservation District Plan;
  - (v) Recommend changes required to be made to the City's Official Plan, and any by-laws including zoning by-laws; and,
  - (vi) Share information with residents, landowners and the public at large, as to the intent and scope of the study.



- 4.10.3.4 Properties already designated under Part IV of the *Ontario Heritage Act* may be included as part of the Heritage Conservation District to ensure comprehensiveness of the District.
- 4.10.3.5 Properties in a Heritage Conservation District may also be designated under Part IV of the *Ontario Heritage Act* to ensure consistent and effective protection.
- 4.10.3.6 A Heritage Conservation District Plan shall be prepared for each designated district and include:
  - (i) A statement of the objectives of the Heritage Conservation District;
  - (ii) A statement explaining the cultural heritage value or interest of the Heritage Conservation District;
  - (iii) Description of the heritage attributes of the Heritage Conservation District and of the properties in the district;



Village of Churchville



- (iv) Policy statements, guidelines and procedures for achieving the stated objectives and for managing change in the Heritage Conservation District; and,
- (v) A description of the types of minor alterations that may be allowed without the need for obtaining a permit from the City.
- 4.10.3.7 Minimum standards for the maintenance of the heritage attributes of property situated in a Heritage Conservation District shall be established and enforced.
- 4.10.3.8 Any private and public works proposed within or adjacent to a designated District shall respect and complement the identified heritage character of the District as described in the Plan.
- 4.10.3.9 When a Heritage Conservation District is in effect, public works within the District shall not be contrary to the objectives set out in the District Plan. Further, no by-law shall be passed that is contrary to the objectives as set out in the District Plan. In these respects, the District Plan shall prevail.
- 4.10.3.10 A Permit is required for all alteration works for properties located in the designated Heritage Conservation District. The exceptions are interior works and minor changes that are specified in the Plan.
- 4.10.3.11 The permit application shall include a Heritage Impact Assessment and provide such information as specified by the City.
- 4.10.3.12 In reviewing permit applications, the City shall be guided by the applicable Heritage Conservation District Plan and the following guiding principles:
  - (i) Heritage buildings, cultural landscapes and archaeological sites including their environs should be protected from any adverse effects of the proposed alterations, works or development;
  - (ii) Original building fabric and architectural features should be retained and repaired;
  - (iii) New additions and features should generally be no higher than the existing building and wherever possible be placed to the rear of the building or set-back substantially from the principal façade; and,
  - (iv) New construction and/or infilling should fit harmoniously with the immediate physical context and streetscape and be consistent with the existing heritage architecture by among other things: being generally of the same height, width, mass, bulk and disposition; of similar setback; of like materials and colours; and using similarly proportioned windows, doors and roof shape.





- 4.10.3.13 Council may delegate to City staff the power to grant permit for certain classes of alterations to be made to properties in a designated Heritage Conservation District.
- 4.10.3.14 Development proposed adjacent to a designated Heritage Conservation District shall be scrutinized to ensure that they are compatible in character, scale and use. A Heritage Impact Assessment may be required for such proposals.

#### 4.10.4 Areas with Cultural Heritage Character

There are areas and landscapes of special cultural heritage value that although may not be appropriate for designation under the *Ontario Heritage Act* merits special conservation efforts. Candidates include part of Downtown Brampton, Huttonville and natural heritage areas that are also of cultural heritage significance and certain Class B and C resources in the Heritage Resources Register.

#### **Policies**

- 4.10.4.1 Areas with Cultural Heritage Character shall be established through secondary plan, block plan or zoning by-law.
- 4.10.4.2 Land use and development design guidelines shall be prepared for each zoned area to ensure that the heritage conservation objectives are met.
- 4.10.4.3 Cultural Heritage Character Area Impact Assessment shall be required for any development, redevelopment and alteration works proposed within the area.

#### 4.10.5 Heritage Cemeteries

Cemeteries are by their nature especially sensitive and important heritage resources. Many of them possess historical, spiritual, architectural and aesthetic values. They are an important part of the City's history, accommodating the bodily remains of Brampton's earliest settlers and some very prominent citizens. They are also reminders of once thriving hamlets and villages such as Tullamore and Whaley's Corner. Rare and important trees and plant species are often found in cemeteries which provide open space for nearby residents.

#### **Policies**

4.10.5.1 All cemeteries of cultural heritage significance shall be designated under Part IV or V of the *Ontario Heritage Act*, including vegetation and landscape of historic, aesthetic and contextual values to ensure effective protection and preservation.



Huttonville Cemetery

Cultural Heritage
City of Brampton Official Plan 2006
September 2020 Consolidation





Brampton Cemetery

4.10.5.2	The City shall restore and maintain all City-owned heritage cemeteries
	and encourage owners of private heritage cemeteries to improve their
	properties.

4.10.5.3	Standards and design guidelines for heritage cemetery preservation
	shall be developed including the design of appropriate fencing, signage
	and commemorative plaguing.

- 4.10.5.4 The heritage integrity of cemeteries shall be given careful consideration at all times. Impacts and encroachments shall be assessed and mitigated and the relocation of human remains shall be avoided.
- 4.10.5.5 Archaeological and Heritage Impact Assessments, prepared by qualified heritage conservation professionals, shall be required for land use planning activities and development proposals on lands adjacent to cemeteries. Appropriate mitigation measures may include permanent "no disturbance" buffer zones, appropriate fencing and/or alternative development approaches, as well as temporary protection measures during construction and other activities, as part of the approval conditions to ameliorate any potential adverse impacts that may be caused.

#### 4.10.6 Archaeological Resources

Archaeology is the study of the physical remains of prehistoric and early historic activities or events. Archaeological sites apply to any property that contains an artifact or any other physical evidence of past human use that is of cultural heritage value or interest. These physical remains, or archaeological resources, are usually hidden from view and may occur on or below the surface of the land and under water. Archaeological resources may include items such as tools, weapons, building materials, art objects and human or animal remains.

#### **Policies**

4.10.6.1	The City shall cooperate with the Provincial Government to designate
	Archaeological Sites in accordance with the Ontario Heritage Act.

- 4.10.6.2 The City shall adhere to the provisions of the *Cemeteries Act* as it pertains to archaeological resources.
- 4.10.6.3 The City shall, in consultation with the Provincial Government, keep confidential the existence and location of archaeological sites to protect against vandalism, disturbance and the inappropriate removal of resources.
- 4.10.6.4 All archaeological resources found within the City of Brampton shall be reported to the Province.



September 2020 Consolidation





- 4.10.6.5 An Archaeological Master Plan shall be prepared to identify and map known archaeological sites, and areas of archaeological potential and establish policies and measures to protect them. Every endeavour shall be made to leave archaeological sites undisturbed.
- 4.10.6.6 If development or alteration work is proposed on an archaeological site or a site identified as having archaeological potential, an archaeological assessment, prepared by a qualified and licensed archaeologist, shall be required as part of the approval condition of a secondary or block plan. The assessment shall be provided by the development proponent and carried out by a licensed archaeologist.
- 4.10.6.7 All archaeological assessment reports shall be approved by the Province and copy of the assessment report shall also be provided to the City for comment to ensure that the scope is adequate and consistent with the conservation objectives of the municipality. Access to these archaeological assessment reports submitted to the City shall be restricted in order to protect site locations in accordance with the Ontario Heritage Act.
- 4.10.6.8 Archaeological resources identified in the archaeological assessment shall be documented, protected, salvaged, conserved, and integrated into new development as appropriate.
- 4.10.6.9 If warranted, the City shall make regulation for the removal of archaeological resources from an archaeological site in accordance with the *Ontario Heritage Act*, and the requirements of the Province and the municipality.
- 4.10.6.10 Proper archaeological methods and techniques shall be used in the survey and excavation of archaeological sites and in the treatment, disposition, maintenance and storage of archaeological resources.
- 4.10.6.11 The Region of Peel Heritage Complex is the Region's designated repository. The City may, in consultation with the Region of Peel Heritage Complex, accept donations of significant archaeological artefacts found on private land. When collections obtained prior to licensing are donated, the Ministry of Culture is to be notified of such collections to enable updating of their database on all registered archaeological sites within the Province.
- 4.10.6.12 Contingency plan shall be prepared for emergency situation to protect archaeological resources on accidental discoveries or under imminent threats.



Brampton Peel Heritage Complex







Heritage Theatre

### Cultural Heritage City of Brampton Official Plan 2006 September 2020 Consolidation

#### 4.10.7 Flower City Strategy

The Flower City Strategy builds on the past history of the City as the Flowertown and its re-emergence as the Flower City. It represents an excellent example of how heritage can be commemorated and integrated into modern City building.

#### **Policies**

- 4.10.7.1 The Flower City Strategy shall be integrated into the City's decision making and planning processes and engage the public and stakeholders in a collective effort to implement the Flower City visions.
- 4.10.7.2 The City shall, as a condition of development approval for all land uses, incorporate specific design elements to implement the Flower City Strategy.

#### 4.10.8 City-owned Heritage Resources

The City of Brampton owns a significant number of heritage resources including Alder Lea, Bovaird House, the Heritage Theatre and the Carnegie Library Building.

#### **Policies**

- 4.10.8.1 The City shall designate all city-owned heritage resources of merits under the *Ontario Heritage Act* and shall prepare strategies for their care, management, and stewardship.
- 4.10.8.2 The City shall protect and maintain all city-owned heritage resources to a good standard to set a model for high standard heritage conservation.
- 4.10.8.3 City-owned heritage resources shall be integrated into the community and put to adaptive reuse, where feasible.
- 4.10.8.4 In the event that the ownership status is changed, the City shall enter into an easement agreement with the new owner or lessee to ensure the continuous care of, and public access to these resources are maintained.
- 4.10.8.5 When the potential re-use or a change in function of a City-owned heritage resource is being contemplated, the potential adverse impacts to the heritage attributes and significance shall be carefully considered and mitigated.
- 4.10.8.6 The City of Brampton Accessibility Technical Standards will be applied to public heritage facilities and will be assessed on a case-by-case basis to determine the most effective and least disruptive means



of retrofit, where required, to improve accessibility for persons with disabilities.

#### 4.10.9 Implementation

Conservation of cultural heritage resources shall form an integral part of the City's planning, decision-making and implementation processes.

#### **Policies**

- 4.10.9.1 Heritage planning is the responsibility of the Provincial Government and the municipality. A citizen advisory committee, known as the Brampton Heritage Board has been established to provide advice to the City Council on all matters pertaining to heritage.
- 4.10.9.2 The City shall use the power and tools provided by the enabling legislation, policies and programs, particularly the *Ontario Heritage Act*, the *Planning Act, the Environmental Assessment Act* and the *Municipal Act* in implementing and enforcing the policies of this section. These shall include but not be limited to the following:
  - (i) The power to stop demolition and alteration of designated heritage properties and resources provided under the *Ontario Heritage Act* and as set out in Section 4.10.1 of this policy;
  - (ii) Requiring the preparation of a Heritage Impact Assessment for development proposals and other land use planning proposals that may potentially affect a designated or significant heritage resource or Heritage Conservation District;
  - (iii) Using zoning by-law provisions to protect heritage resources by regulating such matters as use, bulk, form, location and setbacks;
  - (iv) Using the site plan control by-law to ensure that new development is compatible with heritage resources;
  - (v) Using parkland dedication requirements to conserve significant heritage resources;
  - (vi) Using density bonuses or the transfer of surplus density rights in exchange for conservation and heritage designation to assist heritage preservation;
  - (vii) Identifying, documenting and designating cultural heritage resources as appropriate in the secondary and block plans and including measures to protect and enhance any significant heritage resources identified as part of the approval conditions; and,



Cultural Heritage



OP2006-057



Ken Whillans Square

- (viii) Using fiscal tools and incentives to facilitate heritage conservation including but not limited to the Community Improvement Plan and Façade Improvement Program pursuant to the *Planning Act*, grants and loans pursuant to the *Ontario Heritage Act*, and heritage property tax reduction/rebate program pursuant to the *Municipal Act*.
- (ix) Requiring a Heritage Building Protection Plan to be submitted with a planning application if there are built heritage resources on the lands affected by the application that have been identified by the City of Brampton as having priority for preservation. The Heritage Building Protection Plan shall outline measures that the applicant is expected to implement to secure, protect and conserve the heritage resource. In addition to other measures, the City may require that a part of the financial securities for the planning application taken at the time of approval be reserved for the protection of heritage resources.
- 4.10.9.3 The City's bylaws, regulations and standards shall be reviewed and updated to ensure consistency with this policy.
- 4.10.9.4 The City shall acquire heritage easements, and enter into development agreements, as appropriate, for the preservation of heritage resources and landscapes.
- 4.10.9.5 Landowner cost share agreement should be used wherever possible to spread the cost of heritage preservation over a block plan or a secondary plan area on the basis that such preservation constitutes a community benefit that contributes significantly to the sense of place and recreational and cultural amenities that will be enjoyed by area residents.
- 4.10.9.6 Financial securities from the owner may be required as part of the conditions of site plan or other development approvals to ensure the retention and protection of heritage properties during and after the development process.
- 4.10.9.7 The City may participate, as feasible, in the development of significant heritage resources through acquisition, assembly, resale, joint ventures or other forms of involvement that shall result in the sensitive conservation, restoration or rehabilitation of those resources.
- 4.10.9.8 The City shall consider, in accordance with the *Expropriations Act*, expropriating a heritage resource for the purpose of preserving it where other protection options are not adequate or available.
- 4.10.9.9 The City shall coordinate and implement its various heritage conservation objectives and initiatives in accordance with its Heritage Program.

### Cultural Heritage



- 4.10.9.10 The City shall cooperate with neighbouring municipalities, other levels of government, conservation authorities, local boards, non-profit organizations, corporations and individuals in the conservation of heritage resources in the municipality.
- 4.10.9.11 The relevant public agencies shall be advised of the existing and potential heritage and archaeological resources, Heritage Conservation District Studies and Plans at the early planning stage to ensure that the objectives of heritage conservation are given due consideration in the public work project concerned.
- 4.10.9.12 Municipal, Regional and Provincial authorities shall carry out public capital and maintenance works and development activities involving or adjacent to designated and other heritage resources and Heritage Conservation Districts in accordance with this policy.
- 4.10.9.13 Lost historical sites and resources shall be commemorated with the appropriate form of interpretation.
- 4.10.9.14 The City will undertake to develop a signage and plaquing system for cultural heritage resources in the City.
- 4.10.9.15 Impact on the significant heritage elements of designated and other heritage resources shall be avoided through the requirements of the City's sign permit application system and the heritage permit under the Ontario Heritage Act.
- 4.10.9.16 Sufficient funding and resources shall be committed to implement a communication and education program to foster awareness, appreciation and enjoyment of cultural heritage conservation.
- 4.10.9.17 The City may develop implementation strategies to participate in certain cultural heritage initiatives offered by other levels of government, including the Federal government's Historic Places Initiative.
- 4.10.9.18 Alterations made to a heritage facility shall comply with the City of Brampton Accessibility Technical Standards except where modifications to the defining heritage features, which are deemed to alter the essential nature or substantially affect the viability of the enterprise, are allowed under the Ontario Human Rights Code.



Special Plague for Heritage Resources

Cultural Heritage





#### 4.11 URBAN DESIGN

The principles of urban design influence the physical design and layout of a city. It is an important planning tool used to assist with achieving a recognizable image for the city, enhance its quality-of-life and environmental health and promote greater economic vitality through the more efficient use of resources. Urban design encapsulates the way places work and matter and addresses the complex relationships among all of the elements of built and unbuilt spaces with a focus on:

- A sustainable urban context/structure,
- The connections between people and places,
- The relationship between buildings and streets, squares, parks and natural features and other spaces which compose the public domain,
- Patterns of movement,
- Nature and natural support systems,
- Human and environmental health, and,
- The processes for ensuring successful place-making.

The overall vision for Brampton is set out in the City's Six Pillars Strategic Plan that it aspires to be:

A vibrant, safe, and attractive city of opportunity where efficient services make it possible for families, individuals and the business community to grow, prosper and enjoy a high quality of life.

Pillar Three states that Brampton will strive to achieve a high standard of civic design for the entire city through a number of means including the implementation of civic and development design guidelines. The City is committed to take a leadership role to continue to promote high quality urban design in the context of the increased urbanisation that is expected to take place over the next twenty to thirty years.

As stated in the City's Development Design Guidelines, a city involves "place, people and vision". The continued evolution and design of Brampton's urban form must address sustainability, demographics, natural environment, human need, land use and transportation. Each of these elements contribute to the structure of the City and are defined by the complement of land uses, as well as the manner in which people use the spaces within each element. The physical design of these areas contributes to the image of the City through the public realm and built form. Urban design objectives and principles shall form an integral part of the City's land use planning and decision-making processes to achieve the goal of a high quality and sustainable physical environment.









OP2006-43







Transit Supportive Development



Farmers Market – Downtown Brampton

# **Urban Design**City of Brampton Official Plan 2006 September 2020 Consolidation

#### **Objectives**

Through the Urban Design policies, the City of Brampton intends to:

- a) Achieve and sustain a physical environment that is attractive, safe, functionally efficient, sensitive of its evolving character, and environmentally responsible;
- b) Reinforce Brampton's image as a modern, dynamic, beautiful and liveable city that is built on its rich cultural heritage, including its historical roots as the Flower City, and a sustainable, compact and transit-oriented urban form;
- c) Promote and reinforce the Central Area as a transit-oriented and pedestrianfriendly destination;
- d) Provide strong policy direction for physical development design with reasonable flexibilities allowed to encourage innovative and diverse urban design;
- e) Promote sustainable management practices and green building design standards (such as the principles of Leadership in Energy and Environmental Design (LEED)) which supports a framework for environmentally sustainable development; and,
- f) Ensure that new development and redevelopment conforms to Brampton's Development Design Guidelines.

#### 4.11.1 Physical Design and the City Concept

In order to have a successful integration of Brampton's various nodes, corridors, neighbourhoods and districts, the City shall require the form of development to adhere to appropriate urban design principles, and meet higher expectations. The public realm and built form are complementary, and work in conjunction to create these elements.

#### Policies

- 4.11.1.1 The physical design of a site shall relate to its role in and enhance the overall City structure.
- 4.11.1.2 The physical design of a site shall contribute to the promotion of the vision and image of Brampton as a major urban centre and a sustainable and attractive city including the Flower City Strategy.





#### 4.11.2 The Public Realm

Successful places can be identified by their character, the quality of the public realm, ease of movement, legibility, adaptability, and diversity. The public realm comprises a number of important components including public and open spaces, streets and parks. These are key shared assets that bond people and places together. They make up a significant part of the image and identity of a city and instil a sense of civic pride for the community.

The City shall create a high quality public realm that will set a model for high standard development design. To promote superior, innovative design in the public domain, the City shall

- Commit sufficient public resources and funding for public buildings and facilities;
- Use design competitions and awards to promote excellence in and public appreciation for urban design; and,
- Encourage public participation in the design process and ownership of the public realm.

The design of the public domain shall be in accordance with the policies of this section and the *Development Design Guidelines* and should address the following structuring elements:

- Streetscapes
- Public Squares & Landmarks
- Edges and Gateways
- Views and Vistas
- Public Spaces and Civic Projects
- Semi Public Open Space

### 4.11.2.1 Streetscapes

The development of a comprehensive streetscape system is integral to the identity of a community and the creation of an attractive and efficient public domain.

#### **Policies**

- 4.11.2.1.1 Streetscape design is comprised of the public realm and built form. Key considerations include:
  - Street elements within the public street right-of-way;
  - Site planning and Built Form on adjacent private lots;
  - The interface between private and public zones;



Mayor's Town Hall Meting Public Participation



Gage Park



Downtown Brampton Main Street





George Street – Downtown Brampton

OMB Order February 5, 2015 PL120151Section 4.11.2.1.2



Roofscapes Vales of Castlemore

- Creating an animated, well-used street by prohibiting, where feasible, reverse-fronting lots;
- How buildings address the street edge; and,
- The location of utility and transit services.
- (4.11.2.1.2 Components of streetscape shall consist of street trees, lighting, street furniture, signage, built form, landscape features, road infrastructure and sustainable management practises. The design of these streetscape elements shall be co-ordinated to achieve the following objectives:
  - Communicate the image and character of the community;
  - Reinforce the street network and enhance special community roads (primary streets);
  - Promote an urban relationship between built form and public spaces;
  - Enhance the daily experience of the residents and visitors;
  - Achieve a pedestrian-scaled environment for the public domain that is safe and comfortable;
  - De-emphasize the importance of the car/garage on the streetscapes;
  - Promote Sustainable Management Practices to address water quality, including minimizing impervious cover; using "at source controls" and infrastructure that is environmentally friendly; and,
  - Establish a level of landscaping and paving appropriate to their role in the street network hierarchy and in line with the "Crime Prevention through Environmental Design" principles to reduce the incidence and fear of crime.
- 4.11.2.1.3 Roofscapes shall be designed to provide visual interest for the public streetscape.
- 4.11.2.1.4 The design and provision of signage shall balance the requirements for the form and identity associated with the particular use with the need to complement and enliven the contiguous streetscape.
- 4.11.2.1.5 Electrical utilities are required to be placed underground in residential communities. The same standard shall apply to other parts of the City, particularly along arterial roads and in employment areas. Above ground utilities shall be visually screened by the use of "unique" utility box designs, street furniture, light standards and other streetscape elements.
- 4.11.2.1.6 The design of the major arterial road streetscape will be in accordance with the City's Street Corridor Master Plan to create a strong, distinct and recognizable image with emphasis on creating strong links with the Flower City Strategy. The City will establish a program for implementing civic design and streetscape treatments for arterial



corridors and gateways. Priority will be set in accordance with the hierarchy illustrated in Schedule "2" and the capital road programs of the City and the Region to achieve the most cost effective and visible impacts within the resources available.

#### Street Network

The structure of the street network has a major influence on streetscapes. As well, public streets are public spaces and shall be designed to that end. It is the City's intent to implement an appropriate street network that fulfills the transportation needs of the community, based upon a hierarchy of grid-like streets.

#### **Policies**

- 4.11.2.1.7 The street network shall be established in accordance with the Transportation policies of this Plan, and subscribe to the following urban design-oriented principles:
  - (i) Provide street patterns in a grid-like pattern with walkable block lengths, multiple connections between streets to provide alternative routes for pedestrian, vehicular and bicycle movement;
  - (ii) Street patterns shall be clear and understandable to promote ease of orientation and convenient access;
  - (iii) The street network design shall preserve and respond to existing natural and topographical features such as wetlands, woodlots and valleylands;
  - (iv) The street network shall promote pedestrian movement, safety and pedestrian-scaled spaces by using finer and more connected grid design, hence more walkable block lengths;
  - (v) The street network shall be designed to accommodate public transit, specifically at community focal points (i.e. libraries, schools and community centres);
  - (vi) Street rights-of-way shall promote the safety of passage for all users through flexible rights-of-way widths, the use of public and private lanes, and the integration of traffic circles and round-abouts; and,
  - (vii) Where a street abuts a natural open space on one side the streetscape treatment on the developed side of the street will be consistent with the adjacent built form, whilst the open space side shall be enhanced for pedestrian comfort and movement, and views into the area.



Street Design to Cater to Various Modes of Transportation



GTA Example of Round-About



Main Street – South of Steeles Road







Brampton's Major landmarks



McLoughlin Park – Queen Street



Public Art

### Urban Design City of Brampton Official Plan 2006 September 2020 Consolidation

4.11.2.1.8 A variety of road and cross section designs should be explored including sidewalk widths, curb radii, intersection size, and design that can accommodate on-street parking to support and promote pedestrian movement and transit use in conjunction with the adjacent land use and built form.

#### 4.11.2.2 Public Squares and Landmarks

Landmarks are prominent, memorable landscapes and buildings that are recognizable for their symbolic significance, cultural heritage values, special visual appeal or a combination of these factors. In addition to the well known civic examples such as the City Hall, Gage Park and the Rose Theatre, there are numerous other significant landmarks that include places of worship, schools, high-rise apartment buildings and parks across the City.

#### **Policies**

- 4.11.2.2.1 It is the City's intent to:
  - (i) Preserve and enhance existing landmarks,
  - (ii) Require important public and institutional buildings/ development at gateway locations to be designed to attain landmark status to further reinforce its strategic location and importance in the City's image and identity; and,
  - (iii) Locate community institutions (such as schools and places of worship) to form local landmarks in appropriate locations.

#### **Public Art**

- 4.11.2.2.2 The placement of appropriate public art shall be encouraged at appropriate public and private development sites to enhance the overall quality of community life by creating local landmarks, humanizing the physical environment, fostering growth of a culturally informed public, and heightening the city image and identity.
- 4.11.2.2.3 To further promote public art in Brampton, an Arts and Culture Master Plan shall be developed, including a public art policy to provide directions on site identification, selection, funding and incentives.



#### 4.11.2.3 Edges and Gateways

Edges and gateways help to define a community's identity by providing the means for the community to understand its boundaries. There are three types of edges and gateways in the City: community edges, gateway intersections and entrance features.

#### Edges

Edges reveal and in some cases conceal the community's image and the character of individual neighbourhoods, as viewed from the adjacent arterial street. They play an important role in establishing appropriate interfaces with adjacent land uses that may or may not warrant exposure, depending on the circumstances.

#### **Policies**

- 4.11.2.3.1 Arterial roads are the primary edges of a community and a variety of street patterns will be encouraged along this edge including the use of window streets. Special attention shall be given to prohibiting reverse frontage, where feasible, in favour of window streets and other lotting types.
- 4.11.2.3.2 Arterial roads should form the primary edges of the communities and corridors. Their function should be multi-faceted and should not focus solely on the movement of vehicles. Through their design, arterial roads should link communities on either side of the road and not become barriers/separators between communities.
- 4.11.2.3.3 Edges should have an outward focus to the street and the public realm and not inward into the adjacent community. Accordingly, edges and corridors should be the focus for medium and high density uses which should be oriented to the road to help define and reinforce the edges. The design of the arterial road should support these land uses and provide a comfortable environment for the pedestrians. The scale and location of the intersections of these roads should be designed to ensure pedestrian safety and convenience.

#### Gateways

Gateways are prominent sites located at the entry points into the City and nodes and districts. They are visually prominent locations, or are part of landmark precinct and may have historic importance. A hierarchy of gateways has been defined under the City's Gateway Beautification Program.



Landscaped Edges -Grovewood Drive



Entrance Feature, Vales of Castlemore



Gateway to Downtown Brampton



#### **Policies**

- 4.11.2.3.4 Gateway intersections shall be designed as an integral component of primary streets. At these locations, the sense of entrance, arrival and movement shall be reinforced and achieved through the surrounding built form and site planning.
- 4.11.2.3.5 Community image and identity shall be conveyed through the detailed design of the built form and entrance features. These shall include orienting the primary building to face the intersection/corner, and the use of special architectural elements and landscape features.
- 4.11.2.3.6 Gateway design shall be co-ordinated with the City's Gateway Beautification Program to promote the Flower City image.
- 4.11.2.3.7 Entrance features may be provided at the initiative and expense of development proponents and with the City's approval, to mark the entrance of the local street to the neighbourhood and reinforce their identity.

#### 4.11.2.4 Views and Vistas

Views and vistas are significant visual compositions of important public and historic buildings, natural heritage and recreational open spaces, landmarks, and skylines which enhance and liven the overall physical character of an area. "Views" are generally panoramic in nature while "vistas" usually refers to a strong individual feature often framed by its surrounding.

#### **Policies**

- 4.11.2.4.1 View and vistas shall be determined at the secondary plan or block plan stage to reinforce the land use pattern and public spaces (in particular the location of parks, community facilities, institutions and open space links).
- 4.11.2.4.2 The strategic location of view corridors should contribute to the creation of neighbourhoods as they provide transitions between land uses and points of orientation.
- 4.11.2.4.3 Views and vistas shall be achieved through the strategic alignment of rights-of-ways, the layout of pedestrian circulation and open space systems and the siting of major features, public use and built form.
- 4.11.2.4.4 Views and vistas, and associated community uses such as parks, shall be enhanced with an appropriate street network which terminates primary streets at these features. Streetscape design such as planting and lighting shall reinforce views to these locations.



Entrance Feature, Manors of Wellington Crowne



Stormwater Management Pond - Fletchers Meadow







- 4.11.2.4.5 The main façades of community facilities and neighbourhood park entrances shall be oriented at terminations of primary streets to act as the view's focal points.
- 4.11.2.4.6 The community block plan will be designed with regard to the protection of the natural heritage system, including naturalized elements such as stormwater management areas and at source landscaping, to provide view corridors and vistas which are to be gratuitously conveyed to the City and not counted as part of the parkland dedication requirements.
- 4.11.2.4.7 Views and vistas shall be designed in accordance with the *Development Design Guidelines*.

## 4.11.2.5 Public Spaces and Civic Projects

Major elements of the public realm are the open space system and engineering structures. The design of the open space system should support a balanced vision for recreation, urban design, natural systems and community identity. Its design should be co-ordinated with that of engineering structures which form an integral and necessary component of the streetscape.

## **Open Space System**

The City's open space system includes recreation and natural heritage features such as parks, open space links, multi-use trail system, valley and watercourse corridors and headwater areas. Engineering elements such as stormwater management facilities can also be incorporated into the open space system. Design of the urban and recreational elements of the open space system shall be considered in conjunction with the Natural Heritage and Environmental Management and Transportation sections of this Plan. The urban open space system may also include features such as rooftop gardens and community courtyards.

## **Policies**

- 4.11.2.5.1 It is the City's intent that the open space system shall:
  - Be identified and designed as appropriate in accordance with the Natural Heritage and Environmental Management and Recreational Open Space policies of this Plan, the *Development Design Guidelines*, the City's Asset Management's Greening Policy the Community Block Plan and EIR.;
  - Contribute to the vision of creating a city of parks and gardens at Brampton and the City's Flower City strategy;



Stormwater Management Pond -Paradise Mahogany

BRAMPTON, CA

OP2006-43





Fletchers Meadow Park – Multi-use Trail



Main Street Bridge

- Be a continuous and co-ordinated system by connecting the proposed with the existing systems and the City-wide open space system through the use of green connector roads, and a pedestrian/ bikeway system;
- Enhance the visual appeal of the community, and the health, safety and comforts of residents and users by providing protection from the elements and microclimatic modification;

OP2006-43

- Preserve the natural functions of lands and vegetation for stormwater absorption and treatment, and improving air quality;
- Provide social and recreational opportunities for residents and users; and,
- Be sustainable.

## **Engineering Structures**

Engineered structures are generally located in the public right-of-way and/or public spaces and are an important part of the visual experience of the public domain. They include bridges, bridge abutments, headwalls, retaining walls, drainage channels and guardrails, among other features.

- 4.11.2.5.2 Engineering structures shall be designed to enhance the visual quality of the public domain and the community character, and in accordance with the Development Design Guidelines including:
  - The scale, form, siting and massing of engineering structures shall be appropriate to its natural and built environment;
  - Materials, colours and method of construction shall be consistent with other community design elements; and,
  - Landscaping techniques that are sustainable and enhance environmental conditions and functions.

## 4.11.2.6 Semi Public Open Space

## **Policies**

- 4.11.2.6.1 The City may require private development to allocate a portion of the net development site area for the creation of public spaces that allow reasonable use by the public, regardless of patronage.
- 4.11.2.6.2 These spaces will not be considered as contributing towards parkland dedications under the *Planning Act*.



- 4.11.2.6.3 A hierarchy of usable spaces should be created and designed to promote their usage through the use of paving materials, site furniture, lighting walls, facades, landscaping and public art.
- 4.11.2.6.4 These spaces should be linked physically and visually to the pedestrian network and other public spaces.
- 4.11.2.6.5 These spaces should be designed to ensure an adequate penetration of sunlight.
- 4.11.2.6.6 The developer should promote the active management and programming of these semi public spaces.

### 4.11.3 Elements of Built Form

Built form is generally reflective of the private realm, but also defines the limit of the public realm. Built form has identifiable aspects relating to urban structure, urban grain, density and mix, height and massing, building type, façade and interface, details and materials, streetscape and landscape.

The built form is composed of the following identifiable areas:

- Multi-storey buildings (including both tall buildings and mid-rise buildings)
- Community Revitalization
- Transit-Oriented Development
- Mixed-Use Development
- Public and Institutional Buildings
- Auto-Oriented Development

## 4.11.3.1 Multi-Storey Buildings

The use of height to create a specific urban form is appropriate at certain locations within the City. Multi-storey buildings, specifically tall buildings, contribute to the image of a city and its skyline. Their design must therefore address issues including, but not limited to, their location, massing, use, and services. Sufficient on-site amenities and facilities should accommodate the anticipated use of the building.

### Mid-Rise Buildings

Mid-rise buildings are generally considered to range between 4 and 9 storeys in height. They are encouraged to frame the street they are fronting while allowing access to sunlight to adjacent properties.



GTA Example of Multi-Storey Building





Examples of Mid-Rise Building





Mid-rise buildings are appropriate along the City's corridors and within its nodes particularly as part of the larger-scale mixed-use and transit-oriented development

The uses within mid-rise buildings should be contingent on the compatibility and flexibility of the uses with percentages of commercial, retail, office and residential uses specified depending on the location of the building. Mid-rise buildings should be permitted to develop to 3 FSI/FAR which generally allows four storeys with commercial uses at grade, and three storeys of residential uses above. A higher FSI/FAR may be considered on a site-specific basis, contingent on the merits of the quality of design and amenities of the project.

### **Policies**

- 4.11.3.1.1 Mid-rise buildings shall address the following design issues:
  - Building articulation and efficiencies;
  - Sufficient on-site indoor and outdoor amenities such as gardens, and terraces to meet the anticipated use of the occupants;
  - Servicing (i.e. loading, garbage, parking);
  - Separation between commercial and residential;
  - Access to transit;
  - The manner in which the building addresses the street and neighbouring land uses (i.e. adjacent to low-rise residential);
  - Build along the streetline and maintain common setback; and,
  - Ground floor uses.

### Tall Buildings

In the context of Brampton, tall buildings are defined as those over 9 storeys in height. Subject to the following policies, they may be appropriate for the built-up sections of the City such as along Queen Street and Downtown Brampton. High rise buildings may also be permitted in certain other areas of the City such as major nodes and gateway locations, where adequate services and road/transit capacity exist, to express or reinforce their image as focal points.

### **Policies**

- 4.11.3.1.2 Tall buildings have a significant presence and become landmarks. They must therefore have very high architectural quality and sensitive design treatments to ensure that they contribute positively to their immediate context as well as the wider Cityscape.
- 4.11.3.1.3 In addition to addressing the aspects for mid-rise buildings listed in 4.11.3.1.1, and building and engineering assessments, shadow, view, microclimatic and heritage impact studies shall be carried out to determine the potential impacts arising from tall building development.







## 4.11.3.2 Community Revitalization

In the City's established neighbourhoods and built up areas, continual maintenance and improvement are required to conserve the fabric and to ensure their vitality and efficient functioning. Community revitalisation may take various forms including infill, intensification, replacement or redevelopment.

- *Infilling* describes the action of developing on a vacant lot which is bordered by existing uses.
- Intensification suggests an increase to the amount of land and/or air rights used for a particular use. This can mean incorporating additional residential units to an existing residential building (i.e. converting a single detached house to a semi-detached house). It may also involve a commercial or industrial venture, which utilizes more land for additional building area. Or, it may involve an increase to the height of a building for additional gross floor area while not adding to a building's footprint.
  - Replacement involves the demolition of a development and replacing it with a use / built form similar to the original.
  - Redevelopment is often considered as the demolition of a development and replacing it with a more appropriate development (i.e. to lower density, to a different land use, or multiple housing, etc.). Redevelopment can also involve "reinventing" a development for a different use (for example converting an industrial building for commercial or residential uses).

These development activities are encouraged because they help make better use of the existing infrastructure and resources and meet the City's objectives for managing growth.

The key consideration for new development/redevelopment in existing built-up areas is compatibility. Compatibility does not mean uniformity or even consistency, but should relate to the context of the site and surrounding neighbourhood. The physical context includes site conditions, the existing land use and neighbourhood, landscape and townscape. As such, it may sometimes be appropriate to have the same form and scale as the neighbouring, or a completely different form and design if the intention is to create a landmark. Each case must be considered on its own merits.

When considering new development within an established residential neighbourhood, consideration must be given to the massing, scale and height of development such that it is compatible with that permitted by the zoning provisions on neighbouring residential properties. New development must allow



Belvedere Tower –Infill Development





adjacent properties to maintain their access to privacy and sunlight. Adequate separation between new and existing buildings is required, along with the use of comparably mature landscaping and fencing in order to maintain privacy and character.

If new development is of a density higher than existing, service areas (i.e. garbage storage) should be located such that these areas do not adversely affect the function or visual quality of the development, nor impinge on an adjacent landowner's ability to enjoy their own property.

## **Policies**

- 4.11.3.2.1 Community revitalization is encouraged throughout the City except in the Estate Residential and Open Space designations of Schedule "A", and subject to the policies of this Plan.
- 4.11.3.2.2 In areas of a predominant character, proposed lot sizes need not be the same, but must be compatible.
- 4.11.3.2.3 Unless otherwise specified, the overriding design consideration shall be to ensure harmonious integration with the surrounding area. This refers to compatibility in use, scale, form and character. Due consideration shall be given to a number of aspects including height, massing, disposition, setback from the street, distance between buildings, architectural form, colour, materials and cultural heritage conservation.
- 4.11.3.2.4 Proposed development shall adhere to the existing prevalent road and lotting pattern in the area. Creation of public streets is preferred over private ones.
- 4.11.3.2.5 There should be sufficient capacity in the existing transportation network, municipal infrastructure and community services to cope with the proposed development.
- 4.11.3.2.6 Gradation of height should be used such that the lower building or portions of the building is placed nearest the neighbouring structures. To minimise the potential effects on streets, stepping height should be used such that the portion fronting the street should be the lowest.
- 4.11.3.2.7 The proposed development should not cause adverse effects on the adjacent areas especially in respect of grading, drainage, access and circulation, privacy, views, enjoyment of outdoor amenities, and microclimatic conditions (such that there would be minimum shadows and uncomfortable wind conditions).
- 4.11.3.2.8 The City will encourage community revitalization projects to consider how water quality and quantity impacts can be addressed through the use of conventional stormwater management and Sustainable



Management Practices, including at source and low impact development techniques.

4.11.3.2.9 Cultural heritage resources on sites subject to community revitalization shall be protected and restored in accordance with the Cultural heritage policies of this Plan.

OP2006-43

4.11.3.2.10 Community Revitalization in Older, Mature Neighbourhoods

OP2006-107

Proposals for the development of new detached dwellings, replacement detached dwellings or building additions to existing detached dwellings in Older, Mature Neighbourhoods are subject to the policies set out in Section 4.2.1.20 and Section 5.7.7

## 4.11.3.3 Transit-Oriented Development

Transit is a priority tool to help achieve sustainable development because it reduces the impact on the environment in terms of greenhouse gases and the take up of greenfield areas. Development that supports the use of transit is thus the focus of this Official Plan.

Transit-oriented development can take different forms, but is generally located at Mobility Hubs, Major Transit Station Areas and along corridors where the typology of the built form is conducive to different modes of transportation and a mix of land uses. As well, transit-supportive development will be promoted in areas outside of these specific locations and must be advocated early in the planning process such that new development is flexible and transit can be introduced at the earliest opportunity.

The key elements of transit-oriented development are density, design and diversity as articulated in the policies below.

## **Policies**

OP2006-43

- 4.11.3.3.1 Transit-oriented development must be sustainable and affordable.
- 4.11.3.3.2 Street-oriented uses must be located along arterial roads which will provide a more attractive and safe environment for pedestrians. Reverse frontages and lotting along arterial roads, and commercial strip development with large parking lots fronting onto the road are prohibited.
- 4.11.3.3.3 A mix of higher density uses are encouraged along intensification corridors and other arterial roads to encourage transit use and reduce travelling distances. The policies in Section 4.11.3.4 shall apply if mixed uses are proposed.



Church Street – Affordable Housing

OP2006-43







GTA Example of Live-work Units

OP2006-43



GTA Example of Mixed-Use Development

OP2006-43

Urban Design
City of Brampton Official Plan 2006
September 2020 Consolidation

# 4.11.3.3.4 Pedestrian access between arterial roads and the interior of blocks shall be designed to minimise walking distance and to provide easy accessibility to transit stops.

4.11.3.3.5 A pedestrian-friendly, transit-sensitive streetscape design along arterial roads is required by locating retail uses at grade, and by providing continuous sidewalks on both sides of the street and amenities to improve the microclimate along streets.

## 4.11.3.4 Mixed-Use Development

Mixed-use development refers to development with integrated uses either horizontally or vertically or a combination of both. They come in a variety of forms ranging from live-work to mixed use buildings to mixed-use districts.

Mixed-use development provides variety and richness of community life and is particularly effective in supporting focal points and gateways. Integrated development is proposed in the Central Area, and designated Mobility Hubs, and Intensification corridors of the City where transit is accessible and there is an existing concentration of complementary uses. These developments allow efficient use of existing resources and municipal infrastructure, especially in supporting public transit. At these prominent locations, mixed-use development is encouraged to provide an increased level of activity and reinforce their visual and functional prominence. At a more local level, mixed uses contribute to promoting pedestrian activity and animated street life for extended period of time. Diversity of uses is encouraged to promote the potential for individuals to live and work within the community.

Mixed use development shall be subject to a high standard of urban design to support their landmark image and functions as appropriate, promote transit oriented development, create a favourable pedestrian realm, and ensure compatibility of the various uses within and without the development. In addition to the policies for the single uses, special attention shall be given to contextual design and planning through a combination of careful site layout, built form, street and streetscape design as well as on-site amenities.

## **Policies**

4.11.3.4.1

Mixed-use buildings are permitted, as-of-right, within the City while larger scale comprehensive mixed use development shall be encouraged in the Central Area, and designated Mobility Hubs and Intensification corridors.

4.11.3.4.2 Consolidation of building sites shall be encouraged in the interest of comprehensive planning to achieve better site configuration and amenities, and land use and design efficiency.

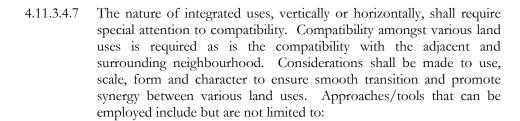


- 4.11.3.4.3 The permitted uses within mixed-use buildings will be contingent on its location, and the mix and intensity of the proposed uses. For larger scale mixed-use development, block plans and/or design briefs shall be prepared to determine the exact use, mix, form, density, services requirements and amenities.
- 4.11.3.4.4 Mixed-use development shall cater to all modes of travel but priority shall be given to transit and walking.
- 4.11.3.4.5 Transit and mixed-use are mutually supportive. Diversity of uses provides for round-the-clock use of transit and adds to vibrancy and economic vitality. The policies in 4.11.3.3 shall apply to promote transit-oriented design in mixed-use development. Consideration shall also be given to:
  - Require transit shelters and/or transit stations within larger scale mixed use development/districts;
  - Design transit facilities as focal points and amenities;
  - Ensure direct pedestrian linkages to transit facilities;
  - Include park and ride facilities;
  - Include amenities for cyclists;
  - Encourage shared parking; and,
  - Allow a lower parking requirement to encourage use of alternative modes including transit, walking and cycling.
- 4.11.3.4.6 An attractive and efficient pedestrian realm is key to the success of mixed-use development. To enhance walkability, compact development form and human scale design shall be employed with particular considerations given to the following:
  - Disposition and orientation of buildings eg. siting buildings to frame the street and define edges, orienting at least one entrance to face towards an abutting street and connecting it directly to the sidewalks;
  - Providing continuous pedestrian connections by minimising the number of curb cuts;
  - Creating interest along the street to make the streetscapes more walkable and attractive; eg. in appropriate locations encourage ground floor retail, restaurants and other pedestrian friendly uses; creating interesting architectural character and built form specially at street level through massing, staggering frontage, display windows, the use of weather protection features such as awnings and canopies etc.



Example of Live-work Units





- Site layout and built form eg. using building setbacks, disposition, orientation, height, width, roof form, materials and façade articulation similar to that prevalent in the surrounding;
- Orientating uses and features with potentially adverse impacts away from neighbouring uses/buildings eg. avoid garages, parking lots or service areas facing or impinging on the front of neighbouring buildings;
- Locating community uses or less intensive uses on the perimeter or interface area; and,
- Use of open spaces, public squares, and natural features to provide screening or buffer.

## 4.11.3.5 Public and Institutional Buildings

Institutional development includes schools, libraries, community centres, fire/police stations, performing arts centres and places of worship. These buildings have the capacity to be the focal point of a community with a distinct identity. As such, the design of these buildings should recognize their civic importance with a view to reinforcing their focal significance to contribute to their potential as landmarks.

### **Policies**

- 4.11.3.5.1 Community and institutional development sites will generally be located at focal intersections of primary streets with the main entrance facing the street to facilitate maximum visibility.
- 4.11.3.5.2 Special architectural elements will be used to create a distinct identity.
- 4.11.3.5.3 Special attention will be paid to site access, setbacks, parking areas, landscaping and signage which shall be designed in accordance with the *Development Design Guidelines*.
- 4.11.3.5.4 Where public and institutional buildings including schools are proposed within upscale executive residential areas, a higher level of design shall be required by the City as a condition of development approval.



Provincial Offences Courthouse, 5 Ray Lawson Boulevard



## 4.11.3.6 Auto-Oriented Development

While the City's core design objectives are to give priority to pedestrians and transit, certain auto-oriented development is still necessary including gas bars and related uses, automobile repair and sales facilities and drive-through restaurants. By their nature, these developments are usually visually prominent along major roads and intersections. Their operational and functional requirements are often inconsistent with the City's urban design objectives. To reconcile these differences, the following development design principles are set out for auto-oriented development:

## **Policies**

- 4.11.3.6.1 Designation of auto-oriented uses shall be subject to the policies in Section 4.3.7 of this Plan and the Secondary Plans. As a general policy, auto-oriented development is not permitted at main gateways, in the Central Area, office centres, within close proximity to residential areas and to other auto-oriented uses.
- 4.11.3.6.2 Where permitted, auto-oriented development shall be designed to reinforce street edges, achieve a pedestrian scale and contribute to a high quality public realm and streetscapes through a combination of site planning, landscaping and built form including:
  - Locating the principal building at or near the street edge;
  - Locating parking and service areas away from the street such as at the rear or flank of the building that are not facing or exposed to the public realm, and/ or screened from neighbouring properties;
  - Locating the stacking and drive-through lanes at the rear or side yards and not between the building and the street to minimise the impact on streetscape and the adjacent properties, and to ensure a positive contribution to the pedestrian environment;
  - Landscaping the stacking and drive-through lanes and the parking areas to soften the visual elements; and,
  - Maintaining an effective level of vehicular traffic functions both within the site and on the surrounding road network and providing clear separation of vehicular and pedestrian traffic to ensure ease and safety of movement.
- 4.11.3.6.3 In addition to the policies in Section 4.11.3.6.1 to 4.11.3.6.2, development plans for gas bars and related uses shall address building massing and scale as well as issues specific to these uses including



Gas Station (Bovaird Drive) -Complementing Adjacent Residential Development



Drive-Thru Facility



Restaurant with Drive-Thru Facility





canopies, pumps and islands, ancillary buildings and structures, signage and lighting.

4.11.3.6.4 The City shall prepare city-wide detailed design guidelines to guide the development of auto-oriented uses.

## 4.11.3.7 Loading Areas

- 4.11.3.7.1 Loading areas are necessary to help service business operations. They shall be designed to:
  - Minimise the visual, noise and air impact on the surrounding environment. In commercial development, the service and loading areas shall be located away from residential areas, arterial roads and primary roads;
  - Orient away from the general circulation of people and automobiles;
  - Be accessible but not highly visible;
  - The implementing zoning by-law may contain setback provisions between loading areas and arterial roads; and,
  - Maintain a reasonable separation distance from residential areas.

## **4.11.3.8** Parking

- 4.11.3.8.1 Site planning should minimise the areas of parking as much as possible through their configuration, the use of landscaping and grading. This can be achieved by locating parking to the rear of buildings and in areas that can be appropriately screened from the adjacent street and surrounding land uses by the use of landscaping. The following design principles shall apply to parking:
  - Parking areas shall be organized into small units separated by landscaping and pedestrian facilities to provide safe, attractive pedestrian environments and visual enhancement. Large unarticulated parking areas shall not be permitted;
  - Sustainable stormwater practices such as permeable pavement and bioretention should be integrated into parking areas to the greatest extent feasible;
  - Convenient surface parking shall be provided for commercial areas without affecting the character of major streetscapes. Parking areas should be located wherever possible at the rear or side of the blocks and connected to the streetscape through pedestrian links or covered ways;





- In institutional areas, access point to parking areas shall be minimised to reduce their impact on the surrounding streetscapes. Shared parking with adjacent parks shall be considered;
- On-street parking is encouraged on primary roads to promote convenience and traffic calming where it is compatible with or does not conflict with the provision of transit service.

## 4.11.4 Implementation

### **Policies**

OP2006-43

OP2006-176

- 4.11.4.1 Urban design objectives and principles shall form an integral part of the City's land use planning and decision-making processes to ensure that the goal of achieving an attractive and sustainable physical environment is met. All forms of development shall be subject to the policies of this section.
- 4.11.4.2 The City shall take a leading role in proactively promoting superior physical development design including the creation of a high quality public realm.
- 4.11.4.3 The City of Brampton shall use a variety of tools in accordance with the policies in Section 5 of this Plan and the *Planning Act*, to help provide principles and guidance towards promoting a City that "involves place, people and visions". These include, but are not limited to:
  - City-wide Development Design Guidelines,

 Architectural Control, as per the Architectural Control Guidelines chapter of the Development Design Guidelines,

- the Block Planning process,
- Tertiary plans/district design plans,
- Subdivision approval,
- Zoning and design standards,
- Site plan control,
- Design briefs,
- Current municipal development engineering standards,
- Region of Peel Crime Prevention Through Environmental Design (CPTED) Principles document,
- Sustainability Community Development Guidelines, and
- Sustainability Score and Sustainability Summary.
- 4.11.4.4 The City's zoning by-law shall be reviewed to ensure consistency with the policy in this section.





- 4.11.4.5 The City's municipal development engineering standards shall be reviewed to ensure consistency with the policy in this section and to facilitate innovative physical design.
- 4.11.4.6 The City will review the *Development Design Guidelines* as appropriate to address sustainable management practices, new technology etc. in consultation with public agencies.
- 4.11.4.7 When utilizing the implementation tools stated in Section 4.11.4.3, all development and redevelopment will be subject to the consideration of the following elements:
  - (i) Sustainability: How the design promotes the use of non-renewable resources and takes into account anticipated long term social, economic and environmental needs and projected ability to maintain the new buildings and infrastructure and contributes to the natural heritage system and landscapes and implements sustainable water management practices.
  - (ii) Enhancement: How the physical development shall conform to the City's overall structure, respect and enhance the specific character of its immediate neighbourhood and represent housing choice and affordability, social diversity, community stability and economic vitality.
  - (iii) Sense of Identity: How the physical development enhances the sense of belonging and civic pride, and communicate the identity of the community.
  - (iv) **Diversity**: How the physical development promotes a diversity of design, form and use.
  - (v) Open Space: How the physical development contributes to the vision of creating a city of parks and gardens at Brampton; celebrate the Floral City heritage; provides additional accessible Open Space and linkages to the City's Open Space network, and contributes to the natural heritage system.
  - (vi) **Preservation**: How the significant elements of the built and natural heritage shall be maintained and protected in new development. Some of the significant elements include:
    - Natural heritage features such as woodlots, valleylands and watercourse corridors, wetlands, and ponds,
    - Built structures such as significant architecture,
    - Cultural heritage features; and,
    - Important views and vistas.







- (vii) **Scale**: How the physical development utilizes spatial definition techniques to emphasise and reinforce a human scale orientation and massing, horizontally and vertically, and to enable harmonious integration with the existing and surrounding development.
- (viii) **Circulation**: How the transportation system functions and represents a high standard of design. Priority shall be accorded to support and enhance public transit, pedestrian and bicycle movement.
- (ix) **Accessibility:** How the physical development promotes universal design and accessibility.
- (x) **Safety**: How the design and use of the physical development can lead to a reduction in the fear and incidence of crime and an improvement in the quality of life.
- (xi) **Human Services**: How the physical design contributes to the effective and efficient provision of human services including health, social, special and assisted housing, education, and police.
- (xii) Land Use Compatibility: How the distribution of land uses are designed to ensure appropriate transitions between the different land uses, promotion of compatibility of each component and ensuring of a diversity of community functions. Where the use of buffer is required, the following design considerations shall be heeded:
  - Planting, grading and building orientation shall be used to the greatest possible extent;
  - Associated walls and fences shall be unobtrusive and proportioned to the local setting;
  - Buffer components used in the original design shall be of long term maintainability; and,
  - Buffer shall contribute to environmental features.
- (xiii) Energy Conservation: How the physical design contributes to promote effective energy conservation eg. how the building design and orientation maximize passive solar energy gain and minimise energy loss from prevailing winds; how plant materials are utilised to reduce heat loss in winter and heat gain in summer; and how land use and supporting facilities are arranged to encourage energy conservation lifestyles.
- (xiv) **Public Health**: How the design and use of the physical development positively contribute to human health

OP2006-43





OP2006-176 Section 4.11.4.9

- 4.11.4.9 Public appreciation and support for superior and innovative urban design is important to the successful implementation of this policy. Various means shall be provided to encourage the public to participate in and contribute to the physical development of the City including design committee, design competitions, urban design awards, and other similar initiatives to be established.
- 4.11.4.9 The "Sustainability Score and Sustainability Summary" is a mandatory submission requirement as part of a complete development application. Development applications must achieve a Sustainability Score within the Bronze (minimum) Threshold. Achievement of a Sustainability Score within the Silver (good) or Gold (excellent) Thresholds is strongly encouraged. The scores are determined using the Sustainability Assessment Tool and considers site elements including, but not limited to:
  - Compact Development
  - Land Use Mix and Diversity
  - Green Buildings
  - Site Accessibility
  - Landscape and Street Tree Plantation/Preservation
  - Housing Unit Mix
  - Community Form
  - Natural Heritage
  - Parking
  - Pedestrian Connections
  - Cultural Heritage
  - Street Networks and Blocks
  - Site Permeability
  - Transit Supportiveness
  - Active Transportation
  - Walkability
  - Stormwater Management
  - Park Accessibility
  - Soil Restoration/Enhancement
  - Energy Conservation
  - Potable Water Conservation
  - Lighting
  - Bird Friendly Design
  - Materials and Solid Waste Management
  - Reduction of Heat Island

Along with the Sustainability Score, applicants must also submit a Sustainability Summary.









### 4.12 FINANCIAL AND PHASING

Providing services to the citizens of a City is a costly undertaking, particularly under conditions of rapid growth when financial resources must be allocated to both existing communities and to new development area. Accordingly, establishment of an appropriate system of financial priorities to guide municipal spending represents a vital part of an Official Plan.

Land development is a consequence of actions and processes ranging from initial Official Plan amendments and expansions, to final approvals, the issuance of building permits and actual construction. It is obviously not practical or cost effective for the City or other approval and servicing agencies to process or service all development simultaneously. As a consequence, some degree of phasing or sequencing of developments is a naturally occurring phenomena. Priorities are inevitably set, but the real challenge lies in determining the appropriate basis for this phasing or priority setting; whether based on ad hoc judgements or, alternatively, on sound guidelines that seek to optimize the costs and benefits of choices from an overall municipal or public perspective. The objectives and policies of this section assume that phasing practices ought to be based on the latter optimization criterion.

### 4.12.1 Financial

### **Objectives**

It is the objective of the Financial policies to:

- a) Protect the financial integrity of the City by ensuring the provision of acceptable levels of service at the lowest possible cost; and,
- b) Work in cooperation with the Region of Peel, and other authorities as appropriate, to ensure the financial integrity of the City and the efficient and effective provision of services, avoiding duplication.

### **Policies**

- 4.12.1.1 The City supports the principle that new growth should support itself in terms of capital requirements and, accordingly, will utilize the provisions of the *Development Charges Act* and related mechanisms to the maximum extent permissible to obtain financing for that purpose.
- 4.12.1.2 Recognizing that some capital costs cannot be funded from Development Charges, the City will endeavour to plan and manage its finances so as to minimize the use of debenture financing for such costs.

OMB Decision June 26, 2014 PL080248

## Financial & Phasing



- 4.12.13 The City shall endeavour to manage growth, on both a City-wide and sub-area basis, to ensure that an appropriate balance is maintained between demands for services and overall fiscal capacity.
- 4.12.1.3 The City acknowledges the need to adopt supportable service level criteria for municipal services as a basis for establishing appropriate financial policies.
- 4.12.1.4 The City will periodically review its overall financial management procedures to consider the merits of utilizing various cost saving and efficiency measures such as:
  - (i) The establishment and maintenance of appropriate asset replacement reserves;
  - (ii) The preservation of a significant variable component within departmental budgets in order to respond effectively to economic cycles;
  - (iii) Efforts to reduce the dependence of programs on property tax financing;
  - (iv) Reviews of capital facility standards and cost estimates from time to time;
  - (v) Strongly advocating the reassessment of all property at regular intervals to ensure that the City is effectively able to charge fair taxes on all land uses;
  - (vi) The maintenance of debt charges at a low percentage of operating expenditures; and,
  - (vii) Conducting building and property rationalization studies from time to time to identify unutilized or underutilized assets which can be put to better use or liquidated to build up asset replacement reserves.
- 4.12.1.5 Recognizing the financial benefits of a high proportion of commercial, industrial and business assessment, the City shall endeavour to:
  - (i) Commit an effective level of financial resources and staff effort to the task of formulating and implementing promotion strategies that will attract such development to Brampton;
  - (ii) Review applications for converting employment lands to residential within the context of a municipal comprehensive review to assess matters including but not limited to the degree to which they would shift the City's overall portfolio of attractively located commercial/industrial locations over the short and long term relative to the amount of non-residential







- development that could realistically be attracted to those locations from a market perspective; and,
- (iii) Review its parking standards, building setbacks, landscaping and site plan standards, and its traffic management procedures, from time to time, to ensure that appropriate standards for commercial industrial and business uses are maintained.
- 4.12.1.6 The City shall prepare and maintain a comprehensive financial policy to be utilized along with short and long term capital and operating programs and budgets to manage the financial affairs of the City in a manner consistent with the objectives and policies herein and to determine sources of funds and establish project priorities. The Financial Policy should specify appropriate targets and objectives related to:
  - (i) Overall servicing levels;
  - (ii) User charges and mill rates;
  - (iii) Residential to non-residential assessment ratios;
  - (iv) Non-development fund reserves per capita; and,
  - (v) Reserve fund surpluses or deficits.

## 4.12.2 Phasing

## **Objectives**

It is the objective of the Phasing policies to use development phasing mechanisms to:

- a) Optimize the costs and benefits of development sequencing alternatives from a municipal and public perspective;
- b) Safeguard and enhance the financial health of the City; and,
- c) Avoid creating levels of demand for essential services that will reduce service levels below acceptable standards relative to the existing and committed capacities of such servicing systems.

## **Policies**

4.12.2.1 The following criteria shall collectively be used, in an overall costbenefit context, as the basis for selecting those individual properties, subdivisions, or groups of properties or subdivisions, which ought to





OP2006-43 OMB Decision PL120151 October 2, 2015 Section 4.12.2.1 (vii)

Financial & Phasing

City of Brampton Official Plan 2006 September 2020 Consolidation be given development priority with respect to all stages of the development approval process including Official Plan amendments, Secondary Plan studies and subdivision and rezoning applications:

- (i) <u>Financial</u>: Developments will be evaluated in relation to the overall growth rate that can be supported by the City without decreasing service standards or imposing undue increases in taxation, and projects that actually improve the overall tax base on a net basis will be appropriately recognized;
- (ii) <u>Support to Existing Infrastructure</u>: Favours those developments which infill or round out existing communities, which can make use of existing under-utilized facilities, and which will expedite the completion of missing links or components of partially completed facilities;
- (iii) <u>Piped Services (Sewer and Water)</u>: Favours those developments which are most economically (to the City and the Region) provided with piped services in the context of current and planned construction programs;
- (iv) <u>Transportation Services (Road and Transit</u>): Favours those developments which are most readily and economically provided with roadway facilities and with transit services;
- (v) <u>Parkland and Community Services</u>: Favours those developments which satisfy City and Regional requirements and standards with respect to the provision of parkland and community services;
- (vi) Consistency with Housing Needs: Favours those developments which best support the provision of a housing supply consistent with market demand and with the needs of those who work in Brampton;
- (vii) Environmental Concerns (Sustainability etc.): Favours those developments which are sustainable, contribute to the conservation of water and energy, are likely to have the greatest freedom from noise and air pollution and which minimize and mitigate adverse impact on the natural environment, including ecosystem function, environmentally sensitive areas, natural hydrologic regime and flood susceptible areas in accordance with clear objective criteria or measures;
- (viii) Employment Land Supply: Favours those developments, which best maintain or help to achieve objectives for employment growth by providing business, commercial and industrial lands in strategic locations;
- (ix) <u>School Related Concerns</u>: Favours those developments which will maintain or help to achieve acceptable levels of school facility service;





- (x) Availability of Agricultural Land: Favours those developments that are on the least capable agricultural land, are contiguous to existing development, and do not encroach on large units of undeveloped agricultural lands that are defined by significant natural or man-made boundaries;
- (xi) Risk Prevention and Reduction: Favours those developments that have prevention and/or mitigation measures in place that will help eliminate or reduce the probability of an emergency from occurring (prevention) and/or reduce the impact caused by an emergency that cannot be prevented (mitigation);
- (xii) Consistency with other Official Plan Policies: Favours those developments which are most consistent with any relevant Official Plan policies other than those related to the preceding criteria; and,
- (xiii) Application Date: Among developments which are rated relatively equally on all of the other criteria, favours the earliest development application in official circulation.
- 4.12.2.2 Based on the Financial Policies in Section 4.12.1 of this Plan, the Phasing Objectives in 4.12.2, and growth forecasts developed from time to time by the Province of Ontario, Region of Peel and City of Brampton; the City may adopt an annual growth target of approximately 5,500 residential units per year to be used in establishing priority for planning and budgeting of new infrastructure and services and in phasing of development approvals that could otherwise result in the target being exceeded. The annual growth target shall not limit development in Downtown Brampton or the Central Area where high levels of growth are to be encouraged in keeping with the principles of this plan and the relevant Secondary Plan policies.

Council also maintains the option of taking away allocation from applicants who have not shown significant signs of advancing towards draft approval.

- 4.12.2.3 Notwithstanding the broad intent and flexibility of the preceding policies, the City shall clarify and detail its phasing intentions at the Official Plan Amendment or Secondary Plan stage.
- 4.12.2.4 When development priorities are established and incorporated into comprehensive phasing plans in accordance with the policies of this section, developers may be required to enter into phasing agreements satisfactory to the City as needed to guarantee that rates of development will not outpace the provision of services, particularly those that are beyond the direct control of the City.

OMB Decision August 20, 2015 PL080248

## Financial & Phasing



- 4.12.2.5 The City recognizes that the responsibility for providing some types of essential services rests predominantly with other jurisdictions such as the Region of Peel and the Province of Ontario, and accordingly the City urges those jurisdictions to:
  - (i) Address their phasing responsibilities in a comprehensive, constructive and equitable fashion based on objective analysis in partnership with the Area Municipalities;
  - (ii) Focus on flexible criteria based phasing approaches as proposed herein rather than rigid geographic approaches;
  - (iii) Recognize that they may be requested to support a phasing option that is not their optimum choice, but which offers the most favourable balance of benefits on a multi-jurisdiction basis; and,
  - (iv) Use the City as the prime phasing agent to implement both City and Regional phasing measures so that multi-layered phasing actions are properly coordinated.

## Financial Phasing Policies

- 4.12.2.6 The City shall consider conducting comprehensive financial evaluation studies as appropriate to examine the interrelationship of a variety of financial and related variables, in comparison to similar municipalities, for the purpose of establishing desirable and minimum baseline financial conditions for Brampton. The variables to be evaluated in such financial studies should include assessment ratios, mill rates, non-development fund reserves per capita, overall servicing levels, user charges, deficit control, etc.
- 4.12.2.7 Financial monitoring mechanisms referenced to these desirable and minimum baseline financial conditions would be required as a means of determining when phasing becomes necessary.
- 4.12.2.8 If and when financial phasing becomes necessary in Brampton and when such a measure is properly supported by a comprehensive financial evaluation study and monitoring mechanism as referenced in this section, it is suggested that:
  - (i) Development release targets be determined on an annual City wide basis; and,
  - (ii) That consideration be given to those developments that contribute to achieving the City's employment targets.

OMB decision August 20, 2015 PL080248

## Financial & Phasing





## **Transportation Phasing Policies**

- 4.12.2.9 The City shall endeavour to ensure that transportation improvements that are required to serve development in any particular sub-area of the City are constructed when needed, whether or not such improvements are located within or outside of that sub-area. To that end, the City may adopt specific transportation improvement phasing tables as matters of City policy to ensure that the transportation infrastructure required to adequately accommodate existing and proposed developments will be provided as required.
- 4.12.2.10 The City will monitor the state of the transportation system relative to existing and approved development levels in various sub-areas and for the City as a whole, and will conduct transportation studies as appropriate to address changing circumstances or additional transportation improvements, as a basis for potential adjustments to transportation phasing mechanisms.

## **Health Care Facility Phasing Policy**

4.12.2.11 The City shall continue to urge the Province to adopt reasonable health care services and facility standards applicable to Brampton and endeavour to ensure that the provision of appropriate health care services keeps pace with the rate of residential growth.

## Other Essential Services Phasing Policy

4.12.2.12 The City shall endeavour to ensure that transportation facilities, schools, health care facilities, or any other essential services are available or specifically committed as part of the development approval process.







### 4.13 PARKWAY BELT WEST

The Parkway Belt West Plan was prepared in 1978 by the Province of Ontario, for the purpose of creating a multi-purpose utility and transportation corridor, urban separator and linked open space system. The Plan extends from Hamilton to York Region. Certain lands along the southern edge of City of Brampton are subject to the Parkway Belt West Plan.

The Parkway Belt West Plan, July 1978 was prepared by the Province under the provisions of the *Parkway Belt West Planning and Development Act* and the *Ontario Planning and Development Act*. In 1994, the enabling legislation *Parkway Belt Planning and Development Act*, 1973 was repealed and the authority is now found within the *Ontario Planning and Development Act*.

## **Policies**

- 4.13.1 Development within the limits of the Parkway Belt West Plan area is governed by the map designations and policies of the Parkway Belt West Plan, July 1978 (as amended) which is deemed to form part of this Official Plan. For an official and more detailed description of the Plan area, reference should be made to The Parkway Belt West Plan, July 1978, and all amendments thereto.
- 4.13.2 Two specific designations, namely Provincial Highway (which refers to the portion of Highway 410 south of Steeles Avenue, all of Highway 407 and the 407 Transit way) and Open Space are indicated within the Parkway Belt West Plan Area on Schedule "A" of this Plan. These designations are considered to be the same as, or consistent with, those that are contained within the Parkway Belt West Plan, and also collectively represent the area of that Plan as amended to December 31, 2005. In the case of any discrepancy between the Parkway Belt West Plan prevail.
- 4.13.3 The lands between Highway 407 and the Hydro Corridor from Highway 410 to Torbram Road and designated "Industrial" on Schedule "A" are intended to be used for an appropriate range of Industrial uses to be specified in a secondary plan to be implemented through an official plan amendment. Until such time as such a Secondary Plan amendment is approved, the use of the subject lands shall be limited to those uses and related conditions set out for those same lands in the Parkway Belt West Plan, July 1978, as amended to June 28, 1993.





#### 4.14 SPECIAL STUDY AREAS, CORRIDOR PROTECTION AREAS AND SPECIAL LAND USE POLICY AREAS

#### 4.14.1 Special Study Areas

The Special Study Area designation on Schedule "A" identifies areas which are the subject of ongoing comprehensive land use studies. The appropriate specific designations for these areas have not been determined at this time, but will be implemented by Official Plan Amendment when necessary.

#### 4.14.1.1 Clarkway Drive/Castlemore Road/Mayfield Road Special Study Area

Lands east of Clarkway Drive, north of Castlemore Road and south of Mayfield Road are primarily designated Industrial with a portion east of Clarkway Drive currently designated Residential. As part of the background to the preparation to the City's Growth Plan Amendment, the need for the City to designate additional employment land and find opportunities to intensify existing designated lands was identified.

4.14.1.1.1 The City shall conduct a study and analysis of employment generation and design as part of the Secondary Planning process, which shall include policies and strategies to encourage the development of higher density employment uses and evaluate the viability of the lands currently designated Residential east of Clarkway Drive to be redesignated Industrial. The potential redesignation shall address the area's contribution to the City's future employment needs.

#### 4.14.1.2 McVean Drive/Rae Avenue Special Study Area

Part of Lot 12, Concession 8 ND and designated Estate Residential in the Official Plan.

## **Policy**

The potential to permit a Place of Worship on the subject lands shall 4.14.1.2.1 be determined through a comprehensive study process undertaken by the land owner to determine if the use can be developed in a manner that is complementary and compatible with the existing rural estate community.

> The study shall take into consideration the criteria set out in Section 4.9.8 and other relevant policies of the Official Plan, including scale, access, buffering, parking, integration with the surrounding natural environment and available municipal infrastructure, including

OP2006-43

OP2006-44

Special Study Areas, **Corridor Protection** Areas & Special Land **Use Policy Areas** 







OP2006-44

OP2006-44

Special Study Areas, Corridor Protection Areas & Special Land Use Policy Areas

City of Brampton Official Plan 2006 September 2020 Consolidation servicing. Specific uses and related restrictions will also be considered and prescribed through this special study process and implemented by way of an Official Plan Amendment.

## 4.14.1.3 5253 Countryside Drive Special Study Area

The property is located south of Countryside Drive, east of Clarkway Drive and described as Part of Lot 15, Concession 11 ND, and is subject to Secondary Planning for Area 47.

## **Policy**

4.14.1.3.1 As part of Secondary Planning for Area 47, the subject property will be studied to determine if a Place of Worship can be developed in a manner that is complementary and supportive of the planning objectives for the Highway 427 Industrial Secondary Plan Area.

The study shall take into consideration the criteria set out in Section 4.9.8 and other relevant policies of the Official Plan, including scale, access, buffering, parking, integration with the surrounding natural environment and available municipal infrastructure, including servicing. Specific uses and related restrictions will also be considered and prescribed through the secondary plan process and implemented by way of an Official Plan Amendment.

## 4.14.1.4 10307 Clarkway Drive Special Study Area

The property is located east of Clarkway Drive, north of Old Castlemore Road and described as Part of Lot 12, Concession 11 ND, and is subject to Secondary Planning for Area 47.

## **Policy**

4.14.1.4.1 As part of Secondary Planning for Area 47, the subject property will be studied to determine if a Place of Worship can be developed in a manner that is complementary and supportive of the planning objectives for the Highway 427 Industrial Secondary Plan area.

The study shall take into consideration the criteria set out in Section 4.9.8 and other relevant policies of the Official Plan, including scale, access, buffering, parking, integration with the surrounding natural environment and available municipal infrastructure, including servicing. Specific uses and related restrictions will also be considered and prescribed through the secondary plan process and implemented by way of an Official Plan Amendment.





#### 4.14.2 **Corridor Protection Areas**

The Corridor Protection Area designation on Schedules "A", "B" and "B1" identifies areas for which the determination of the location and precise characteristics of a higher order transportation corridor or of the associated and connecting arterial road network is dependent on the completion of additional transportation studies, and for which specific land use planning and development approvals processing may not be completed until such transportation studies are sufficiently complete.

There are three Corridor Protection Area designations in the Plan i.e., the two North-South Corridor Protection Areas for North West Brampton and Bram West and the Highway 427 and Arterial Network Corridor Protection Area.

## North-South Corridor Protection Areas (North West Brampton and Bram West Secondary Plan)

The findings of a transportation study (North West Brampton Transportation Infrastructure Phase 1 Report, July 2001) prepared for the North West Brampton Urban Boundary Review recommended the need for a Higher Order North-South Transportation facility in order to service the future urban development of these lands and to accommodate future traffic growth from points north and west of the municipality.

As part of the Ministry of Transportation's Strategic Directions document (January 2003), a new East-West Transportation Corridor linking the GTA to the Guelph area was identified north of Mayfield Road and south of the Oak Ridges Moraine that included a North South Transportation Corridor connection in the vicinity of the Brampton/Halton Boundary.

Based on complete analysis of environmental constraints, existing and proposed land uses, travel demand and operations of the local and Provincial road network, a report prepared by iTrans Consulting (North South Transportation Corridor Study, September 2003) for the City of Brampton and the Ministry of Transportation identified that the need for a physical connection of a North-South Higher Order Transportation Corridor to Highways 401 and 407 and identified a Corridor Protection Area in West Brampton and South East Halton.

The recently released Provincial Growth Plan (June 2006) also identifies a GTA-West Transportation Corridor that conceptually extends from the Guelph area to the area of Highway 50 or beyond, along the vicinity of Brampton's northern boundary. The Ministry of Transportation has included the process of examining the Brampton North-South Transportation Corridor and potential linkages to the GTA-West Transportation Corridor as part of an Area Transportation Network and Needs Study that will be undertaken as the first stage of an EA study, and that will examine potential transportation improvements in an area from Highway 400 westerly beyond the Niagara Escarpment south of the Oak Ridges Moraine.

Appealed to the OMB (Ivy Manor/Destonia, Lorwood Holdings, Maple Lodge Farms, 121949 Ontario Inc.) All of Section 4.14.2

Appealed to the OMB (North West Brampton Landowners Group)

Appealed to the OMB (North West Brampton Landowners Group)

Special Study Areas, **Corridor Protection** Areas & Special Land **Use Policy Areas** 



Appealed to the OMB (North West Brampton Landowners Group)

Appealed to the OMB (Ivy Manor/Destonia, Lorwood Holdings, Maple Lodge Farms, 121949 Ontario Inc., North West Brampton Landowners Group)

Special Study Areas, Corridor Protection Areas & Special Land Use Policy Areas

City of Brampton Official Plan 2006 September 2020 Consolidation The City expects that a joint Halton-Peel Transportation Network Study will be initiated in the near future to review overall transportation network interrelationships and requirements with a view to confirming the results of the September 2003 North-South Transportation Corridor Study, or to proposing an alternative means of providing the necessary transportation capacity to accommodate future transportation demands in West Brampton and East Halton Hills.

Council supports the development of a North-South Higher Order Transportation Corridor in West Brampton which is proposed to cross the Credit River and link North West Brampton with the Bram West Secondary Plan and Highway 407. Council recognizes that this facility will be required to support the full development of North West Brampton and that a corridor needs to be protected from development.

## **Policies**

## 4.14.2.1 Corridor Protection Area – North West Brampton

4.14.2.1.1 Consent to sever, minor variance, subdivision, site plan and zoning applications and applications for approval of mineral aggregate operations within the Corridor Protection Area coincident with the Special Study Area designation identified on Schedule "A" to this Plan shall not be approved if it is determined that the development proposal may unduly restrict the alternatives for the planning or construction of a North-South higher order transportation facility as contemplated by Section 4.14.2 of this Plan.

4.14.2.1.2 The alignment of a North-South Higher Order Transportation Corridor shall be determined by an Environmental Assessment Study, or by a process satisfactory to the municipal stakeholders and the Province of Ontario. However, the North West Brampton Urban Boundary Review and the Bram West Review planning programs should continue in accordance with previous Council direction prior to the determination of the preferred alignment of a North-South transportation facility, provided that any official plan amendment adopted as a result of these planning processes identifies and protects all feasible potential alignments.

It is Council's intent to assess alternative alignments and to enter into discussions with the Province and other jurisdictions to protect for and subsequently establish the necessary corridors within the City.



## 4.14.2.2 Corridor Protection Area - Bram West Secondary Plan

### **Policies**

4.14.2.2.1 No new development will be approved within the Bram West Secondary Plan Corridor Protection Area as identified on Schedule "A" to this Plan, or within the lands bounded by the Financial Drive extension to the north, the municipal boundary to the south, Winston Churchill Boulevard to the west and Heritage Road to the east, unless it is determined that the development proposal will not encumber the optimum ultimate construction of a north-south transportation facility and the related Bram West Parkway.

(Ivy Manor/Destonia, Lorwood Holdings, 1212949 Ontario Inc. and Maple Lodge Farms) All of Section 4.14.2.2

Appealed to the OMB

- 4.14.2.2.2 The Bram West Secondary Plan Corridor Protection Area on Schedule "A" incorporates a narrow band centered on the identified major arterial or higher order corridor that connects to Highway 407 south of Steeles Avenue to indicate that this connection point is substantially fixed and the alignment flexibility south of Financial Drive is limited, but that the precise location and width of the required corridor, whether for a major arterial or for a component of a more major transportation facility, is still dependent on the further studies referenced below.
- 4.14.2.2.3 Notwithstanding Section 4.14.2.2.1 of this Plan, the existing Maple Lodge Farms poultry and egg processing plant and ancillary uses located on a site of 130 acres in the West Half of Lot 2, Concession 6, W.H.S., may be permitted to expand, subject to standard conditions of development approval.
- 4.14.2.2.4 The alignment of a North-South Higher Order Transportation Corridor and a related Bram West Parkway facility shall be determined by an Environmental Assessment Study or by a process satisfactory to the municipal stakeholders and the Province of Ontario. However, the Bram West Secondary Plan Review can continue in accordance with previous Council direction prior to the determination of the preferred alignment of the a North-South Transportation Corridor and Bram West Parkway facilities, provided that any official plan amendment adopted as a result of the planning process continues to identify and protect all feasible potential alignments in Chapter 40(a) and Chapter 40(b) of the Bram West Secondary Plan. It is Council's intent to assess alternative alignments and to enter into discussions with the Province and other jurisdictions to protect for and subsequently establish the necessary portions of these corridors within the City of Brampton.
- 4.14.2.2.5 Prior to the release of lands for development within the designated Corridor Protection Area in accordance with the City's Growth Management and Development Approval Programs, jurisdictional

Special Study Areas, Corridor Protection Areas & Special Land Use Policy Areas





Appealed to the OMB (Ivy Manor/Destonia, Lorwood Holdings, Maple Lodge Farms, 121949 Ontario Inc., North West Brampton Landowners Group)

Appealed to the OMB (North West Brampton Landowners Group)

Special Study Areas, Corridor Protection Areas & Special Land Use Policy Areas

City of Brampton Official Plan 2006 September 2020 Consolidation matters and financing mechanisms related to appropriate North-South Transportation Corridor and Bram West Parkway facilities must have been addressed to the satisfaction of City Council.

4.14.2.2.6 Council recognizes that the determination of an alignment for the North-South Higher Order Transportation Corridor and the related Bram West Parkway facility in accordance with Section 4.14.2.2.2 of this Plan must proceed in a timely fashion. Accordingly, it is intended that the lands subsequent to the confirmation of need by a Halton-Peel Transportation Network Study Area designation will be released for development as expeditiously as possible in accordance with the City's Growth Management and Development Approvals Program.

4.14.2.2.7 Prior to any development within this Corridor Protection Area or any abutting area (including Secondary Plan Areas 51, 52 and 53), but excluding the lands east of Heritage Road in the Bram West Secondary Plan, the City must be satisfied that the alignment, Environmental Assessment, property and capital budgeting for a "North South Transportation Corridor" has been completed and approved.

## 4.14.2.3 Corridor Protection Area- Highway 427 and Arterial Network

- 4.14.2.3.1 The "Corridor Protection Area" labelled Highway 427 and Arterial Network on Schedules "A", "B" and "B1" located in the northeast corner of Brampton, east of Clarkway Drive, indicates an area that is being protected for the accommodation of the arterial road network and high order transportation facilities required within this area of Brampton and in the adjacent areas of Vaughan and Caledon and to support the extension of Highway 427.
- 4.14.2.3.2 Detailed secondary planning, block planning or development reviews shall not be completed in this Highway 427 and Arterial Network Corridor Protection Area until the City, in consultation with its study partners, has determined that the Highway 50/Highyway 427 Area Arterial Network Study has progressed sufficiently to determine what high order transportation facilities, arterial roads or links and related corridors are needed within this area.
- 4.14.2.3.3 The optimum ultimate network requirements within this Corridor Protection Area will be primarily determined by the Highway 50/Highyway 427 Area Arterial Network Study being jointly undertaken by Brampton, Caledon and Peel Region, although the Province's Highway 427 Extension Environmental Assessment Study and an individual Environmental Assessment Study being undertaken by York Region to address future arterial network needs in Western Vaughan are expected to be undertaken concurrently with the former study and to be of significant assistance in that determination.





Notwithstanding the overall extent of the Highway 427 and Arterial Network Corridor Protection Area on Schedules "A", "B" and "B1" and the referenced study process to determine the overall road network requirement within this area, the City reserves the right, in consultation with its study partners, to narrow the areas subject to this protection when these studies or other appropriate studies have determined that it is no longer necessary or reasonable to protect the overall area. Changes to the extent of the Highway 427 and Arterial Network Corridor Protection Area shall be implemented by means of an amendment to this Plan.

Appealed to the OMB (North West Brampton Landowners Group)

## 4.14.3 Special Land Use Policy Areas

The Special Land Use Policy Area designation shown on Schedule "A" and identified by numbers include the former "Amendment Sites" which represent areas/sites which the City shall permit specific provisions that are exceptions to the general intent and purpose of the land use designation that they fall within. Most of these Special Land Use Policy Areas are found on lands within the former "Agricultural" designation. These provisions are historic and it is not intended that they be treated as precedents for further exceptions. Other Special Land Use Policy Areas are intended for primarily residential uses subject to further studies or particular policies and guidelines for the area.

Notwithstanding the site specific provisions, other applicable policies of this Plan will continue to apply to the Special Land Use Policy Areas. The location and details of the Special Land Use Policy Areas are set out below.

### 4.14.3.1 Special Land Use Policy Area 1

(Part of the East half of Lot 10, Concession 5, W.H.S.)

## **Policy**

4.14.3.1.1 The property is designated Business Corridor and shall only be used for gas bar and convenience store purposes.

## 4.14.3.2 Special Land use Policy Area 2

(Part of the West half of Lot 11, Concession 6, W.H.S.)

## **Policies**

- 4.14.3.2.1 The property is designated Business Corridor and may be used for agricultural purposes, including greenhouses, a dining room restaurant, a licensed lounge and a specialty retail store.
- 4.14.3.2.2 The retail store should be limited to a specialty operation involving the selling of home baked goods and specialty food items, preserves, local produce, plants, handcrafted products and antiques.

Special Study Areas, Corridor Protection Areas & Special Land Use Policy Areas







## 4.14.3.3 Special Land Use Policy Area 3

(Part of the East Half of Lot 10, Concession 6, W.H.S.)

### **Policies**

- 4.14.3.3.1 The property is designated Industrial and shall be permitted to be used for a precision instruments manufacturing and assembly plant.
- 4.14.3.3.2 The following general development criteria shall apply:
  - The intended industrial use will be one of low density and low intensity with a minimum coverage of the site by buildings, structures, parking and service areas;
  - (ii) Existing healthy trees are to be retained wherever possible;
  - (iii) The banks of the Credit River valley corridor are to be retained in an undisturbed state and no building or structure, excepting fences and bank/slope remedial measures, shall be located in flood vulnerable areas or within 300 feet (91.44 metres) of the crest of the slope of the valley corridor;
  - (iv) The buildings to be erected on the site shall be as unobtrusive as possible;
  - (v) The principal building shall be located as far as possible from existing road allowances that existing major topographic conditions and tree conditions permit without compromising parts (ii) and (iii) above;
  - (vi) The owner shall be responsible for the provision of an adequate, potable water supply and sanitary waste disposal facilities; and,
  - (vii) The lands not covered by structures, including roads and parking areas, shall be maintained in an attractive, natural state or may be used for basic agricultural purposes (i.e. excluding structures, other than fences, which are ancillary to the agricultural use.)
- 4.14.3.3.3 The trees that are to be retained on the site, as per site development agreement, shall be protected against damage during the construction phase, including final lot grading.
- 4.14.3.3.4 Access to Bovaird Drive shall be restricted to one location acceptable to the Ministry of Transportation of Ontario.

Special Study Areas, Corridor Protection Areas & Special Land Use Policy Areas





## 4.14.3.4 Special Land Use Policy Area 4

(Part of the East Half of Lot 11, Concession 5, W.H.S.)

### **Policies**

- 4.14.3.4.1 The land is designated Industrial and may be used for industrial and retail purposes subject to the following conditions:
  - (i) The uses shall be located within an existing building, and the uses shall be restricted to the manufacturing and processing of farmrelated products, such as the packaging and warehousing of peat moss, potting soil, bird food, grain, animal feed, seed fertilizer, manufacture of containers for plant propagation, the retail sale of farm-grown produced goods, and retail sale of used and antique articles from stalls in the form of a market within a limited floor area;
  - (ii) The uses permitted shall be of a dry type, not using or requiring any water for cooling, manufacturing, processing or equipment washing, with use of water primarily to serve the domestic needs of employees and customers; and,
  - (iii) The use of the lands for manufacturing and processing of farmrelated products and for retail sales shall have due regard for abutting residences by:
    - a) The regulation of the number of storeys and siting of the building to minimize shadowing and visual intrusion; and,
    - b) The requiring of illumination of parking, loading and ancillary areas to be directed away from the abutting residences.

## 4.14.3.5 Special Land Use Policy Area 5

(Concession 4, W.H.S., Part of Lot 14)

The property may only be used for the purposes of agriculture and private recreation. A private recreation area shall include recreation facilities and accessory uses which are available to private club members and their guests. See Section 4.16.5 for detailed policies.

Special Study Areas, Corridor Protection Areas & Special Land Use Policy Areas





OP2006-058 removes Section 4.14.3.8

Special Study Areas, Corridor Protection Areas & Special Land Use Policy Areas

City of Brampton Official Plan 2006 September 2020 Consolidation

## 4.14.3.6 Special Land Use Policy Area 6

(Part of the East Half of Lots 13 and 14, Concession 1, EHS) (Comprising Parts 2, 4 and 5 on plan 43R-14219 and totalling 0.679 hectares)

## **Policy**

4.14.3.6.1 The property is designated "Open Space" and shall be used for a "Place of Worship" and an associated "Community Centre".

## 4.14.3.7 Special Land Use Policy Area 7

(Part of the East Half of Lot 13, Concession 4, W.H.S.)

The property may be used for a fire station. See Section 4.16.5 for detailed policies.

## 4.14.3.8 Special Land Use Policy Area 9: Mount Pleasant

The Special Land Use Policy Area at Mount Pleasant junction identifies a key transit node that has significant potential for and forms in association with retail and office uses.

## **Policies**

4.14.3.8.1 The City shall further assess the potential of areas around the Mount Pleasant GO Station for a mix of housing forms and densities and aggregations of office and retail uses as set out in the Fletchers Meadow Secondary Plan, in conjunction with an additional review to be undertaken during the preparation of the secondary plan for the abutting area to the south (Secondary Plan Area 45).

### 4.14.3.9 Special Land Use Policy Area 10: Clark Boulevard / West Drive

The Special Land Use Policy Area in the vicinity of Clark Boulevard and West Drive identifies an area with long term potential for high density residential development.

### **Policies**

4.14.3.9.1 Notwithstanding the Residential designation of those lands within the Special Land Use Policy Area designation on Schedule "A" of this Plan, within the vicinity of Clark Boulevard and West Drive, only industrial uses will be permitted until such time as the predominant existing uses have been relocated or are proposed to be relocated or to cease operations.





4.14.3.9.2 At such time as the predominant existing industrial users have indicated their intention to relocate or cease operations, the City shall consider an amendment to this Plan, subject to appropriate studies, to provide for the transition of this site to an appropriate mix of higher order uses.

## 4.14.3.10 Special Land Use Policy Area 11: Castlemore Road/The Gore Road

The Special Land Use Policy Area on the north side of Castlemore Road, west of The Gore Road identifies an area that may develop with a place of worship, subject to the following policy

## **Policies**

4.14.3.10.1 A portion of the lands located north of Castlemore Road and west of The Gore Road may develop for the purposes of a place of worship, without any further amendment to this Plan, provided supporting documentation, such as a noise study, traffic study, design brief, and all requisite approvals are obtained to the satisfaction of Council. This place of worship designation will be permitted for a period of 5 years from the date of the final approval of this amendment. After such time the place of worship designation will be removed from this site.

## 4.14.3.11 Special Land Use Policy Area 12: North Side Highway 7, West of Mississauga Road

(Part of East Half of Lot 11, Concession 5, West of Hurontario Street (WHS))

## Policies

4.14.3.11.1 The property designation "Agricultural" and identified as number "12" on Schedule "A" may be used as a "Place of Worship".

OP 2006-015 January 2009

OP 93-252

Special Study Areas, Corridor Protection Areas & Special Land Use Policy Areas







OP2006-091

OMB Decision March 15, 2013 PL080248

OP2006-142

OP2006-129 Section 4.14.3.15

Special Study Areas, Corridor Protection Areas & Special Land Use Policy Areas

City of Brampton Official Plan 2006 September 2020 Consolidation

## 4.14.3.12 Residential – Special Land Use Policy Area 13: North side of Castlemore Road, east of McVean Drive

(Part of West Half of Lot 11, Concession 9 N.D.)

### **Policies**

4.14.3.12.1

The lands shall be used for a health care facility for the Erinoak Kids Centre for Treatment and Development. The primary location of the building shall be situated along the frontage of Castlemore Road and setback away from McVean Drive to address the Erinoak Kids therapeutic and service delivery needs to locate the building closer to the Salt Creek valley lands. The purpose of locating the building close to the open space and valley lands is to create a peaceful setting for children while they are undergoing treatment.

## 4.14.3.14 Special Land Use Policy Area 14

(Lands located at the north-east corner of Queen Street and McVean Drive)

### **Policies**

4.14.3.14.1

The property located at the north-east corner of Queen Street and McVean Drive designated "Business Corridor" is permitted to include an office/residential development, as the requirements of the employment land conversion policies have been satisfied. The development shall provide a minimum Gross Floor Area of 17,000 square metres (182,986 square feet) of retail, office and hotel uses.

## 4.14.3.15 Special Land Use Policy Area 15: Queen Street East and Palleschi Drive

Lands designated Office within Special Land Use Policy Area 15 may be permitted to include a residential component as part of a mixed-use development. The office component of the mixed-use development shall have a minimum gross floor area of 9,500 square metres (102, 258 square feet).

Lands designated Residential within Special Land Use Policy Area 15 shall be developed for a range of medium/high and medium density residential uses.

Buildings located at the intersections of Queen Street East and Palleschi Drive shall have a minimum height of three storeys, and shall be sited and oriented to address the intersection with a built form that is pedestrian friendly and easily accessible. A superior form of architectural design and detail, in addition to site design,





landscaping and buffer treatment will be required to establish a well-structured focal point.

The implementing Zoning By-law for Special Land Use Policy Area 15 shall permit 70% of the residential units to be developed without a holding provision. Release of the remaining 30% of the residential units for development shall be subject to the following conditions:

- i) A building permit being issued for an industrial use for lands located to the west of Palleschi Drive and fronting Queen Street East prior to releasing 10% of the remaining building permits for residential units within a plan of subdivision, and;
- ii) A building permit being issued for an office use for lands fronting Queen Street East within the Office designation, prior to releasing the final 20% of the building permits for residential units within a plan of subdivision.

#### 4.14.3.16 Shoppers World

Lands at 499 Main Street South, known as Shoppers World Brampton, are designated as a Regional Commercial Centre and are located within the Gateway Mobility Hub designation shown on Schedule "1" of the Official Plan.

As set out in Section 3.2.5 of the Official Plan, the long term redevelopment of lands within the Hurontario- Steeles Gateway Mobility Hub is intended to be at increased density, height and massing, in recognition of the proximity to existing and planned higher order transit.

Continued enhancement and investment in the Shoppers World Brampton Regional Commercial Centre is important to the City's economy and retail hierarchy. The long term planning vision for the site is that it attracts intensified forms of development that includes higher order, mixed-uses consistent with the Gateway Mobility Hub policies of this Plan.

OMB Decision February 5, 2015 PL120151

4.14.3.16.1

In recognition of the need to stage the transition of the site from the existing low rise built form to the more intense form of development envisioned over the long term by the Official Plan, interim development consisting of expansions and renovations to existing buildings and the construction of new buildings that are consistent with the existing scale and built form shall be permitted. This policy shall be implemented in the Secondary Plan and Zoning By-Law.

Special Study Areas, Corridor Protection Areas & Special Land Use Policy Areas





OMB Decision February 16, 2017 PL140817 PL150527 PL150258

### Special Study Areas, Corridor Protection Areas & Special Land Use Policy Areas

City of Brampton Official Plan 2006 September 2020 Consolidation

### 4.14.3.16 Special Land Use Policy Area 16: South-east Corner of Biscayne Crescent and Clipper Court

The property is designated "Industrial" and may be used for industrial purposes and accessory uses, namely, a banquet hall and a dining room restaurant, subject to the following condition: (i) A commercial school is permitted only within an office, banquet hall and dining room restaurant facility. A dormitory is only permitted in conjunction with a commercial school.

### 4.14.3.17 Special Land Use Policy Area 17: Northwest Quadrant of Mississauga Road and Bovaird Drive

#### **Policies**

- 4.14.3.17.1 An application has been submitted to the City of Brampton to permit a Regional Retail mixed use development. The application included Master Plans, which showed the conceptual progression of development on the subject lands as follows:
  - Phase 1 (initial development) containing: an enclosed Regional Retail centre encompassing over one million square feet of retail and service commercial space; and Promenade street retail space to complement the enclosed Regional Retail centre in excess of 140,000 square feet of retail and service commercial space;
  - Phase 1B (office development) containing: individual pads as an interim use of approximately 90,000 square feet of retail and service commercial space; and office development of approximately 300,000 square feet of space; and
  - Phase 2 (full build-out) containing: a hotel with approximately 350 rooms; and medium and high density residential development of approximately 2,000 units. ("the Proposal")

The subject lands are strategically located adjacent to the Mount Pleasant Mobility Hub. The proposed development of the subject lands shall incorporate the principles of transit oriented development and includes a significant employment component.

To allow the consideration of an Official Plan Amendment for the Proposal within the context of the Mount Pleasant Secondary Plan area, the subject lands have been

added to the Mount Pleasant Secondary Plan area (Area 51), and shall be subject to the following policy framework to ensure that all appropriate matters are considered in the context of the processing of a further Official Plan Amendment.



Designation of the subject lands as a Special Land Use Policy Area does not approve the proposed land uses described earlier in this policy.

- 4.14.3.17.2 A further Official Plan Amendment is required to permit the Proposal on the subject lands.
- 4.14.3.17.3 Prior to adopting a further amendment to this Plan to permit the Proposal on the subject lands, the following criteria/requirements shall be demonstrated to the satisfaction of the City of Brampton:
  - (i) That the Proposal will be integrated into the City and Region's transit oriented strategic objectives, and that there is sufficient transportation capacity in the existing and approved transit and road network as set out in this Plan including the Mount Pleasant Secondary Plan to facilitate any phase of the Proposal prior to the completion of the North-South Transportation Corridor (now referred to as the GTA West Corridor);
  - (ii) That the Proposal is planned and designed in accordance with the principles of a transit oriented development, including connections to the Mount Pleasant Mobility Hub. Such connections should include the potential extension of Lagerfeld Drive (formerly Station Road) if an approved Environmental Assessment recommends an alignment crossing Huttonville Creek to connect to Mississauga Road. The Proposal will also be planned and designed to include superior urban design and built form that integrates with the overall planning for the balance of the lands west of Mississauga Road, including the lands at the northwest intersection of Mississauga Road and Bovaird Drive West that are not part of the subject lands or within the Special Land Use Policy Area 17;
  - (iii) That the Proposal described in subsection 4.13.3.17.1 will have no undue impact on:
    - (I) the planned retail function of the Central Area, as prescribed in this Plan and in particular the Bramalea City Centre;
    - (II) the City's retail structure/hierarchy, as prescribed in this Plan; and
    - (III) the achievement of future planned retail development within the Mount Pleasant Secondary Plan area, surrounding secondary plan areas and the Central Area;

Special Study Areas, Corridor Protection Areas & Special Land Use Policy Areas



- (iv) That the required infrastructure will be available to support each phase of the Proposal;
- (v) That the Proposal can provide for the protection of property to facilitate the planning and development of the North-South Transportation Corridor;
- (vi) That sufficient rationale is provided to satisfactorily demonstrate appropriateness for the removal of the shale protection policy as it applies to the subject lands in advance of the 2016 horizon year set out by Section 4.15.4 of this Plan;
  - (vii) That detailed environmental studies include environmental information, analysis and implementation measures as appropriate, to protect natural heritage features and associated ecological functions and linkages of West Huttonville Creek;
  - (viii) That detailed servicing studies address storm water management and servicing capacity in advance or phased in conjunction with the completion of a subwatershed study for the lands west of Mississauga Road;
  - (ix) That the requirements of access, servicing and land use organization for build-out of the Proposal and adjacent lands shall be identified prior to the approval of the first phase of development; and
  - (x) That cost sharing obligations be satisfied by the applicant (or its successors) in relation to Secondary Plan Areas 51, 52 and 53.
- 4.14.3.17.4 The applicable studies set out in Sections 4.15 and 5.31 shall be completed to the satisfaction of the City.
- 4.14.3.17.5 The Market Impact/Planned Function Study will be subject to a peer review by a qualified retail market analyst, with the cost borne by the applicant.
- 4.14.3.17.6 A further amendment to this Plan to permit the Proposal will include policies implementing any recommendations arising from the evaluation of the application described in subsection 4.14.3.17.1 including:
  - (i) the extent to which any elements of the Master Plans as referred to in Section 4.14.3.17.1 need to be implemented in the OPA;

Special Study Areas, Corridor Protection Areas & Special Land Use Policy Areas



- any required phasing indicating how the development (ii)proceeds from onset to ultimate build-out, with consideration for land use, gross floor area, market impact, servicing, and transportation; and
- policies requiring the development be planned and designed (iii)in accordance with the principles of transit oriented development with a significant pedestrian oriented element and not in a power centre format. A power centre format contains all of the following elements:
  - a) an open air format;
  - b) provides larger format stores with a limited number of smaller stores;
  - c) on-site parking lots provided in front of all stores; and
  - d) development on a single level.
- 4.14.3.17.7 All population and employment numbers arising development on the subject lands shall continue to be allocated to the Huttonville North Secondary Plan (Area 52) and Mount Pleasant West (Area 53).
- 4.14.3.18 Special Land Use Policy Area 18: Northwest Quadrant of Mississauga Road and Bovaird Drive West
- 4.14.3.18.1 The Subject Property is designated North West Brampton Urban Development Area and Corridor Protection Area and shall be subject to the planning process set out in Section 4.15 of this Plan.

Policy 4.15 of this Plan does not permit development within the North West Brampton Urban Development Area until a series of planning stages have occurred, including amongst others, the adoption of a Secondary Plan. To allow the consideration of the Planning Act approvals for the Subject Property within the context of the Mount Pleasant Secondary Plan, without any determination as to whether such proposal represents good planning, the Subject Property has been added to the Mount Pleasant Secondary Plan (Area 51), and made subject to the policy framework set out below to ensure that all appropriate matters are considered in the processing of any application that might permit the development of the Subject Property.

A further Official Plan Amendment is required to designate the 4.14.3.18.2 land uses which will be permitted within Special Land Use Policy Area 18, within the context of the proposal for Special Land Use Policy Area 17.

OMB Decision February 16, 2017 PL140817 PL150527 PL150258

Special Study Areas, **Corridor Protection** Areas & Special Land **Use Policy Areas** 







- 4.14.3.18.3 Prior to adopting an amendment to this Plan required to designate land use and/or permit development within Special Land Use Policy Area 18, the following criteria/requirements shall be completed and/or demonstrated to the satisfaction of the City of Brampton:
  - That the planning for Special Land Use Policy Area 18 provide for the protection of property to facilitate the planning and development (including interchanges) of the North-South Transportation Corridor;
  - ii) That the planning for Special Land Use Policy Area 18 shall ensure integration with the City and Region's strategic transit and active transportation objectives, and that there is sufficient transportation capacity in the existing and planned transit and transportation network as set out on Schedules "B" and "C" of this Plan and the Mount Pleasant Secondary Plan (Area 51) to facilitate the build-out of Special Land Use Policy Area 18 prior to the completion of the North-South Transportation Corridor (now referred to as the GTA West Corridor);
  - iii) That Special Land Use Policy Area 18 is planned and designed in accordance with the principles of a transit oriented development, including potential connections to the Mount Pleasant Mobility Hub and to the lands located west of Mississauga Road. The proposed development shall be planned and designed to include superior urban design and built form that integrates with the overall planning for the balance of the lands west of Mississauga Road and including Special Land Use Policy Area 17.
  - iv) That the required infrastructure will be available to support the development of Special Land Use Policy Area 18;
  - v) That the requirements of access, servicing, land use organization and phasing for the development of Special Land Use Policy Area 18 will be identified as part of a required Tertiary Plan and a Growth Management Staging & Sequencing Report to the satisfaction of the City of Brampton;
  - vi) That sufficient rationale is provided to satisfactorily demonstrate appropriateness for the removal of the shale protection policy as it applies to the Subject Property, in advance of the 2016 horizon year set out by Policy 4.15.4 of this Plan;

Special Study Areas, Corridor Protection Areas & Special Land Use Policy Areas





- vii) That cost sharing obligations be satisfied by the applicant(s) (or its successors) in relation to Secondary Plan Areas 51, 52 and 53;
- viii) A Tertiary Plan, Site Plan and/or Draft Plans of Subdivision, as may be required, to the satisfaction of the City of Brampton, indicating, as appropriate, general land use designations, the relationship of major structures, street orientation, architectural themes, landscaping, and access;
  - ix) A Growth Management Staging & Sequencing Report for the Subject Property:
    - (A) indicating how the lands will be built-out, with consideration for land use, servicing, transportation, population and employment projections, density, and other growth management considerations;
    - (B) demonstrating transit supportive development, active transportation, and design features, including pedestrian linkages in the interim and ultimate development scenarios; and,
    - (C) demonstrating how the development conforms with the approved population, employment, and density targets, as well as the intent of the growth management policies of this Plan, with respect to the Huttonville North Secondary Plan (Area 52) and Mount Pleasant West Secondary Plan (Area 53), to the satisfaction of the City of Brampton;
  - x) A Planning Justification Report:
    - (A) demonstrating conformity with the criteria required under Policy 4.14.3.18.3 of this Plan;
    - (B) demonstrating that development within Special Land Use Policy Area 18 will not result in adverse impact on planned development in the Mount Pleasant Secondary Plan (Area 51), and surrounding Secondary Plan Areas; and,
    - (C) identifying the Official Plan Amendments that would be required to permit the development of Special Land Use Policy Area 18 in accordance with Policy 4.14.3.18.2, and applicable criteria.
  - xi) A Transportation Study:

Special Study Areas, Corridor Protection Areas & Special Land Use Policy Areas



- (A) demonstrating that adequate road infrastructure is available to service Special Land Use Policy Area 18, and if there is not adequate service, identifying improvements to existing infrastructure, in order to facilitate development, and;
- (B) demonstrating inter-relationships with the existing Mount Pleasant GO Station, including Lagerfeld Drive, and how the improvements will be consistent with the City's Transportation and Transit Master Plan.
- xii) An Environmental Implementation Report.
- xiii) A Market Impact and/or Planned Function Study in support of the proposed land uses within Special Land Policy Area 18, if required;
- xiv) A Functional Servicing Report, demonstrating that storm water management and adequate municipal servicing is available to service Special Land Use Policy Area 18;
- xv) A Subwatershed Study, identifying the impact or potential impact on water quality and quantity for the affected subwatershed(s), subject to the approval of the appropriate agencies; and
- xvi) Additional plans, reports, and studies as required in accordance with Policy 5.31.3 of this Plan, and in particular:
  - (A) Grading and Drainage Plan;
  - (B) Sediment / Erosion Control Plan;
  - (C) Tree Inventory and Preservation Study; and
  - (D) Hydrogeological Report;
- 4.14.3.18.4 The implementing Zoning By-Law for Special Land Use Policy Area 18 will:
  - (i) Require that the issuance of a Building Permit for the development of Special Land Use Policy Area 18 shall not occur prior to the earlier of either:
    - (A) A building permit for a commercial use being issued within Phase 1 of Special Land Use Policy Area 17; or,
    - (B) That the Huttonville North Secondary Plan (Area 52) and/or Mount Pleasant West Secondary Plan (Area 53), on lands adjacent to Special Policy Area 18, be approved and in force in whole or in part.

Special Study Areas, Corridor Protection Areas & Special Land Use Policy Areas



4.14.3.18.5

All population and jobs associated with the development of Special Land Use Policy Area 18 shall continue to be allocated to the Huttonville North Secondary Plan (Area 52) and Mount Pleasant West Secondary Plan (Area 53).

#### 4.14.3.19 Special Land Use Policy Area 19: North-east Corner of Queen Street East and The Gore Road

To ensure that employment targets are achieved for the subject lands, provisions will be included in the implementing Secondary Plan Amendment and Zoning By-law for Special Land Use Policy Area 19 to ensure that higher order, higher density employment uses will be located within the Office designation. The Office designation shall have a minimum area of three hectares (7.5 acres) and shall be developed to accommodate a minimum of 860 office jobs.

Complementary commercial and business support uses will be permitted within the Office designation, but will be restricted to a maximum percentage of floor space within the office buildings in accordance with the provisions of the implementing Zoning Bylaw, and shall not count towards the employment target of 860 jobs.

Buildings at the intersections fronting The Gore Road shall provide a focus for intensification, and shall be sited and oriented to address the intersection and contribute to the establishment of a well-structured focal point. A superior form of architectural design and detail in addition to site design, landscaping and buffer treatment will be required to recognize, establish and reinforce their focal significance.

Buildings fronting Queen Street East and The Gore Road shall have a minimum height of three storeys, with a built form that is pedestrian friendly and easily accessible.

A high-density mixed use block shall be located fronting The Gore Road and north of the Office designation, to form a transition between the employment uses along Queen Street East, and residential uses to the north and east. The block shall be developed as a mixed-use development that may include a full range of offices, retail and service activities, institutional uses, and multiple residential uses.

The balance of the residential uses at the southeast quadrant of The Gore and Focal Roads shall be developed with a range of OP2006-130 Section 4.14.3.19

Special Study Areas, **Corridor Protection** Areas & Special Land **Use Policy Areas** 



OP2006-133 Section 4.14.3.20

OMB Decision September 26, 2019 PL171426 Special Land Use Policy Area 21 Refer to Section 4.2.1.19

Special Study Areas, Corridor Protection Areas & Special Land Use Policy Areas

City of Brampton Official Plan 2006 September 2020 Consolidation housing types that fall within the medium density residential category of the Official Plan.

The implementing Zoning By-law shall contain a Holding (H) provision to ensure that building permits for residential uses not fronting The Gore Road or Fogal Road do not precede the issuance of the first building permit within the Office designation as shown on Schedule A.

### 4.14.3.20 Special Land Use Policy Area 20: 69 Bramalea Road

- i) Lands designated Special Land Use Policy Area 20 shall be developed as a mixed-use apartment building that includes retail and residential uses.
- ii) To ensure that employment targets are achieved for the subject lands, provisions will be included in the implementing Official Plan Amendment and Zoning By-law to require that a minimum gross floor area of retail uses are provided in the building. The appropriate amount of retail floor space will be determined as part of the development review process.
- iii) The building shall be sited and oriented to provide an appropriate interface with the adjacent industrial area. The proposal shall provide the necessary mitigation measures both on and off-site to ensure that existing adjacent industrial uses are able to continue and/or expand their existing operations.
- iv) Prior to the adoption of the implementing zoning by-law, the applicant shall demonstrate that the proposal meets noise and air quality standards for the residential portion of the development, in accordance with Section 4.6 of the Official Plan.
- v) A Heritage Impact Assessment shall be submitted as part of the next stages of planning approvals.
- vi) Recreational and related amenities shall be provided on-site to meet the requirements of future resident. These requirements shall be determined through the next stages of planning approvals.





### 4.15 NORTH WEST BRAMPTON URBAN DEVELOPMENT AREA

The City has undertaken growth and land demand studies and has concluded that to accommodate population and employment forecasts to 2031, it will be necessary to expand the urban boundaries set out in the Brampton and Regional Official Plans.

Provincial growth forecasts expect 3.7 million additional people and 1.8 million jobs to be created in the Greater Golden Horseshoe by 2031.

North West Brampton is immediately adjacent to the Official Plan Urban Boundary with new development abutting this boundary and City and Regional services can be extended into the expansion area. It is therefore in the long term public interest to expand the urban boundary of the Official Plan to include all of North West Brampton in order to provide certainty regarding areas intended for future growth in the municipality.

The North West Brampton Urban Development Area is planned to be a compact, complete and connected community. This Area will also provide opportunities for mixed-use development including a range of housing types, and densities as well as employment lands.

The North West Brampton Urban Development Area is intended to contain:

- (i) a residential community with a mix of housing types and densities to be determined through future amendments to the Official Plan, Secondary Plans and Block Plans; and,
- (ii) strategically located employment lands positioned adjacent to future transportation and transit infrastructure.

Development in North West Brampton will be structured around natural heritage systems, Greenbelt lands, transportation and transit corridors and existing built up areas.

The polices of the Growth Plan apply to the North West Brampton Urban Development Area subject to O. Reg. 311/06 as amended by O. Reg. 324/06. It is the policy of City Council to ensure that the applicable requirements of the Growth Plan are met in the planning and development of North West Brampton.

North West Brampton will be planned in such a manner to encourage the development of complete communities. Complete communities will be well-designed, offer a variety of transportation choices, contain a mix of housing for people in all stages of life, offer a range of employment opportunities, and provide shopping and community services that meets the needs of residents and businesses.

North West Brampton Urban Development



Urban development adjacent to the Greenbelt Area will support and enhance the natural characteristics of the Greenbelt Area as set out in the Greenbelt Plan.

#### **Policies**

4.15.1 In order for the full development of North West Brampton to occur, the future North-South Transportation Corridor must be planned, designed and constructed as a higher order transportation facility in accordance with an approved EA study process. Prior to this occurring, a limited amount of North West Brampton can develop assuming a major arterial road(s) is extended to properly service North Brampton.

Future transportation studies, including an Environmental Assessment, may evaluate the option of releasing a greater proportion of North West Brampton development on the assumption that development in other areas as well as West Brampton could be limited in advance of the clear commitment to a North-South Higher Order Transportation Corridor.

The amount of North West Brampton development to be released without the future North-South Transportation Corridor in place will be determined prior to the establishment of general land use designations in the Official Plan. Transportation Demand Management strategies will be developed and implemented in areas of North West Brampton to encourage a balanced transportation system.

In order for the full development of North West Brampton to occur, transit systems must be planned to provide appropriate levels of service for those residing or working in the City, including North West Brampton.

- 4.15.2 Prior to development occuring within the North West Brampton Urban Development Area, the following six stages of planning approvals must be realized:
  - (i) Stage 1 There are three subwatershed studies required to be completed for North West Brampton. These are: Fletcher's Creek, Huttonville Creek and Main Credit River. Fletcher's Creek and Huttonville subwatershed studies cover the area referred to as the Mount Pleasant Secondary Plan Area (Area 51). The Main Credit River subwatershed study and part of Huttonville subwatershed study are located west of the Mount Pleasant Secondary Plan Area (Area 51) and cover the balance of North West Brampton.

A terrestrial landscape scale analysis of all three subwatersheds as well as full subwatershed studies for Fletchers and Huttonville creeks (that incorporate 5 years of Effectiveness Monitoring results) must be completed to the satisfaction of CVC and the City of Brampton before a natural heritage system can be defined. The Terms of Reference and resulting workplans for the subwatershed





studies and the terrestrial landscape scale analysis must be completed to the satisfaction of CVC and the City of Brampton.

The subwatershed studies may be commenced prior to the completion of five years of effectiveness monitoring, but subject to an approved terms of reference and resulting workplan to the satisfaction of the City of Brampton and CVC. Subwatershed studies may be commenced but not completed until five years of effectiveness monitoring are incorporated.

- (ii) Stage 2 the establishment of general land use designations in the Official Plan once a Natural Heritage System for North West Brampton has been determined through approved subwatershed studies;
- (iii) Stage 3 the adoption of a secondary plan containing environmental protection strategies based on approved subwatershed studies;
- (iv) Stage 4 an Environmental Implementation Report completed for each block plan area to the satisfaction of the CVC and the City of Brampton;
- (v) Stage 5 the adoption of a block plan for a defined sub-area of a secondary plan in accordance with the growth management and block planning policies of the Official Plan; and,
- (vi) Stage 6 all other related growth management considerations that have been satisfied.
- 4.15.3 The environmental planning process for North West Brampton shall be undertaken in accordance with Section 4.15.2 of this Plan and the flowchart entitled "Timeline-Environmental and Planning Studies for North West Brampton" attached to the end of this section. The flowchart can be modified through City Council approval to the satisfaction of Credit Valley Conservation, but without a formal amendment to this Plan.
- 4.15.4 The North West Brampton Policy Area (NWBPA) designation on Schedule "F" of this Plan implements the High Potential Mineral Aggregate Resource Area (HPMARA) identified on Schedule "C" of the Regional Official Plan. The purpose of the North West Brampton Policy Area (NWBPA) is to provide for the protection and potential use of shale under the following policy structure, while recognizing that the long term use of these lands will be for urban purposes. It is the intent of this Plan that no amendment to the areal extent of the NWBPA or to the associated policy framework may be made for at least 10 years from the date of approval of this policy. Following the expiry of the 10 year time period, the Region of Peel in consultation with the Province and the City of

North West Brampton Urban Development

Area



Brampton shall undertake a review of the NWBPA as set out in Section 5.3.4 of the Regional Official Plan, or earlier if it is initiated by the Province. Notwithstanding the above referenced 10 year time frame, if the Region receives a written request for an earlier review from the Province through MMAH in consultation with other ministries, Regional Council may determine that this review and any associated amendments may occur sooner.

- 4.15.4.1 Notwithstanding Section 4.15.2 of this Plan, within the NWBPA, extraction of shale shall be permitted to occur without an amendment to this Plan, subject to the property being zoned for mineral extraction in the City's zoning by-law and the issuance of a Licence under the *Aggregate Resources Act*.
- 4.15.4.2 In conjunction with the Provincial and Regional regulations, the City shall regulate a shale extraction operation and accessory uses to ensure that environmental and community impacts are minimized, consistent with the standards laid down in pertinent legislation and municipal regulations.
- 4.15.4.3 The City shall support the undertaking of environmental impact and hydro-geological studies in accordance with provincial legislation and policies of the Region of Peel and Credit Valley Conservation to ensure that significant features or ecological functions, surface and ground water resources are protected from the adverse effects of mineral extraction.
- 4.15.4.4 It is the policy of the City that the design of the extraction, operation and rehabilitation of any shale extraction operation shall not preclude the long term use of these lands for urban purposes and shall not preclude the subsequent urbanization of the site and surrounding area.
- 4.15.4.5 The City shall require that any shale extraction operation be subject to the requirements of Section 4.1.2.1.1 of this Plan.
- 4.15.4.6 A warning clause shall be required, as a condition of development approval, for all residential plans of subdivision located within 500 meters of the NWBPA, as identified on Schedule "F" of the Brampton Official Plan. The warning clause shall address the potential for impacts on the use and enjoyment of the subject property due to the possible interim use of lands in the NWBPA for shale extraction. Any development proposed in such areas shall be appropriately planned and designed to recognize the potential of a shale extraction operation within the NWBPA.
- 4.15.4.7 Urban development within the NWBPA may only occur after the City of Brampton adopts an amendment(s) to establish general urban land use designations in the City of Brampton Official Plan.





No such amendment(s) may be passed until all the requirements of Section 5.3.4 of the Regional Official Plan have been satisfied. However, the City may finalize and endorse background studies as the basis for such amendments.

- 4.15.4.8 Any amendment proposing to establish general urban land use designations will be supported by one or more of the following studies:
  - 1. Planning Justification;
  - 2. Staging and Sequencing;
  - 3. Functional Servicing;
  - 4. Transportation; and,
  - 5. Community Design.
- 4.15.4.9 Staging and sequencing strategies required in association with Section 4.15.4.6 of this Plan for lands outside of the High Potential Mineral Aggregate Resource Area as shown on Schedule "C" of the Regional Official Plan shall address issues related to shale extraction, such as the provision for appropriate setbacks, access, air quality, noise mitigation and truck haulage routes where resource extraction operations are established.
- 4.15.4.10 Notwithstanding the protection of the shale resource that is provided by the provisions of this Plan and the Regional Official Plan, all long range planning, including approvals, financing and construction of infrastructure, shall proceed on the basis that all lands within the NWBPA will ultimately be used for urban purposes. In addition, land use planning steps, including the background studies identified in Section 4.15.4.8 of this Plan and block planning, in relation to lands within the NWBPA may be undertaken on the same basis.
- 4.15.5 When preparing secondary plans in North West Brampton, the following objectives are to be incorporated, where appropriate, as part of an implementing official plan amendment and shall be subject to the growth management and block planning policies of the Official Plan:
  - (i) maximizing the advantages of the inter-relationship between land use and transportation including but not limited to, the new Mount Pleasant GO Station;
  - (ii) integrating new development with the surrounding areas, including natural heritage systems, the Greenbelt Area, transportation systems and transit corridors and existing built up areas;

North West Brampton Urban Development





- (iii)incorporating opportunities for mixed-use and higher density development at appropriate locations in accordance with the principles of the Provincial Policy Statement;
- (iv) incorporating intensification opportunities identified by the City in consultation with the Region of Peel;
- (v) creating viable employment areas that provide a range of employment opportunities with access to rail and future and existing highways and arterial roads and/or public transit and where compatible, integrated within residential communities;

OP2006-43

**▶** (vi)

- employment areas will be targeted for higher order, higher density employment uses and lower density uses (i.e. warehousing and distribution) will be discouraged;
- (vii) integrating the logical and cost effective extension of Regional and City services;
- (viii) phasing development in an efficient manner recognizing land use, servicing, transportation, population projections and other growth management considerations;
- (ix) incorporating measures intended to conserve energy in developments and infrastructure and to increase the usage of public transit;
- (x) promoting nodal development at a community and neighbourhood scale at appropriate locations;
- (xi) promoting live/work/play/shop opportunities that are accessible to pedestrians and transit users;

OP2006-43

- (xii) designating and protecting a natural heritage system that connects and supports existing natural features and areas within developed areas of Brampton and connects to regional natural heritage systems of the Credit River valley corridor and the Greenbelt;
- (xiii) promote sustainable development that protects surface and groundwater resources through the implementation of sustainable stormwater management practices that incorporates source, conveyance and end of pipe measures in public and private ownership;
- supporting the implementation of the City's Transportation and (xiv) Transit Master Plan;

### North West Brampton Urban Development Area







- (xv) protecting transit rights-of-way early on in the planning process to encourage the provision of a convenient and accessible transit system;
- (xvi) encouraging safe, convenient, continuous and accessible pedestrian sidewalks and bicycle paths to reduce dependence on the automobile and to encourage healthy living;
- (xvii) encouraging the construction of trail systems and promoting a connected open space and pathway system with linkages to existing open space networks;
- (xviii) linking new and existing trails, open spaces and pathways where possible;
- (xix) encouraging street configurations that support walking and cycling and the early integration of viable transit services;
- (xx) developing complete communities that are compact, transitoriented and pedestrian friendly with a mix of uses and a variety of housing choices, jobs and supporting services and facilities;
- (xxi) providing for a range of housing opportunities in terms of dwelling types and densities; and,
- (xxii) identifying intensification areas in secondary plans, where appropriate, at major transit nodes and corridors and establishing mixed use and density target ranges for these intensification areas.
- 4.15.6 Subwatershed studies undertaken as part of secondary planning for North West Brampton will address the cumulative impacts of future development on existing drinking water wells and examine the potential for groundwater recharge within the study area. This assessment will be undertaken to the satisfaction of the Region of Peel in accordance with the environmental planning program for North West Brampton set out in Section 4.15.3 of this Plan.
- 4.15.7 The Mount Pleasant Transit Oriented Community Secondary Plan provides the opportunity for the planning of a unique development with the Mount Pleasant GO Station as the centrepiece of a transit oriented community. This secondary plan shall be planned as a mixed-use community that provides for various housing types and densities ranging from ground floor oriented dwellings to mid-rise apartment buildings and promotes transit opportunities through excellent community design. The secondary plan will also offer live/work opportunities and the

North West Brampton Urban Development



transportation network will be based on a network to facilitate transit usage and non-vehicular traffic.

The Mount Pleasant GO Transit Station and surroundings will be an important node for the City and the focus of integrated economic, residential, civic, cultural, recreational and transportation uses. Higher density residential development in association with retail and office uses will be encouraged in proximity to the GO Transit Station, and all public and private spaces will be designed in a pedestrian friendly manner. Mixed-use and density target ranges will be established for this area in the secondary plan.

Major transit corridors in the Mount Pleasant Transit Oriented Community will be considered as intensification corridors and as the focus of higher density and transit supportive development in the Secondary Plan. Major intersections on or near the vicinity of these corridors will be considered for mixed-use, nodal development where appropriate, and density target ranges will be established to encourage the successful development of complete communities.

The City's Community Park will be designed to maximize its use and accessibility to the community while retaining a predominantly open space character.

The Mount Pleasant Transit Oriented Community Secondary Plan has been identified by City Council as the first phase of development in North West Brampton. This secondary plan area is intended to be a residential precinct that may include significant retail and commercial opportunities situated in the general vicinity of Mississauga Road and Bovaird Drive West to be defined through the Secondary Plan. Any regional retail component will complement the transit-oriented mixed-use community in proximity to the Mount Pleasant GO Transit Station.

The Mount Pleasant Secondary Plan Area will be planned in the context of adjacent areas to encourage a transit oriented, mixed-use community.

4.15.8 The remaining Secondary Plans to be planned North West Brampton, referred to as Secondary Plan Areas 52 and 53, will be planned as mixed use communities with strategically located high quality and high density complement uses. These Secondary Plan Areas will be planned to achieve a minimum Greenfield density target of 50 residents and jobs combined per hectare at full build-out. Recognizing the physical development capacity of Areas 52 and 53, the City will plan on the basis of a potential design of 43,000 residents and 20,000 jobs.

OP2006-43

North West Brampton Urban Development Area





4.15.9 Secondary Plans 52 and 53 shall be planned to protect sufficient land for the North-South Transportation Corridor required by Policy 5.3.4.2.2(d) of the Region of Peel Official Plan. These secondary plans shall include policies to ensure that such lands are protected from any development that would be incompatible with the protection of this Corridor. The area of these corridor protection lands shall be considered to be deferred beyond 2031 and shall not be considered as developed land for determining conformity with the growth management policies of the Region of Peel Official Plan to 2031.

Op2006-43 Appealed to the OMB by MMAH

4.15.10 While the Secondary Plan exercise will proceed and approvals will be granted in accordance with the minimum Greenfield density target, and the potential design of 43,000 residents and 20,000 jobs referred to in Policy 4.15.8, it is recognized that the Secondary Plans for Secondary Plan Areas 52 and 53 shall conform with the Regional Official Plan. Where required to ensure conformity with the population and employment forecasts of the Regional Official Plan, the Secondary Plans shall require the phased approval of all or portions of the Block Plans within each of the Secondary Plans.

OP2006-43

4.15.11 The potential design of 43,000 residents and 20,000 jobs referred to in Section 4.15.10 for Secondary Plan Areas 52 and 53 will be confirmed through the implementing Official Plan Amendments for these Secondary Plans, subject to policy 4.4.2.3.

Appealed to the OMB by Morguard Investments Inc. and Shoppers World Brampton

- 4.15.12 The City may consider the approval of the "Osmington Regional Commercial Centre" application located at the northwest quadrant of Mississauga Road and Bovaird Drive West (comprising approximately 90 acres) prior to the approval of Secondary Plan Areas 52 and 53, provided that the lands are incorporated within the Mount Pleasant Secondary Plan (Area 52) through the approval of an amendment to the City of Brampton's Official Plan, In any instance, the total number of jobs generated by the Osmington application shall continue to be allocated to Secondary Plan Areas 52 and 53.
- 4.15.13 Prior to the release of development in North West Brampton, a growth management strategy, taking into account intensification opportunities identified by the City in consultation with the Region of Peel, shall be adopted to establish a development phasing strategy.
- 4.15.14 Council may adopt measures to mitigate financial impacts resulting from new development in accordance with the City's Growth Management Program prior to the release of lands for urban development.

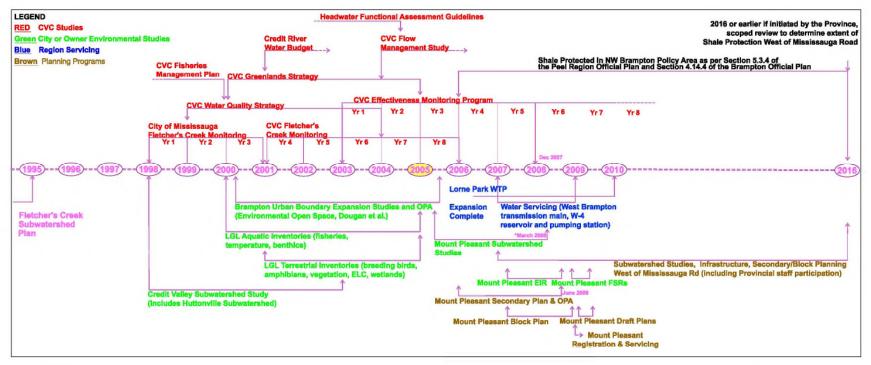
North West Brampton Urban Development





### Our Future

#### Timeline - Environmental and Planning Studies for North West Brampton





\*GVC will not accept EIR's for review /approval until subwatershed studies are complete







#### 4.16 AGRICULTURE

Agriculture has traditionally played an important role in Brampton's economy. However, these include a number of recent trends to indicate that agricultural activity is declining: the number and size of farms are decreasing, the area of improved land and croplands is decreasing and the amount of rental land (and thus non-farm ownership) is increasing. Furthermore, the approval of the Region's Official Plan Amendment 15 and Local Official Plan Amendment OP93-245 expands the Urban Boundaries of the Region of Peel and the City of Brampton Official Plan to include the remaining Agricultural designation located in North West Brampton, but excluding lands designated as Protected Countryside by the Greenbelt Plan.

There are the remnants of a specialty crop community (orchards, fruits and vegetables) in the southwesterly section of the City in the vicinity of the Credit River Valley and the Huttonville area. The main concentration of remaining active specialty crop operations within the general vicinity of Heritage and Embleton Roads is considered to be of local agricultural significance in the short term, but is not considered a provincially significant specialty crop area. However, these lands are designated for urban uses in the Official Plan are expected to be developed for such purposes during the timeframe of this Plan.

#### **Objectives**

It is the objective of the Agriculture policies to:

- a) Allow for continuing agricultural activity within formerly designated agricultural areas of the Official Plan;
- b) Maintain and enhance the environment through farm Best Management Practices such as soil conservation, pesticide reduction and manure handling systems that will assist in the improvement of environmental indicators such as water quality; and,
- c) Ensure that agricultural activity outside the Greenbelt Plan is maintained over as long a term as is practicable given that these lands are designated for urban uses in the Official Plan.

#### 4.16.1 Agriculture

#### **Policy**

4.16.1.1 No lands within the City of Brampton are designated "Agriculture" on Schedule "A" to this Plan. However, agricultural activities and related





uses outside the Greenbelt Plan will be permitted to continue operating over as long a term as is practicable. The City shall, in evaluating the establishment or expansion of agricultural uses, comply with the minimum distance separation (MDS) guidelines for livestock operations.

#### 4.16.2 Promotion of Agricultural Uses

#### **Policies**

- 4.16.2.1 The City shall encourage the senior levels of government to study and improve tax adjustments and incentive programs for genuine farm operations; to implement programs which increase farm returns, reduce farm costs, return idle land back into agricultural production and to establish stability and a long term investment horizon for the agriculture industry.
- 4.16.2.2 The City shall, in recognition of the questionable economic sustainability of agriculture, consider measures to aid the farm industry such as permitting "farm occupations" or related commercial uses within agricultural zones.
- 4.16.2.3 The City shall, where appropriate, permit the temporary erection of one mobile home, well screened from public rights-of-way, as a second dwelling unit on a genuine operating farm to accommodate related or unrelated farm help, if permitted by the zoning by-law. Mobile homes, on the above basis, shall be considered on individual merit and may be subject to the controls and regulations of a site-specific zoning by-law or site plan control.
- 4.16.2.4 The City shall consider accommodation for seasonal farm help on individual merit and subject to the controls and regulations of a site-specific by-law or site plan control.
- 4.16.2.5 Except for those agricultural, residential and other uses exempted in the site plan control section of this Plan, development in areas formerly designated Agriculture shall be subject to site plan approval in accordance with the *Planning Act*, 1990.
- 4.16.2.6 The City shall, if utility and transportation corridors intrude on the former Agricultural designation, retain as much as possible of the existing road network, while minimizing adverse impacts on farm units and households.
- 4.16.2.7 The City shall, in evaluating the establishment or expansion of both agricultural and non-agricultural uses within the former Agricultural designation, comply with the minimum distance separation (MDS) guidelines for livestock operations.





#### 4.16.3 Environment

#### **Policies**

- 4.16.3.1 The City shall encourage the use of soil conservation, manure handling systems and other farm management practices which result in the maintenance and enhancement of ecosystem function and environmental indicators such as the quality of surface and ground waters.
- 4.16.3.2 The City may, if and when information is available to accurately direct controls for agricultural practices, implement regulations for farm management practices in the comprehensive zoning by-law or by other appropriate means which will be environmentally conscious yet minimize any negative impacts on the economic sustainability of agriculture.

### 4.16.4 Phasing: Availability/Long Term Sustainability of Agricultural Land

#### **Policies**

- 4.16.4.1 The City shall, through the orderly phasing of development in accordance with the policies of this Plan, endeavour to ensure that lands with high agricultural capability which are designated for urban purposes remain available for agricultural purposes for as long as is practicable.
- 4.16.4.2 The City may require as a condition of secondary plan or subdivision approval that the development of lands be phased in such a manner that portions of a new development area with high agricultural capability remain available in agricultural activity for as long as is practicable.
- 4.16.4.3 The City shall encourage developers of land within new development area to lease such lands to farms on a long term basis prior to commencing development.

#### 4.16.5 Site Specific Designations

Two site-specific provisions are permitted by the City on lands within the former "Agricultural" designation, identified as Special Land Use Policy Areas 5 and 7 on Schedule "A" that are exceptions to the generality of the foregoing and the general intent and purpose of the Plan. These specific locations and related policies are set out below.

4.16-3



#### Special Land Use Policy Area 5 (Concession 4, W.H.S., Part of Lot 14)

The property identified as Special Land Use Policy Area 5 on Schedule "A" may only be used for the purposes of agriculture and private recreation. A private recreation area shall include recreation facilities and accessory uses which are available to private club members and their guests.

#### **Policies**

- 4.16.5.1 The private recreation area shall be developed in accordance with the following principles:
  - (i) Structures shall be low density, low intensity in nature and shall be situated with regard to the rural character and natural landscape features.
  - (ii) The location of recreational activities shall have regard for any adjacent agricultural operations and separation distances from such activities will be in accordance with the Agricultural Code of Practice.
  - (iii) The approval of the municipality, the Credit Valley Conservation Authority, the Ministry of Natural Resources and the Department of Fisheries and Oceans will be required to alter (straighten, change, direct or interfere) with any defined water course channel or fish habitat. Prior to the issuance of building permits, detailed site, grading, sediment and erosion and drainage plans shall be submitted for the approval of the Conservation Authority and the municipality.
  - (iv) Provision shall be made for adequate landscaping, fencing and buffering to minimize the influence of development upon adjacent residential uses and to enhance the appearance of the subject lands.
  - (v) Activities and facilities that are likely to generate noise shall be located away from residences. The illumination of parking and recreation facilities shall be directed away from adjacent residences to minimize visual intrusion and glare upon residences.
  - (vi) Adequate off-street parking facilities shall be provided in accordance with acceptable standards to satisfy the requirements of members and their guests. The design of the parking facilities shall have regard to the convenience of the users.





- (vii) Appropriate setback distances shall be imposed to permit the widening of Mississauga Road as may be required by the road authority having jurisdiction.
- (viii) The location and design of access ramps shall be to the satisfaction of the road authority having jurisdiction.
- 4.16.5.2 Notwithstanding the private recreation designation, an existing saw mill operation will be permitted to remain, provided that the size or capacity of the mill is not increased. The saw mill may be relocated to another site on the subject property without further amendment of this section but subject, at all times, to the development principles outlined in this policy.

Special Land Use Policy Area 7 (Part of the East Half of Lot 13, Concession 4, W.H.S.)

4.16.5.3 The property identified by Special Land Use Policy Area 7 on Schedule "A" may be used for a fire station.

4.16-5





#### 5.0 IMPLEMENTATION

The purpose of this section is to indicate the means and methods which will be applied to achieve the objectives and policies contained in the Official Plan. Generally, the Official Plan will be implemented by the City through the use of specific powers conferred by the *Planning Act*, general powers pursuant to the *Municipal Act* and any other relevant provincial and/or municipal legislation. In addition, the cooperative efforts of the Provincial Ministries and Agencies, Region of Peel, the School Boards, Conservation Authorities, and other Special Purpose Boards and Committees will be required to implement the Official Plan. The intent is to ensure that both public and private decisions will be made in conformity with this Plan.

#### 5.1 INTERPRETATION OF THE PLAN

- 5.1.1 All the policies of this Plan shall be read in conjunction with Section 1, Section 5.2 Definitions and all other policies of the Plan.
- 5.1.2 It is intended that changes or variations from the policies and land use designations of this Plan other than those specifically permitted by the policies of this subsection will require an Official Plan Amendment.
- 5.1.3 To provide for flexibility in the interpretation of the text and maps of this Plan, all figures, numbers and quantities shown in the Plan shall be considered to be approximate only and not absolute, and that minor changes may be permitted without amendments to this Plan, provided that they do not affect the intent of this Plan.
- 5.1.4 The policies of this Plan are general in nature and intended to be supplemented by Secondary Plans. Notwithstanding the land use designations on Schedule "A", for those areas with no approved Secondary Plan is in place, uses and designations approved prior to the implementation of the Plan, as well as uses legally in existence prior to the implementation of this Plan, shall be permitted to be established and continue without an amendment to the Official Plan. Alterations to approved or existing uses may be permitted without an amendment to the Plan provided that such alteration maintains the intent of the Plan.
- 5.1.5 The generalized land use designations of the Official Plan shown on Schedule "A" are the predominant ones for the areas shown and are not intended to indicate or prevent small pockets of other uses in those areas in accordance with the policies of the Plan. The boundaries and alignments shown are approximate, except where they coincide with edges of features, and are designed only to convey the relationship between different land uses.





- 5.1.6 Although Secondary Plans are designed to establish detailed boundaries of land use designations, road alignments and service corridors, as well as detailed densities and population magnitudes, these elements may also be varied provided that the intent of the Secondary Plan and of the Official Plan is clearly respected.
- 5.1.7 Where land use designation boundaries or the urban use area coincide with the edges of features such as roads, railways, electric power rights-of-way and sanitary sewer drainage area limits, they shall be deemed to remain coincident with such edges when the location of the feature is adjusted.
- 5.1.8 Since land use designations contained within a circle are intended to be symbolic, their extent and location may be interpreted flexibly in accordance with the other policies and general intent of the Plan. Such designations will be more specifically established in appropriate Secondary Plans.
- 5.1.9 The indication of roads, parks, and other services, shall not be interpreted as being a commitment by the City to provide such services at the indicated location by a certain point in time, but rather provides information on the general location of such services to property owners, developers and future residents, and is subject to further detailed analysis, design, and capital budget approvals.
- 5.1.10 Reference to various Sections of enabling Acts in the policies of this Plan and Secondary Plans is deemed to refer equally to any amended or new Sections or Acts which have or may replace them in the future.

#### 5.2 **DEFINITIONS**

For general clarification of terms used within the Plan, the following definitions are provided:

"The City of Brampton <u>Accessibility Technical Standards</u>", which was adopted by Council in 2005, have been developed to address the needs of all people of all ages and abilities with emphasis on the needs of persons with disabilities. These standards incorporate the belief in universal design which is defined as: "The design of products and environments to be usable by all people, to the greatest extent possible, without the need for adaptation or specialized design".

The requirements of these standards are mandatory for all newly constructed and retrofitted or renovated facilities and right-of-ways that are owned, leased or operated by the City of Brampton; and encouraged for all other facilities, whether new or retrofitted and subject to the reasonable accommodation clause. These standards do not apply to residential occupancies; buildings of Group F Division 1 occupancy as defined by the Ontario Building Code; and buildings that are not intended to be occupied on a daily or full time basis.





"Active Transportation" is any form of human-powered transportation such as cycling, walking and/or in-line skating. It is any trip made for the purposes of getting yourself, or others, to a particular destination – to work, school, to the store or to visit friends. Walking and cycling are the most popular forms of active transportation. It can also involve combining modes such as walking/cycling with public transit.

OP2006-43

"Adaptive Environmental Management" (AEM) is an approach to environmental management aimed at improving understanding of the ecosystems being managed, the institutions charged with their management, and the coupling of the two. AEM is particularly suited for subwatershed studies and environmental implementation reports as it recognizes the complexity and constant evolution of ecosystems. AEM includes long-term learning, experimentation, and taking a scientific systems approach to subwatershed management, by identifying objectives (plan), formulating the project (design), creating the works on site (implement), observing change (monitor), determining the effectiveness of the works (evaluate), and reshaping program/project to address deficiencies and incorporating new knowledge (adjust). AEM is an on-going process, where adjustments lead back into future plans.

"Adjacent Lands" means lands that are contiguous to a specific natural heritage feature or area where it is likely that development or site alteration would have a negative impact on the feature, or area. The extent of the adjacent lands to specific natural heritage features or areas are provided in Ontario Ministry of Natural Resources' Natural Heritage Reference Manual.

"Adverse Effect" means one or more of the following as defined in the *Environmental Protection Act:* 

- a) impairment of the quality of the natural environment for any use that can be made of it;
- b) injury or damage to property or plant or animal life;
- c) harm or material discomfort to any person;
- d) an adverse effect on the health of any person;
- e) impairment of the safety of any person;
- f) rendering any property or plant or animal life unfit for human use;
- g) loss of enjoyment of normal use of property; and,
- h) interference with normal conduct of business.

"Affordable Housing" means adequate housing which is affordable to households of low, moderate and middle incomes, defined as households within the lowest 60 percent of the income distribution for the housing market area. Affordable housing includes all social housing. Specific reference should be made to the Provincial Housing Policy Statement. In this context, "Affordable" means





- Annual housing costs, in either annual accommodation costs or rent, which do not exceed 30 percent of gross annual household income for low and moderate income households, or
- The purchase price is at least 10 percent below the average purchase price of a resale unit in the regional market area, or
- The rent is at or below the average market rent of a unit in the regional market area

"<u>Alternative Energy Systems</u>" means sources of energy or energy conversion processes that significantly reduce the amount of harmful emissions to the environment (air, earth and water) when compared to conventional energy systems.

"Area of Natural and Scientific Interest (ANSI)" means areas of land and water containing natural landscapes or features which have been identified by the Province as having life science or earth science values related to protection, scientific study or education.

"Best Management Practices (BMP)" means a method, activity, maintenance procedure or other management practice for minimizing negative impacts on the environment and in particular, water quality and quantity.

"Brownfield Sites" means undeveloped or previously developed properties that may be contaminated. They are usually, but not exclusively, former industrial or commercial properties that may be underutilized, derelict or vacant.

A "<u>Buffer"</u> means a zone specifically designed to provide a measure of protection to the natural heritage features and functions, or a transition area between the built form (generally lot line) and the natural feature. The buffer should be planted or allowed to naturalize. Buffers are most effective when placed in municipal ownership.

"Built-up Area" means all land within the built boundary.

"Built Boundary" means the limits of the developed urban area as defined by the Minister of Energy and Infrastructure in 2006 and as shown on "Schedule 1".

"Bus Rapid Transit (BRT)" bus based transit service that relies on technology to help increase the speed and/or reliability of the service. It can operate on exclusive transitways, high occupancy vehicle lanes, or ordinary streets. BRT combines intelligent transportation systems technology, priority for transit, rapid and convenient fare collection, upgraded vehicles and stations, and integration with land use policy to substantially upgrade bus system identity and performance.

"Community Improvement" means the planning or replanning, design or redesign, resubdivision, clearance, development or redevelopment, reconstruction and rehabilitation, or any of them, of a community improvement project area, and the provision of such residential, commercial, industrial, public, recreational, institutional,

OP2006-43

### Implementation





religious, charitable or other uses, buildings, works, improvements or facilities, or spaces therefore, as may be appropriate or necessary.

"Community Improvement Plan" means a plan for the community improvement of a community improvement project area.

"Community Improvement Project Area" means an area within the City, the community improvement of which in the opinion of the Council is desirable because of age, dilapidation, overcrowding, faulty arrangement, unsuitability of buildings or for any other environmental, social or community economic development reason.

"Community Services" means the formal services and supports commonly referred to as health, education, culture, social and protection services which meet the needs of the residents of Brampton in co-operation with the appropriate public and private service agencies and other levels of government.

"Compensation" means habitat replacement or enhancement provided in response to the removal or loss of habitat or funded through means acceptable to the City in consultation with the Conservation Authorities.

"Complete Communities" meet people's needs for daily living throughout an entire lifetimes by providing convenient access to an appropriate mix of jobs, local services, a full range of housing, and community infrastructure including affordable housing schools, recreation and open space for residents. Convenient access to public transportation and options for safe, non-motorized travel is also provided.

"Comprehensive Review" for the purposes of identification of settlement areas, considering proposals to expand the settlement area boundary, and considering proposals to convert lands within employment areas to non-employment uses, means an Official Plan review which is initiated by the City, or an Official Plan amendment which is initiated or adopted by the City which:

- is based on a review of population and growth projections and which reflect projections and allocations by upper-tier municipalities and provincial plans, where applicable; considers alternative directions for growth; and determines how best to accommodate this growth while protecting provincial interests;
- 2. utilizes opportunities to accommodate projected growth through intensification and redevelopment;
- 3. confirms that the lands to be developed do not comprise specialty crop areas in accordance with the Provincial Policy Statement;
- 4. is integrated with planning for infrastructure and public service facilities; and,
- 5. considers cross-jurisdictional issues.



OP2006-43

OMB Order August 12, 2011

Implementation



"Consent" means the approval given by the Committee of Adjustment to convey, mortgage or charge a part of any lot or block of land, to grant, assign or exercise a power of appointment or enter into an agreement of sale and purchase or any agreement that has the effect of granting the use of or right in a part of any lot or block of land directly or by entitlement to a renewal period for 21 years or more pursuant to the *Planning Act*.

"Conservation" means the protection, conservation, enhancement and management of the natural environment and natural resources including natural areas, features, processes, biological diversity, renewable and non-renewable resources for sustainable ecosystems and communities.

OP2006-43

"<u>Culture of Conservation</u>" means to develop an individual, community and corporate ethos for the responsible protection, conservation, enhancement and wise use of air, land, water, energy, and natural heritage and cultural resources, and an integrated management of human waste products.

"Density Transfer" means an increase in the permitted floor space index or residential unit yield on one lot accompanied by a reduction in the permitted floor space index on another lot.

"Deposits of Mineral Aggregate Resources" means an area of identified mineral aggregate resources as delineated in Aggregate Resource Inventory Papers or comprehensive studies prepared using evaluation procedures established by the Province for surficial and bedrock resources, as amended from time to time, that has a sufficient quantity and quality to warrant present or future extraction.

<u>"Design Brief"</u> is a report that includes language and relevant images that illustrates the design intent for various elements of the development which can be applied to all land uses. The Design Brief shall relate to city wide design initiatives and shall

- Provide the site context;
- Provide a site analysis;
- Provide a vision for the development;
- Include a concept site plan;
- Address landscaping (parking, streetscape, pedestrian movements, service areas);
- Address architecture (street-building relationships, site access, parking, edges and gateways, service areas, signage, design and safety), built form and, implementation.

The specific requirements of the design brief shall be reflective of individual applications and determined on a case by case basis."

"<u>Design Guidelines</u>" means a set of recommendations intended to guide development toward a desired level of quality through the design of the physical environment, and which are applied on a discretionary basis relative to the context of development.

### Implementation



"Designated Greenfield Area" is the area within a settlement area that is not the built-up area.

OP2006-43

"Designated and Available" for the purposes of residential land supply policies in this Plan, means lands designated for urban residential use for which secondary planning process has been commenced.

OMB Decision June 26, 2014 PL080248

"Designated Growth Areas" means lands designated for growth over the long-term planning horizon provided in this Plan but which have not been fully developed. Designated growth areas include lands which are designated and available for residential growth as well as lands required for employment and other uses.

"Development" means the subdivision of land, or construction of buildings and structures, requiring approval under the *Planning Act* but does not include activities that create or maintain infrastructure authorized under an environmental assessment process or works subject to the *Drainage Act*.

The "Development Design Guidelines", endorsed by Council in 2003, is intended to guide the development of communities from a design perspective; to guide secondary planning and more specifically the preparation of community block plans. The Guidelines set the foundation, direction and vision from detailed design in subsequent stages of community planning and development. This is a living document which will be amended from time to time and is intended to be used in conjunction with official documents such as the Official Plan, Secondary Plans and Community Block Plan amendments.

"<u>Districts</u>" means geographic areas of relatively consistent character, such as exhibited in many residential or industrial neighbourhoods.

"Ecological Function" means the natural processes, products or services that living and non-living environments provide or perform within or between species, ecosystems and landscapes. These may include biological, physical and socio-economic interactions.

"Ecological Goods and Services" means the benefits resulting from a healthy ecosystem which accrue to all living organisms including humans, animals and plants. Examples of ecological services include maintenance of biodiversity, purification of air and water, soil and vegetation generation and renewal etc. The products and processes of ecological goods and services are complex and occur over long periods of time.

OP2006-43



Implementation



OMB Order March 15, 2013 PL080248 "Ecosystem" means the dynamic, interacting relation or system of a biophysical community.

"Employment Area" means lands within the Industrial and Office designations on Schedule "A" of this Plan as well as lands within the Business Corridor and Central Area designations that are designated in Secondary Plans for clusters of business and economic activities including, but not limited to, manufacturing warehousing, offices and associated retail and ancillary uses.

"Evacuation Routes" are pre-identified corridors for private vehicles to egress from and for emergency vehicles to ingress into an evacuation sector. When evacuation is ordered, motorists from the evacuation sector will be directed to use such evacuation routes. As a general principle, none of the identified evacuation routes cross and no vehicles will be permitted to cross such routes during an emergency evacuation. Critical intersections on the evacuation routes may be manned with uniformed police officers to expedite the flow of traffic and to prevent bottlenecks.

#### "Environment" means:

- (i) Air, land or water,
- (ii) Plant and animal life, including people,
- (iii) The social, economic and cultural conditions that influence the life of a community
- (iv) Any building, structure, or other constructed or manufactured item,
- (v) Any by-product resulting from the activities of people, or
- (vi) Any part or combination of the foregoing and the interrelationship between any two or more of them, (as defined by the *Environmental Assessment Act* of Ontario).

"Environmentally Sensitive/Significant Areas" means those lands which provide a habitat for locally and/ or regionally significant species of plants and animals and/ or include unique geologic potential or perform an important role within the urban or rural ecosystem, but which are susceptible to disturbance from human activities.

An "Environmental Implementation Report" (EIR) is a supporting technical report of the Block Plan process and will identify requirements and responsibilities for implementing an approved subwatershed study. An EIR will confirm the environmental hazards and ecological constraints associated with valley and watercourse corridors, other drainage features, wetlands, woodlands, fish and wildlife habitat, and the groundwater system; define the stormwater management scheme; and identify future management and monitoring requirements within the Block Plan area. EIRs are referred to as 'Master Environmental Servicing Plans' (MESPs) by the Toronto and Region Conservation Authority which often require more design details in terms of environmental protection, stormwater management, functional servicing and implementation strategy.





"Essential Infrastructure" means infrastructure that is deemed necessary in the public interest after all alternatives have been considered. Infrastructure includes sewage and water systems, waste management facilities, storm water management facilities, electric power generation and transmission, communications/telecommunications, transit and transportation corridors and facilities, oil and gas pipelines and associated facilities.

"<u>Fire Safety Consultant Report</u>" means a report that provides a fire safety analysis of a facility and intended uses within the facility and on-site, including building construction and facility operations, among other matters, in order to address fire safety concerns and make recommendations as to how the fire safety concerns may be minimized or mitigated.

"Flood Plain" means the area, usually low lands adjoining a watercourse, which has been or may be subject to flooding hazards.

"Floodway" means the portion of the flood plain where development and site alteration would cause a danger to public health and safety or property damage.

Where the one zone concept is applied, the floodway is the entire contiguous flood plain.

Where the two zone concept is applied, the floodway is the contiguous inner portion of the flood plain, representing that area required for the safe passage of flood flow and/or that area where flood depths and/or velocities are considered to be such that they pose a potential threat to life and/or property damage. Where the two zone concept applies, the outer portion of the flood plain is called the flood fringe.

"Flooding Hazard" means the inundation of areas adjacent to a shoreline or a river or stream system and not ordinarily covered by water. The flooding hazard limit is the greater of:

- 1. the flood resulting from the rainfall actually experienced during a major storm such as the Hurricane Hazel storm (1954) or the Timmins storm (1961), transposed over a specific watershed and combined with the local conditions, where evidence suggests that the storm event could have potentially occurred over watersheds in the general area;
- 2. the one hundred year flood; and,
- a flood which is greater than 1 or 2 which was actually experienced in a
  particular watershed or portion thereof as a result of ice jams and which
  has been approved as the standard for that specific area by the Minister of
  Natural Resources;

OP2006-009





except where the use of the one hundred year flood or the actually experienced event has been approved by the Minister of Natural Resources as the standard for a specific watershed (where the past history of flooding supports the lowering of the standard).

"Floodproofing Standard" means the combination of measures incorporated into the basic design and/or construction of buildings, structures or properties to reduce or eliminate flooding hazards along river, stream and small inland lake systems.

"Floor Space Index (FSI)" means the ratio of gross floor area of a building to the area of the lot on which the building is situated.

The "Flower City Strategy", as approved by Council and amended from time to time, is intended to enhance Brampton's image and portray it as a place where families can literally "stop and smell the roses" and companies can put down roots of their own. Through the implementation of this strategy, the City encourages a beautiful, protected environment, creates a greater civic pride, encourages community involvement and a better quality of life.

"Foster Home" shall mean a place where parent-model care is provided for no more than four (4) children under the supervision of a licensee through a foster care service agreement and as defined in the *Child and Family Services Act* as amended.

"Gross Leasable Area" means the total floor area designed for tenant occupancy and exclusive use, including basements, mezzanines and upper floors.

#### "Group Homes:

"Group Home Type 1" shall mean a supportive housing facility located within a detached dwelling unit that is occupied by four (4) to six (6) persons, exclusive of staff and/ or receiving family, who live as a unit under responsible supervision consistent with the requirements of its residents and which is licensed or approved pursuant to Provincial Statute within the jurisdiction of the Ontario Ministry of Community and Social Services or the Ministry of Health.

A Group Home Type 1 may provide accommodation, supervision and treatment for: the mentally retarded pursuant to the *Homes for Retarded Persons Act*, or the *Development Services Act*; individuals over 60 years of age as a satellite residence under the *Homes for the Aged and Rest Homes Act*; children under the *Child and Family Services Act*; persons under the *Mental Hospitals Act and Homes for Special Care Act*; and persons under the *Charitable Institutions Act*. No supervision or treatment shall be provided to any person not residing in the group home. A group home type 1 shall not include a residence defined as a group home type 2, supportive lodging house, lodging house, a foster home, or a supportive housing facility.

Group Home Type 2 shall mean a supportive housing facility occupied by four (4) to ten (10) persons, exclusive of staff located within a single detached dwelling, or a dwelling within a commercial building which shall be maintained and operated primarily for: persons who have been placed on probation under the provisions of the *Probation Act*, the Criminal Code of Canada, or any Act passed to replace the



foregoing Acts; persons who have been released on parole under the provisions of the Ministry of Correctional Services Act, or Parole Board of Canada or any Act passed to replace the foregoing Acts; persons who have been charged under the Young Offenders Act but who have been placed in open or secure custody; persons requiring treatment and rehabilitation for addiction to drugs or alcohol; persons housed in a group home that satisfies all of the requirements of a Group Home Type 1 except that it accommodates in excess of six (6) residents. A group home type 2 shall not include a residence defined as a group home type 1, supportive lodging house, lodging house, foster home, or a supportive housing facility. No supervision or treatment shall be provided to any person not residing in the group home.

Auxiliary Group Home shall mean a supportive housing facility located within a dwelling unit occupied by no more than three (3) persons in need of supervision or guidance but shall not have full time staff attending the home. An auxiliary group home shall not include: group home type 1; group home type 2; supportive lodging house; foster home.

"Hazardous Substances" means substances which, individually, or in combination with other substances, are normally considered to pose a danger to public health, safety and the environment. These substances generally include a wide array of materials that are toxic, ignitable, corrosive, reactive, radioactive or pathological.

"Hazardous Waste" means wastes that include:

- "Severely Toxic Waste" means commercial chemical products or manufacturing intermediates defined as Severely Toxic Waste under O.Reg. 347 of the Environmental Protection Act, however, it shall not include Pharmaceutical Waste.
- "Hazardous Waste Chemicals or Manufacturing Intermediaries" means ii) hazardous wastes that include: Hazardous Industrial Waste, Acute Hazardous Waste Chemicals, Hazardous Waste Chemicals, Ignitable Waste, Corrosive Waste, Reactive Waste and Leachate Toxic Waste; but does not include: Medical, Veterinary or Pathological Waste, Severely Toxic Waste, Radioactive Waste and PCB Waste as defined by O.Reg.347 of the Environmental Protection Act.
- "Medical, Veterinary or Pathological Waste" means any waste items 111) generated through medical treatment, such as parts of the human body, including tissues and bodily fluids, or any part of the carcass of an animal and includes Pharmaceutical Waste.
  - "PCB Waste" means PCB Waste as defined by O.Reg.362 of the iv) Environmental Protection Act, such as PCB equipment, PCB liquid or PCB material but excluding decontaminated PCB material or equipment, or equipment with PCB at levels below the definition of PCB waste in Provincial regulations."

OP2006-009







OP2006-009

OP2006-43

v) "Radioactive Waste" means waste that is required to be licensed to permit handling under the federal Nuclear Safety and Control Act.

"Hazardous Waste Processing Use" means a Waste Disposal Use that manages or prepares hazardous waste for subsequent reuse or disposal that handles hazardous waste, either solid or liquid, that is defined as "hazardous waste" by O.Reg.347 of the *Environmental Protection Act*, but shall not include the thermal degradation of hazardous waste, nor shall it include mechanical sterilization.

"<u>Hazardous Waste Transfer Use</u>" means a Waste Disposal Use used for the purpose of transferring hazardous waste as defined by O.Reg.347 of the *Environmental Protection Act*, from one vehicle to another for transport to another Waste Disposal Use. Some limited degree of processing (e.g. compaction) of the waste may take place at a Hazardous Waste Transfer Use.

"High Occupancy Vehicle (HOV) Lane" means traffic lanes restricted to vehicles with multiple occupants and certain other qualified vehicles.

"Higher Order Transit" means transit that generally operates in its own dedicated right-of-way, outside of mixed traffic, and therefore can achieve a frequency of service greater than mixed-traffic transit. Higher order transit can includes heavy rail (such as subways), light rail (such as streetcars), and buses in dedicated rights-of-way.

"Hotel" shall mean a building or place that provides, for gain or profit, sleeping accommodation for the travelling public with or without providing individual private cooking facilities and which may also provide retail uses, a public restaurant, and a convention centre, public hall, or other types of public meeting rooms.

"Hydrologic Function" means the functions of the hydrological cycle that include the occurrence, circulation, distribution and chemical and physical properties of water on the surface of the land, in the soil and underlying rocks, and in the atmosphere, and water's interaction with the environment including its relation to living things.

"Intensification" means the development of a property, site or area at a higher density than currently exists through:

- a) redevelopment, including the reuse of brownfield sites;
- b) the development of vacant and/or underutilized lots within previously developed areas;
- c) infill development; and
- d) the expansion or conversion of existing buildings.

## Implementation





"Intensification Corridors" as indicated on Schedule "1", are opportunities for intensification areas along major roads, arterials or higher order transit corridors that have the potential to provide a focus for higher density mixed-use development consistent with planned transit service levels.

OP2006-43

"<u>Local Office Uses</u>" is a broad category of office uses, including professional office, service office, medical, dental and drugless practitioners' offices and business or brokerage offices, that serve the employment area and the general public.

OP2006-181

"Lodging House" shall mean a single detached dwelling in which residential accommodation is provided, or is intended to be provided in which each lodger does not have access to all of the habitable areas of the building and consists of more than three (3) lodging units; or a single detached dwelling in which lodging is provided for more than three (3) persons with or without meals.

"Long Term Care Home" refers to a residential facility, approved either under the Nursing Act, Charitable Institution Act, Home for the Aged and Rest Home Act, or any other applicable Province of Ontario Act, which provides 24 hour supervision and nursing care and services in a private or semi private accommodation for persons who are no longer able to live independently. Residential accommodation is provided along with shared facilities including dining rooms and common rooms, and other amenities such as lounge, gift shop, beauty salon, chapel, and garden.

"Low Density Form of Development" means a use of land that has few residents per acre, a small number of employees, few visitors per acre, and low traffic generation.

"Major Office" generally means freestanding office buildings of 10,000 square metres (107,650 square feet) or greater, or with 500 jobs or more.

"Major Transit Station Area" is the area including and around any existing or planned higher order transit station within a settlement area; or the area including and around a major bus depot in an urban core. Station areas generally are defined as the area within an approximate 500m radius of a transit station, representing about a 10-minute walk.

ng vill

"Meander Belt" means the land area on either side of the watercourse representing the furthest potential limit of channel migration. Areas within the meander belt will someday be occupied, periodically or permanently, by the watercourse; areas outside the meander belt will not.

"Mechanical Sterilization" means the destruction of microbes in medical, veterinary and pathological waste through the use of high pressure steam.

OP2006-009

OP2006-43

"Minor Development and Site Alteration" means development or site alteration, which due to its scale or intensity, can demonstrate no significant incremental cumulative impacts on the landform, features or ecological functions, as set out in further detail in the Official Plan.

Implementation





"Minor Variance" means a minor variance from the provisions of a Zoning or any other by-law that maintains the general intent and purpose of the By-law and of the Official Plan pursuant to the *Planning Act*.

"Mixed Use Development" means the physical integration of two or more uses such as retail, office, residential, hotel, public, institutional, and/ or public parking, provided within a building or separate buildings on the same lot.

"Mobile Home" means any dwelling that is designed to be made mobile, and constructed or manufactured to provide a permanent residence for one or more persons, but does not include a travel trailer or tent trailer or trailer otherwise designed.

"Mobility Hub" a Major Transit Station Area which is located at the interchange of two or more current or planned regional rapid transit lines as identified in the Regional Transportation Plan. Mobility Hubs are places of connectivity where different modes of transportation come together and where there is, or is planned to be, an attractive, intensive concentration of employment, living, shopping and recreation. Mobility Hub areas generally are defined as the area within an approximate 800m radius of the interchange.

"Mobility Hub – Anchor" a Mobility Hub which has strategic importance due to its relationship within the Urban Growth Centre. An Anchor Mobility Hub has the potential to transform the regional urban structure and act as anchors of the regional transportation system.

"Mobility Hub – Gateway" a Mobility Hub which is not an Anchor Mobility Hub;

"Motel" shall mean a building or place that provides, for gain or profit, sleeping accommodation for the public with or without providing individual private cooking facilities and which may also provide retail uses, a public restaurant, and limited public meeting rooms.

"Municipal Comprehensive Review" means an Official Plan Review, or an Official Plan amendment, initiated by the City that comprehensively applies the policies and schedules of this Official Plan.

"Natural Heritage System Study" is a technical study, based on the principles of conservation biology and landscape ecology, which identifies the location, extent, and characteristics of existing natural heritage features and intervening lands within a study area. The study identifies interactions between the different elements of the natural system, their ecological functions and opportunities to expand and enhance the system. This includes assessments of the terrestrial, aquatic, geologicial (landform and hydrogeological) features which may define the overall system. A Natural Heritage System Study may consist of, but is not limited to, a bio-physical inventory of the study area, the identification of the areas that need to be protected in order to maintain the diversity and connectivity of the system, opportunities and constraints for improving and enhancing the existing system, and finally suggested strategies and measures for implementation. Natural Heritage System Studies can

OP2006-43

OMB Order August 12, 2011 PL080248

### Implementation





be undertaken at different scales, but are generally done first at a Regional Scale (e.g. TRCA's Terrestrial Natural Heritage System Strategy) and are refined through the various stages of the planning process (i.e. watershed scale, secondary planning scale, etc.). Generally, the identification of the Natural Heritage System including detailed inventories of features and their characteristics should be completed early in the planning process.

"Natural Heritage System" means a system made up of natural heritage features and areas, linked by natural corridors which are necessary to maintain biological and geological diversity, natural functions, viable populations of indigenous species and ecosystems. These systems can include lands and waters that have been restored and areas with the potential to be restored to a natural state.

Natural Heritage System is comprised of the biotic and abiotic features, functions and linkages of the land and water ecosystems, including lands characterized by natural hazards and ecological sensitivities. The natural heritage system includes the assemblage of flora and fauna found in valley and watercourse corridors, wetland, woodlands, natural and successional meadows, and fish and wildlife habitat; and areas associated with groundwater recharge/discharge that contribute to the integrity, health and diversity of the communities and environments of the City of Brampton.

### "Negative Impacts" means

- degradation to the quality and quantity of water, sensitive surface water features, sensitive ground water features and their related hydrologic functions, due to single, multiple or successive development or site alteration activities;
- b) the harmful alteration, disruption or destruction of fish habitat, except where, in conjunction with the appropriate authorities, it has been authorized under the *Fisheries Act*, using the guiding principle of no net loss of productive capacity; and,
- c) degradation that threatens the health and integrity of the natural features or ecological functions for which an area is identified due to single, multiple or successive development or site alteration activities.

"Node" means points of intensive urban activity which provide a focus to public life, such as a market place or community centre, and are usually created at the convergence of important paths. Nodes are often signified by distinctive urban design characteristics relative to the surrounding area or district, such as the inclusion of a landmark building.

"Noise Exposure Forecast" means the system currently uses by Transport Canada for evaluating noise exposure in the vicinity of airports.





Area or any other By-law but it is deemed to be a legal land use because it lawfully existed or a building permit was issued for it prior to the passing of the said By-law pursuant to the *Planning Act*.

"Non-Conforming Use" means a land use that does not conform with a Restricted

"Non-hazardous Solid Waste Processing Use" means a Waste Disposal Use that manages or prepares waste for subsequent reuse or disposal. Non-hazardous Solid Waste Processing Use typically includes material recovery facilities (MRFs) and compost facilities (i.e. for municipal waste). The waste handled at a Non-hazardous Solid Waste Processing Use is not liquid industrial waste and is not hazardous waste, both as defined by O.Reg.347 of the *Emironmental Protection Act*.

"Non-hazardous Solid Waste Transfer Use" means a Waste Disposal Use used for the purpose of transferring waste from one vehicle to another for transport to another Waste Disposal Use. Some limited degree of processing (e.g. compaction) of the waste may take place at a Non-hazardous Solid Waste Transfer Use. The waste handled at a Non-hazardous Solid Waste Transfer Use is not liquid industrial waste and is not hazardous waste, both as defined by O.Reg.347 of the *Environmental Protection Act*.

"Older, Mature Neighbourhood" means a residential area where the majority of dwellings were built prior to 1980. These dwellings are generally not constructed to the minimum building setback and maximum lot coverage regulations of the Zoning Bylaw. Typical characteristics of older, mature neighbourhoods are generous separation distances between dwellings, greater front and rear yard setbacks, and lower lot coverage than in newer neighbourhoods with dwellings built after 1980.

The "One Zone Concept" is applied where the floodway is the entire contiguous flood plain. Floodway, for river, stream and small inland lake systems, means the portion of the flood plain where development and site alteration would cause a danger to public health and safety or property damage.

Where the two zone concept is applied, the floodway is the contiguous inner portion of the flood plain, representing that area required for the safe passage of flood flow and/or that area where flood depths and/or velocities are considered to be such that they pose a potential threat to life and/or property damage. Where the two zone concept applies, the outer portion of the flood plain is called the flood ridge.

"Operational Management Plan" means a report that describes the features and measures that will be incorporated at the facility to mitigate nuisance effects of its operations. At a minimum, the Operational Management Plan shall describe: i) the facility and its operations; ii) design features to mitigate nuisance effects associated with airborne particulate, noise, odours, litter, vermin and vectors, fire, and site-related traffic; iii) operational procedures to further mitigate the aforementioned effects; iv) contingency measures available in the event that residual effects (after mitigation) remain unacceptable; and v) the protocol for receiving, documenting, and responding to complaints from the public.

OP2006-009

OP2006-107

OP2006-009

## Implementation





"Parkland Dedication" means the transfer to the City at no cost to the City of the legal title to lands which are to be used for public open space purposes.

"Peer Review" means an independent assessment of a technical support study undertaken by (an) expert(s) in the same field as the author(s) of the technical support study received by the City of other jurisdiction.

"Persons with Disabilities" shall mean persons with disabilities that are of one or more of the following types:

- mobility: limitations to physical functioning affecting an individual's ability to move independently, coordinate, coordinate, reach, pull or push.
- Sensory: vision and hearing impairments and limitations with smell, taste or touch.
- Mental: mental health disorders and mental illness are characterised by alterations in thinking, mood or behaviour associated with distress and/or impaired functioning in one or more areas of daily living.
- Learning: affects an individual's ability to either interpret what they see, hear and link information to different parts of the brain. Limitations can show up in many ways such as difficulties with spoken and written language, coordination, self-control or attention.
- Intellectual/developmental: limitations in self-care, receptive and expressive language, learning, mobility, self-direction, and capacity for independent living.

"Pharmaceutical Waste" means a waste that is derived from medicines, pharmaceuticals and instruments used to administer medicines or pharmaceuticals.

"Place of Worship" shall mean a building or place (or portion of a building or place), primarily used for faith-based spiritual purposes wherein people assemble for religious worship and may also be involved in teaching, fellowship, recreation and charitable community outreach. Accessory uses which are usually integral to the primary use include, but are not limited to: classrooms for religious instructions, small-scale nursery or daycare facilities, assembly areas related to faith-based activities, kitchens and eating areas, fellowship halls, recreation facilities and administrative offices related to the place of worship, and one habitable living unit with up to 5 guest rooms.

"Power Generation (Fuel Combustion) Use" means a facility that, by means of combustion of a fuel, converts thermal energy to electricity through a series of turbines and generators. This excludes centralized heating plants and localized district energy facilities that do not sell power to the provincial electrical distribution system.

OP2006-009

OP2006-044

OP2006-009



Implementation
City of Brampton Official Plan 2006
September 2020 Consolidation



"Public and Private Schools" mean elementary or secondary schools, in which every person who attains the age of six years is required to attend, as enacted by the Ontario Education Act.

"Public Use" shall mean uses that are owned or leased by a public authority for community, recreational, administrative, educational, health care, protection, utility, or other governmental purposes, and includes accessory uses to the public use.

"Public Transit Network" means a collection of heavy volume transit services including commuter rail, reserved bus lanes, high occupancy vehicle lanes and rapid transit.

"Rapid Transit" means transportation system designed to allow passenger travel within or throughout an urban area, usually employing surface, elevated, or underground fixed rail or bus-based (see "BRT") systems or some combination of these, and generally capable of moving large numbers of passengers in a single vehicle unit.

"Redevelopment" means the creation of new units, uses or lots on previously developed land in existing communities, including brownfield sites.

"Regional Market Area" refers to the area served by the Region of Peel that has a high degree of social and economic interaction.

"Reserved Bus Lanes" means street lands restricted to transit vehicles only.

### Residential Areas and Densities

(Where a range in density or a maximum density is referenced in the following definitions, it should be understood that alternative or more restricted density limits applicable to a given area may be specified in Secondary Plans).

- "Gross Residential Area" means an area consisting of one or more surveyed
  and registered lots, blocks or parcels, the principal use of which is for
  dwellings, together with abutting buffer strips and walkways, plus those
  portions of all abutting Local and Collector roads that are contained
  between the boundaries of the lot or lots extended and the centre-line of the
  roads.
- "Net Residential Area" means an area consisting of one or more surveyed and registered lots, blocks or parcels, the principal use of which is for dwellings.

(the following Residential Density Category definitions apply to the newer secondary plan areas or portions thereof identified on Schedule "G" of this Plan as being subject to the New Housing Mix and Density Policies).

• "Low Density Residential" category means a density of up to 30 dwelling units per net residential hectare (up to 12 units per net residential acre) which incorporates only single detached homes.



- "Medium Density Residential" category means a density up to 50 dwelling units per net residential hectare (up to 20 units per net residential acre) which incorporates single detached homes, semi-detached homes and townhouses.
- "<u>High Density Residential</u>" category means a density up to 200 dwelling units per net residential hectare (up to 80 units per net acre) which incorporates townhouses, duplexes, maisonettes and apartments.

(the following Residential Density Category Definitions are used for the interpretation of the housing mix and density policies in the older secondary plans or portions thereof *not* identified on Schedule "G" as being subject to the New Housing Mix and Density Policies).

- "<u>Single Detached Density</u>" or "<u>Single Family Density</u>" means a density of up to 25 dwelling units per net residential hectare (10 units per net acre) which is typically associated with the single family detached homes.
- "Semi-Detached Density" means a density of 26 to 35 dwelling units per net residential hectare (11 14 units per net acre) which is typically associated with the semi-detached, link townhouses or very small lot single housing types.
- "Low Density" means a density in the range of "Single Detached Density" and "Semi-Detached Density" as defined herein.
- "<u>Townhouse Density</u>" or "<u>Medium Density</u>" means a density of 36 to 50 dwelling units per net residential hectare (15 20 units per net acre) which is typically associated with zero lot line, block townhouse or street townhouse housing types.
- "<u>Cluster Housing Density</u>" or "<u>Medium-High Density</u>" means a density of 51 to 75 dwelling units per net residential hectare (21 30 units per net acre) which is typically associated with zero lot line, block townhouse or street townhouse housing types.
- "<u>Apartment or High Density</u>" means a density of 76 to 198 dwelling units per net hectare (31 80 units per net acre) which is typically associated with the elevator apartment housing type.

"Residential Intensification" means intensification of a property, site or area which results in a net increase in residential units or accommodation and includes:

- a) redevelopment, including the redevelopment of brownfield sites;
- b) the development of vacant or underutilized lots within previously developed areas;





- c) infill development;
- d) the conversion or expansion of existing industrial, commercial and institutional buildings for residential use; and,
- e) the conversion or expansion of existing residential buildings to create new residential units or accommodation, including accessory apartments, secondary suites and rooming houses.

### "Residential Unit" means a unit that,

- (i) Consists of a self-contained set of rooms located in a building or structure:
- (ii) Is used or is intended to be used as a residential premise;
- (iii) Possession of any part of the unit; and,
- (iv) Has a means of egress to the outside of the building or structure in which it is located, which may be a means of egress through another residential unit.

"Rest Home" means a place or dwelling for the accommodation of persons, who, by reason of their emotional, mental, social or physical condition, or legal status, require a supervised living arrangement for their well-being, in which:

- (i) Rooms or room and board are supplied for hire or gain;
- (ii) No less than 3, and no more than 8 persons, exclusive of staff, can be accommodated:
- (iii) There is a common dining room and common sitting room there is for the residents, but shall not include:
  - a) A group home;
  - b) An auxiliary group home;
  - c) A nursing home;
  - d) A place maintained and operated primarily for, and occupied by, persons placed on parole or inmates;
  - e) A place maintained and operated primarily for the temporary care of, and occupied by, transient or homeless persons; or
  - f) A place maintained and operated primarily for the treatment and rehabilitation of, and occupied by, persons who are addicted to drugs or alcohol.

"Retirement Home" means a place or dwelling for the accommodation of persons, who, by reason of their emotional, mental, social or physical condition, or legal status, require a supervised living arrangement for their well-being, in which:







- (i) Dwelling units, rooms or room and board are supplied for hire or gain;
- (ii) More than 8 persons in addition to the staff and operator are accommodated in the retirement home;
- (iii) There is a common dining room and common sitting room for the residents, but shall not include,
  - a) A group home;
  - b) An auxiliary group home;
  - c) A nursing home;
  - d) A supportive housing facility;
  - e) A supportive lodging house; or,
  - f) A place maintained and operated primarily for the treatment and rehabilitation of, and occupied by, persons who are addicted to drugs or alcohol.

"Riparian Zone or Riparian Area" means the land together with the vegetation it supports, immediately in contact with the stream and sufficiently close to have a major influence on the total ecological character and functional process of the stream.

"Risk Assessment" includes the identification of hazards within all or part of a community, the likelihood of their occurrence, and the vulnerability of people, property, the environment and the entity conducting the risk assessment itself to those hazards.

Hazards to be considered at a minimum shall include but shall not be limited to, the following:

- 1. Natural hazards (geological, meteorological, and biological)
- Human-caused events (accidental and intentional)

A comprehensive risk assessment identifies the range of possible hazards, threats, or perils that have or might impact the entity, surrounding area or critical infrastructure supporting the entity. The potential impact of each hazard, threat, or peril is determined by the severity of each and the vulnerability of people, property, operations, the environment and the entity to each threat, hazard, or peril. The risk assessment should categorize threats, hazards, or perils by both their relative frequency and severity, keeping in mind that there might be many possible combinations of frequency and severity for each.

"Sanitary Landfill Site" means a waste disposal site used for the disposal of waste by deposit, under controlled conditions, on land or on land covered by water, including



5 - 21



compaction of the waste into a cell and covering the waste with cover materials at regular intervals.

"Satellite University Campus" means an educational facility affiliated with a recognized University, which provides Brampton residents access to a university education within the City boundaries.

"Scoped Environmental Impact Study" means an environmental impact study that may be required where partial information already exists to assess the impact of a proposal.

"Secondary Planning Process" means a method to carry out area-based and issue-based planning and to address a more detailed approach to policy formulation and implementation than is normally achievable through the Official Plan. The process usually concludes with a formal secondary plan approved as an amendment to the Official Plan.

OP2006-009

"Sensitive Land Use" means a use which may be subject to adverse impacts (such as odours, contamination, noise, and vibration), generated by a nearby facility or feature and typically includes residential, institutional or outdoor recreational uses, which may include, but shall not be limited to a residence, nursing home, hospital, trailer park, camping ground, school and/or community centre.

A "<u>Setback</u>" means a prescribed distance between the built form and a physical or natural constraint (e.g. 7.5 metre useable rear yard area between the house and the vegetated buffer to permit pools, garden sheds, septic systems, etc.).

"Settlement Areas" means urban areas and rural settlement areas within the City where:

- a) development is concentrated and which have a mixed of land uses; and,
- b) lands have been designated in this Plan for development over the long term planning horizon provided for in the Provincial Policy Statement. Where there are no lands that have been designated over the long term, the settlement area may be no larger than the area where development is concentrated.

"Shared Parking" means a reduction in parking spaces based on the principle of varying parking demand for different uses in a multi or mixed use development. Consideration will be given to the potential of shared parking for new development and redevelopment on the basis of existing and permitted uses for the site, accessibility to and level of transit service, and the impact on the surrounding community. The proponent will be required to provide supporting documentation prior to consideration and/ or approval of shared parking.

### Implementation





### "Significant" means:

- in regard to provincially significant natural heritage features, those identified by the Ministry of Natural Resources using evaluation procedures established by the Province;
- in regard to other natural features and areas, ecologically important in terms of features, functions, representation or amount, and contributing to the quality and diversity of an identifiable geographic area or natural heritage system; and,
- c) in regard to cultural heritage and archaeology, resources that are valued for the important contribution they make to our understanding of the history of a place, an event, or a people.

"Site Alteration" means activities such as grading, excavation and the placement of fill that would change the landform and natural vegetative characteristics of a site.

"Site Restoration Plan" means a plan that provides for restoration and enhancement of valued features and functions at an altered or disturbed site as nearly as possible to natural conditions, while recognizing what is achievable and appropriate in the context of exiting and approved development on a site. Specific methods and requirements may be established through watershed plans and subwatershed studies.

"Site Plan Agreement" means an agreement between the City and a prospective developer regarding the provision and maintenance of certain on-site facilities and matters pursuant to the *Planning Act*.

"Special Policy Area" means an area that has historically existed in the flood plain and where site-specific policies, approved by both the Ministers of Natural Resources and Municipal Affairs and Housing, are intended to provide for the continued viability of existing uses (which are generally on a small scale) and address the significant social and economic hardships to the community that would result from strict adherence to provincial policies concerning development. The criteria and procedures for approval are established by the Province.

A Special Policy Area is not intended to allow for new or intensified development and site alteration, if a community has feasible opportunities for development outside the flood plain.

"Subdivision Agreement" means an agreement between the City and an owner of land regarding the conditions which are to be imposed prior to the approval of a plan of subdivision pursuant to the *Planning Act*.

"Subwatershed" means a smaller watershed (drainage) unit within a larger watershed. The drainage catchment area of a tributary to a major river would be a subwatershed and the drainage area of the major river would be a watershed.



OP2006-009

### Implementation



OP2006-040 Deleted "Supportive Lodging House"

OP2006-176

OP2006-174

## Implementation

City of Brampton Official Plan 2006 September 2020 Consolidation "Subwatershed Study/ Plan" means a study/plan that, using an ecosystem approach, addresses and integrates other environmental concerns in a comprehensive fashion, such as how the environmental function of the subwatershed will be managed, how development will impact the environment and the measures necessary to mitigate such impacts.

"Supportive Housing Facilities" shall mean a place for the accommodation of persons, who, by reason of their emotional, mental, social or physical condition, or legal status require a supervised group living arrangement for their well being, but shall exclude foster homes as defined in the *Child and Family Services Act* or successor legislation.

"Sustainability Community Development Guidelines" or "SCDG" is a comprehensive document that encourages and guides environmentally sustainable development at a level of planning and design that focuses on the community as a whole. The goal of the SCDG is to provide criteria for assessing development applications from a sustainability perspective.

"Sustainability Assessment Tool (SAT)" is a tool that generates the Sustainability Score.

"Sustainability Score" is a marker to evaluate the sustainability performance of development applications in relation to the objective and policies of the City's Official Plan based on a series of metrics.

"Sustainability Summary" is a document that outlines where each sustainability metric and target can be verified within the material submitted as part of a development application, as set out in Section 4.11.4.9.

"Sustainable Development" is development that "meets the needs of the present without compromising the ability of future generations to meet their own needs". (World Commission on Environment and Development (The Brundtland Commission), 1978).

"Sustainable Management Practices" recognize that the principles of sustainable development will require consideration of the concepts of low impact development (or LEED), sustainable and green technology, and future standards of the City, relevant Conservation Authorities and Ministry of Environment that may be developed to address the quantity and quality of stormwater run-off.

"Tertiary Plan" is a detailed land use study and a vision intended to guide new development within an area that the City determines would benefit from such a study. Generally, Tertiary Plans address site-specific matters in relation to the broader area and focus on topics such as but not limited to, land use, the natural heritage system if applicable, patterns of development, development standards, access, right-of-ways, compatibility and urban design.



"Thermal Degradation" means a Waste Disposal Use that treats Non-Hazardous waste and Hazardous Waste by thermal means, including incineration, gasification, pyrolysis or plasma arc treatment, and includes:

- i) "Thermal Degradation (Energy from Waste) Use" means a Waste Disposal Use that treats Non-Hazardous Waste by Thermal Degradation and is accompanied by the generation of electricity, in which case the waste is used as a fuel source for the production of energy and/or heat. It shall not include the thermal degradation of hazardous wastes.
  - ii) "Thermal Degradation (Non-Energy Producing) Use" means a Waste Disposal Use designed and operated for the degradation or destruction of non-hazardous waste by Thermal Degradation. For the purposes of this category, Thermal Degradation of waste shall not include the generation of electricity. It shall not include the Thermal Degradation of Hazardous Wastes.
  - iii) "Thermal Degradation (Hazardous Waste) Use" means a Waste Disposal Use that treats hazardous waste by Thermal Degradation. Thermal Degradation shall not include mechanical sterilization.

"Transitway" means traffic lane dedicated to the exclusive use of transit vehicles that is separated from other traffic lanes, and may or may not be grade-separated.

"Transit-Oriented Development" (TOD) refers to development designed to maximize access by transit and non-motorized transportation, with features to encourage transit ridership including but not limited to walking distance or close proximity to a transit station, higher densities, compact development form, mixed-uses, and a pedestrian friendly environment.

"Two-Unit House" means a single detached dwelling which contains two residential units.

"<u>Vacancy Rate</u>" means the rate as measured in the rental vacancy survey of Canada Mortgage and Housing Corporation (as amended from time to time) or any other vacancy measure approved by the City of Brampton.

"Valleyland and Watercourse Corridors" are defined as the natural resources associated with the river systems characterized by their landform, features and functions, and include associated ravines. Valley corridors are distinguished from stream corridors by the presence of a distinct landform. Valleyland and watercourse corridors are natural linkages in the landscape having important ecological functions, providing habitat for fish and wildlife and acting as corridors for movement.

"Vulnerable" means surface and groundwater that can be easily changed or impacted by activities or events, either by virtue of their vicinity to such activities or

OP2006-009







OP2006-009

events or by permissive pathways between such activities and the surface and/or groundwater.

### "Waste Disposal Use" means:

- a) any land upon, into, in or through which, or building or structure in which, waste is deposited, disposed of, handled, stored, transferred, treated or processed; and
- b) any operation carried out or machinery or equipment used in connection with the depositing, disposal, handling, storage, transfer, treatment or processing referred to in clause (a); and
- c) notwithstanding clause (a) and (b), it does not include any product, returned to a manufacturer or supplier of the product for reprocessing, repackaging, or resale for any reason, including that the product, substance or organism is:
  - i) defective or otherwise not usable for its original purpose, or
  - ii) in surplus quantities but still usable for its original purpose,
- d) notwithstanding clause (c), it does not apply to Severely Toxic Waste, Hazardous Waste Chemicals or Manufacturing Intermediaries, Radioactive Waste or PCB Waste; and
- e) notwithstanding clause (a) and (b), it does not include the temporary storage of spent or surplus material inputs or by-products of a manufacturing use that are temporarily stored at a manufacturing facility until such time as they are removed from the facility for disposal.

"Wetlands" means lands that are seasonally or permanently covered by shallow water, as well as lands where the water table is close to or at the surface. In either case the presence of abundant water has caused the formation of hydric soils and has favoured the dominance of either hydrophytic plants or water tolerant plants. The four major types of wetlands are swamps, marshes bogs and fens.

Periodically soaked or wet lands being used for agricultural purposes, which no longer exhibit wetland characteristics, are not considered to be wetlands for the purposes of this definition.

"Woodlands" means treed areas that provide environmental and economic benefits to both the private landowner and the general public, such as erosion prevention, hydrological and nutrient cycling, provision of clean air and the long term storage of carbon, provision of wildlife habitat, outdoor recreational opportunities, and the substantial harvest of a wide range of woodland products. Woodlands include treed areas, woodlots or forested areas and vary in their level of significance at the local, regional and provincial levels.

"Zoned" means lands designated in a Zoning By-law.

## Implementation







#### 5.3 OFFICIAL PLAN MANAGEMENT

The Official Plan is the primary document setting out the direction and principles for the physical development of the City in the context of social, economic and environmental considerations. It is critical to review, update and consolidate the Official Plan to ensure its continued relevance and usefulness. It is in the interest of the City and community to possess a contemporary Official Plan.

#### Objective

To maintain a contemporary Official Plan which reflects community interests while fulfilling its primary role of directing the physical development of the City and accounting for social, economic, environmental and other relevant considerations.

#### **Policies**

- 5.3.1 The City shall undertake major or minor reviews of the Official Plan when considered desirable or in accordance with the *Planning Act*. Such reviews may include the following analysis: population and employment projections, degree of achievement of housing mix, density and intensification objectives, availability of infrastructure, other goals and objectives of this Plan.
- 5.3.2 The City shall review and monitor the Official Plan, in accordance with specific policies set out in the Plan, and shall amend, or modify, the objectives and policies of the Plan whenever it is deemed necessary to do so because of the changing social, economic, environmental or technical developments.
- 5.3.3 The City shall make an effort to annually incorporate amendments to the Plan in an unofficial Office Consolidation for the convenience of all stakeholders and the general public. All amendments will be incorporated into the Plan whenever it is comprehensively reviewed.

### 5.4 SECONDARY PLANS

Secondary Plans are land use, urban form, environmental, transportation and infrastructure policy plans for various neighbourhoods or districts of the City that indicate in greater detail than the Official Plan how the objectives, policies and land use designations of the Official Plan are to be implemented in a specific area.

#### Objective

To generate and maintain detailed Secondary Plans for all development areas within the City which conform to and implement the goals, objectives and policies of this Plan.

#### **Policies**





- 5.4.1 Secondary Plans and amendments to Secondary Plans form part of the Official Plan and will be subject to the same administrative and public involvement procedures as an Official Plan and are to be read in conjunction with all policies of the Official Plan, including interpretation and implementation provisions. Secondary Plans shall take the form of an amendment to the Official Plan and may be produced and consolidated as documentation separate from this Plan.
- 5.4.2 Secondary Plans shall conform to and be designed to implement the objectives, policies and land use designations of the Official Plan.
- 5.4.3 Without limiting the generality of this Section, Secondary Plans shall indicate the following:

### For predominantly residential areas

- (i) The overall capacity and density of development related to road and service infrastructure opportunities or constraints;
- (ii) The overall mix of housing including the forms and density of residential dwellings for the Secondary Plan Area;
- (iii) The location and area of community services based on an adequate assessment of community service needs;
- (iv) The location and area of open space, recreation facilities, school sites and conservation lands;
- (v) The location and area of commercial and industrial land uses;
- (vi) The conceptual alignment and right-of-way of the arterial and collector road network;
- (vii) Identification of environmental and other constraints to development and the manner in which environmental concerns will be addressed in the development of the secondary plan area:
- (viii) The population and employment projections for the Secondary Plan Area; and,
- (ix) Urban design guidelines and architectural control standards reflective of the intended residential character of the secondary plan area.

### 5.4.4 For predominantly industrial/commercial areas

- (i) The location of various types of industrial, commercial or related uses classified by general physical, functional and design characteristics;
- (ii) The location of Open Space lands;
- (iii) The location and area of commercial, community services and industrial land uses;







- (iv) The alignment and right-of-way of the arterial and collector road network, railroad main and spur lines, and major transportation features and public utilities;
- (v) Identification of environmental and other constraints to development and the manner in which environmental concerns will be addressed in the development of the secondary plan area:
- (vi) The overall transportation capacity and development density for the Secondary Plan Area; and,
- (vii) Urban design guidelines.
- 5.4.5 Where there is conflict or inconsistency between a provision in this Plan and a provision in a secondary plan (whether directly in the text or included by reference), the Official Plan shall prevail. When such a conflict is identified, Council shall direct staff to revise the secondary plan in a timely fashion to correct the conflict or inconsistency.
- 5.4.6 The City may require a variety of component studies to set out background information and documentation in support of the preparation of a Secondary Plan. Examples of background component studies which may be required in conjunction with the preparation of a Secondary Plan include, but are not limited to, the following: subwatershed management, public health transportation, commercial and industrial allocation, master open space and recreation, urban design and streetscape, heritage, servicing, financial and phasing, community services and residential and housing allocation.
- 5.4.7 In support of approval of a secondary plan for a new development area, and in addition to any subwatershed or environmental studies required by Section 5.4.6, the City shall require a study to address the cumulative impacts to private well supplies and/or the inclusion of policies pertaining to private well monitoring, protection and mitigation. The study or policies will consider and identify strategies to protect private wells and/or mitigate impacts that are to be implemented through the development approvals process. Private well monitoring, protection and/or mitigation will be continued through requirements or conditions at the secondary plan, community block plan and subdivision approval stages as appropriate.

Studies shall be completed in accordance with a term of reference satisfactory to the Region of Peel.

5.4.8 The City shall elicit the participation of benefiting landowners, the public and appropriate public or private agencies within the process of formulating a Secondary Plan. The City shall also endeavour to elicit the cooperation and involvement of adjacent municipalities, either on an overall basis or in the context of relevant secondary plan component





studies or subsequent implementation studies, to ensure coordination with respect to cross-boundary planning matters, such as transportation and sewer and water infrastructure, as appropriate. In particular, Secondary Plan Area 47 and the North West Brampton Urban Development Area require a viable long term transportation solution to provide sufficient transportation capacity to enable these areas to be fully developed for urban uses.

- 5.4.9 The City shall endeavour to consolidate and reformulate all Secondary Plans within the City to eliminate the continued use of portions of the dated Consolidated Official Plan of the City of Brampton Planning Area as Secondary Plans for certain areas and the associated documentation confusion pertaining to the Official Plan and Secondary Plans.
- 5.4.10 Schedule "G" to this Plan identifies areas for which Secondary Plans Areas which have been prepared or are proposed to be prepared. However, the City retains the flexibility in appropriate circumstances to prepare and adopt a Secondary Plan or an associated Official Plan Amendment for a portion of any such area or for an area combining all or portions of two or more such areas.
- 5.4.11 The documentation referenced as constituting a particular Secondary Plan in Part II of this Plan may consist of unrepealed portions of the 1978 Consolidated Official Plan of the City of Brampton Planning Area and amendments thereto, unrepealed chapters of Part IV of the 1984 Official Plan and amendments thereto, and chapters to Part II of the 1997 Official Plan and amendments thereto. These Secondary Plans are incorporated into and form part of the Official Plan.

Reference to any provision of an Official Plan or a secondary plan (whether directly in the text or included by reference) that is superseded by a more recently adopted equivalent provision shall be deemed to be a reference to the more recently adopted equivalent provision.

When provisions in a secondary plan refer to an apparently repealed provision or definitions in a repealed Official Plan (e.g. the 1984 Official Plan or the 1978 Consolidated Official Plan), the referenced provisions shall be considered to be an active and applicable part of the secondary plan, unless:

- (i) The referenced provision is in conflict with the current Official Plan; or
- (ii) It is evident that it was the intention of Council at the time of the repeal of the predecessor Official Plan that the referenced provision was not to be considered active and applicable for such secondary plan purposes in the future.

Brampton's City Council is ultimately responsible for interpreting the applicability of any such referenced provision.





5.4.12 Secondary Plan(s) shall be adopted for the applicable secondary plan areas shown on Schedule "G" prior to the approval and/or release of development applications which are determined to be premature or which may prejudice or negatively impact future development within the respective secondary plan areas.

5.4.13

OP2006-43

Secondary Plan(s) may be implemented through a requirement for the submission of Community Block Plans that shall facilitate a comprehensive planning approach for sub-areas in the secondary plans and may be prepared concurrently with Secondary Plans. The requirements for the preparation and approvals of Community Block Plans are set out in detail in Section 5.5 of this Plan.

#### 5.5 COMMUNITY BLOCK PLANS

Community Block Plans implement the policies of Secondary Plans and the recommendations of the subwatershed study on a sub area basis by co-coordinating completion of detailed environmental, servicing, transportation, and urban design and growth management analysis and approvals.

### **Objectives**

To utilize Community Block Plans to co-ordinate: the overall delivery of services and infrastructure, allocation of development priority, layout of arterial, collector and strategic local roads, and the location, configuration character, size and urban form of parks, institutional, commercial and industrial sites and layout/function of open space corridors, valley lands, woodlands and other natural features and functions, including storm water management.

### **Policies**

- 5.5.1 Community Block Plans and Community Block Plan Amendments shall be adopted for the applicable Block Plan Areas shown on Schedule "H" in accordance with the policies of this Section prior to the approval of development applications and/or release of development capacity. Despite this policy, block planning shall not be required for Block Plan Area 40-4.
- 5.5.2 Notwithstanding section 5.5.1, Community Block Plan Amendments shall not be required for Block Plan Areas shown on Schedule "H" as 2-1, 41-1, 41-2, 42-1, 45-1, 45-2 and 45-3. Only Council approval of these Block Plans shall be required.

OMB Order August 21, 2015 PL080248





- 5.5.3 Key elements of the Community Block Plan shall be incorporated into a Community Block Plan Amendment, which will form part of the Official Plan and Secondary Plan and will be subject to the same administrative and public involvement procedures as an Official Plan amendment. Community Block Plan Amendments shall take the form of an amendment to the Secondary Plan and may be produced and consolidated as a further Chapter to the Secondary Plan.
- 5.5.4 Without limiting the generality of this section, Community Block Plan Amendments shall include the following:
  - Articulate the community vision (overall urban form, character, connections and relationships between various components of the community)
  - Articulate/demonstrate the recommendations of the subwatershed study as it relates to the conservation and restoration of the natural heritage features and functions.
  - A community conceptual map (to include layout of the arterial, collector and local roads, transit routes, trails, development blocks, land use, community design elements, housing form, buffers, open space and stormwater management facilities).
  - A Block Plan Concept Plan, a Block Plan Principles document and a Block Plan Design Guidelines document will be required for submission. These are outlined in section 5.5.5 below.
  - Core infrastructure requirements.
  - Phasing and staging policies including establishing priorities and setting specific growth targets and limitations in accordance with Section 4.12.2.2.
- 5.5.5 In considering Community Block Plan Amendments, the City will prioritize block plan areas for approval and development in a manner that implements the growth target and limitations in Section 4.12.2.2.
- 5.5.6 Community Block Plans which will form the basis of Community Block Plan Amendments will be developed on the basis of the following process:
  - Identify the required background studies and sufficiently advance the necessary research such that a community block plan concept can be developed based on a comprehensive understanding of key structural requirements such as the community design vision, details of transportation infrastructure including the layout of the arterial, collector

OP2006-43 Section 5.5.6

### Implementation



roads; requirements associated with protecting natural features and functions including identifying open space and storm water management blocks; other key elements of the community structure such as servicing requirements and school locations.

- Prepare a draft Community Block Plan Amendment incorporating the elements identified in Section 5.5.3.
- Undertake comprehensive consultation with the City, relevant agencies, landowners and the public regarding the emerging Community Block Plan and draft Community block Plan Amendment including addressing the notification and statutory public meeting requirements associated with an Official Plan amendment.
- Finalization and the obtaining of necessary approvals for component studies required by the City in accordance with Section 5.5.5.
- Undertake and finalize the detail necessary to meet the requirements of a complete Community Block Plan in accordance with these policies.
- Obtain approval of the final Community Block Plan and Community Block Plan Amendment by the City.
- 5.5.7 The City will require a variety of component studies and agreements to set out background information and documentation in support of the content of a Community Block Plan. Examples of background component studies and agreements which may be required in conjunction with the preparation of a Community Block Plan include, but are not limited to the following:
  - Environmental Impact Studies/Implementation reports;
  - Functional servicing reports;
  - Detailed Community Design Guidelines document scoped to unique qualities of the Community Block Plan area including architectural and landscape guidelines to provide standards for development and site plan applications in terms of urban form, character, massing and materials;
  - Preliminary noise assessment;
  - Transportation impact study including transit;



OP2006-43 Section 5.5.7

Implementation



- Phase 1 archaeological study and heritage impact statement;
- Growth Management Analysis;
- Staging and sequencing analysis;
- Landowner Cost Sharing Agreement(s);
- Spine Servicing Agreements, where applicable; and
- Agreements for the Single Source Delivery of Development Charge Funded Road Infrastructure, where applicable.
- 5.5.8 In support of approval of a community block plan for a new development area, the City shall require private well monitoring, protection and/or mitigation strategies to be carried out in order to address the cumulative impacts of development on private well supplies. The monitoring, protection and/or mitigation strategies will be completed in accordance with terms of reference satisfactory to the Region of Peel and will build on any studies initiated during the preparation of secondary plans.
  - (i) The obligation for well monitoring, protection and/or mitigation shall be shared among the development proponents within a community block plan in accordance with a landowner cost sharing agreement as required by Section 5.5.6 or in an alternative satisfactory arrangement.
  - (ii) The well monitoring and associated well protection and/or mitigation strategies shall be utilized and refined at a site specific scale as part of individual subdivision approvals.
  - (iii) The requirements for private well monitoring, protection and/or mitigation shall be completed or addressed prior to subdivision approvals being granted.
- 5.5.9 The Block Plans must ensure that new neighbourhoods and communities in Brampton are developed in a manner that will address the principles of sustainability such as providing a mix of uses, a variety of housing forms, walkable communities, transit supportive densities and designs, attention to detail in the design of the public realm, and respecting natural and cultural heritage. Consistent with these principles of sustainability, Block Plans must be developed in accordance with the Development Design Guidelines including the provisions of the following elements:

## Implementation



- Community structure an integrated community structure with balanced land uses;
- Arterial, Collector and other essential roads using Cost Sharing Agreement or other mechanisms to ensure that the City can readily acquire the associated rights-of-way based on available compensation mechanisms at no added cost to the City;
- Open space system an interconnected system of open space, natural features and multi-use trails;
- Street network a hierarchical, efficient and functional street network which supports the community structure which facilitates movement through the community and reinforces the character of the community and which facilitates the effective delivery of transit services;
- Streetscapes which reinforce the street network and provide an attractive public domain for the life of the community;
- Edges and gateways treatment of the community edges and gateways which promote the character and identity of the community, signal major entrance points into the community and provide appropriate interfaces to its surrounding context;
- Site planning and built form which supports the community structure, area character, proposed built form including architectural theme, building placement, massing architectural details materials and colours, promotes visually attractive streetscapes, reinforces pedestrian scaled environments and appropriate relationships between the public and private realm.
- 5.5.10 Schedule "H" to this Plan identifies areas for which Community Block Plans and Community Block Plan Amendments have been prepared or are proposed to be prepared. However, the City retains the flexibility in appropriate circumstances to prepare and adopt a Community Block Plan or an associated Official Plan Amendment for a portion of any such area or for an area combining all or portions of two or more such areas. The primary criteria for determining these sub areas are:
  - Design configurations and intentions;
  - Size/area:
  - Natural existing features/environmental consideration;
  - Land use designations;
  - Road systems;
  - Land ownership; and,
  - Servicing requirements.







OP2006-174

- 5.5.11 Community Block Plans and Community Block Plan Amendments will conform to and be designed to implement the objectives, policies and land use designations of the Official Plan and Secondary Plan.
- 5.5.12 Approved supporting studies for the Community block Plans may replace, or may only need to be supplemented by, individual studies submitted in conjunction with applications for plans of subdivisions. Development approvals will generally be refused until a Community Block Plan is approved by City Council.

5.5.13 The City may require, in conjunction with the formulation of a Secondary Plan, a Community Block Plan or the processing of any development application, a tertiary plan for any specific or defined group of development sites to guide subsequent zoning or site plan approvals.

#### 5.6 SUBDIVISION APPROVAL

Pursuant to Section 51 of the *Planning Act, 1990*, the City shall ensure through the subdivision approval process that a high standard of orderly development is achieved in accordance with the policies of this Plan and any applicable Secondary Plan and Block Plan. With respect to draft and final approvals of subdivision plans and condominium plans, and the administration of reviews and approvals thereof, the Region of Peel has delegated this authority to the City by By-law 86-96.

The subdivision approval process can be lengthy and complicated because of the number of participating agencies and their areas of interest. It is in the City's interest to simplify this process to the extent practical given a legislative framework and operational procedures.

#### Objective

To ensure a high standard of orderly development through an effective and efficient subdivision approval process.

#### **Policies**

- 5.6.1 The Subdivision Plan Approval process and Subdivision Agreements pursuant to Section 51 of the *Planning Act* will be administered by the City to ensure that the policies of the Official Plan and Secondary Plans are complied with and that a high standard of layout and design is maintained in areas experiencing development.
- 5.6.2 The City shall recommend for approval only those plans of subdivision which comply with provisions of the *Planning Act* and the policies of the Official Plan, Secondary Plans and Block Plans including policies respecting phasing, the provision of adequate services and the maintenance of a sound financial City position.

## Implementation





- 5.6.3 The City shall endeavour to implement subdivision approval processing improvements as practical and possible given legislative and operational frameworks.
- 5.6.4 The City may withhold draft plan of subdivision approval pending the approval of the Community Block Plan, the associated background components studies, including the detailed community design guidelines in accordance with the requirements of Section 5.5 of this Plan.
- As a condition of draft approval, assurances in the form of certification by a qualified professional shall be submitted to the Region of Peel in accordance with the Region's Guidelines for Clearance of Standard Draft Conditions for New Developments on Municipal Services and verifying that the terms of reference for private well monitoring and well protection/mitigation for the community block plan associated with the subdivision have been satisfied and that adequate mitigation strategies are in place.

#### 5.7 SITE PLAN CONTROL

Pursuant to Section 41 of the *Planning Act, 1990*, the City may establish areas or forms of development subject to site plan control approval. Such controls require the submission and approval of plans and drawings setting out the physical manifestation of a development and the facilities or works associated therewith including road widenings. Site plan agreements ensure a legal obligation to develop a property in accordance with approved plans. To facilitate the expeditious processing of site plan approvals, the City may provide site plan approval and urban design guidelines setting out basic procedures and considerations with respect to these issues.

#### Objective

To employ site plan control as an effective means to ensure high quality development.

#### **Policies**

- 5.7.1 The whole of the City of Brampton Planning Area is designated as a site plan control area.
- 5.7.2 The City may control the provision and maintenance of certain site-related facilities and works associated with defined types of development or redevelopment through the mechanism of site plan agreements pursuant to Section 41 of the *Planning Act*, and in accordance with the policies of this Plan.





OP2006-107

## Implementation

- 5.7.3 The site plan control by-law of the City may specify those forms of development which are subject to site plan control. Unless otherwise specified by amendment to the site plan control by-law or as a condition of development approval, the following types of development may generally be undertaken without the approval of plans and drawings otherwise required under Section 41 of the *Planning Act*:
  - (i) Any building or structure designed and used or be used as:
    - a single family detached dwelling;
    - a semi-detached dwelling;
    - a duplex dwelling;
    - a triplex dwelling;
    - a multiple family dwelling containing less than 5 dwelling units; and,
    - a residential building containing less than 5 street townhouse dwelling units;
  - (ii) A building or structure accessory to a residential building containing less than 5 dwelling units; and,
  - (iii) Any building or structure used or to be used directly in connection with a farming or agricultural operation.
  - (iv) For any building to be used for residential purposes containing less than twenty-five dwelling units, in the whole or any part of the designated site plan control area, the City may require drawings showing plan, elevation and cross-section views.
- 5.7.4 The Major Arterial, Minor Arterial and Collector Roads that require widening are those ones shown on Schedule "B1" to this Plan for which the width of the existing right-of-way is less than the width required for that right-of-way, as shown on Schedule "B1" to this Plan.
- 5.7.5 The Local Roads that require widening are all such roads of which the width of the existing right-of-way is less than the width required for that type of road by the transportation policies of this Plan, by the provisions of the applicable Secondary Plan, or by the need to conform to adjacent registered plans of subdivision.
- 5.7.6 The extent of highway widening that may be required as a condition of site plan approval shall be in accordance with the transportation policies of this Plan, the applicable policies of the relevant Secondary Plan and the following:
  - (i) The maximum required widening for the Major Arterial, Minor Arterial and Collector Roads shall be the difference between the width of the existing right-of-way and the width required for that right-of-way, as shown on Schedule "B1" to this Plan.





(ii) The maximum required widening for Local Roads shall be the difference between the width of the existing right-of-way and the width required for that right-of-way by the transportation policies of this Plan, by the provisions of the applicable Secondary Plan, or to conform to road right-of-way in adjacent registered plans of subdivisions.

#### 5.7.7 Site Plan Control in Older Mature Neighbourhoods

A scoped site plan control process, as specified in the Site Plan Control By-law, may be used to implement, in part, the policies for Older, Mature Neighbourhoods.

The scoped site plan process will only assess building massing, scale, siting, height, coverage, setbacks and architecture, and landscaping and fencing on the lot.

The scoped site plan control for Older, Mature Neighbourhoods is intended to apply to proposals for new or replacement single detached dwellings that are 50 square metres gross floor area or greater, and to building additions to single detached dwellings that are equal or greater than 50 square metres gross floor area.

#### 5.8 ZONING BY-LAWS

The Comprehensive Zoning By-Law is an effective means for a municipality to regulate development. The document prescribes permitted land uses in various zones and associated requirements such as setbacks, parking, etc. The City has consolidated the four zoning by-laws of the former Town of Brampton, Township of Chinguacousy, Township of Toronto Gore and Town of Mississauga into the Comprehensive Zoning By-law 2004.

### Objective

To utilize the comprehensive zoning by-law as an effective and efficient control mechanism to regulate land use and development.

#### **Policies**

- 5.8.1 Zoning By-laws pursuant to Section 34 of the *Planning Act, 1990*, will be enacted to regulate the use of land and the character, location and use of buildings and structures in accordance with the policies of this Plan.
- 5.8.2 Although it is intended that all lands in the City of Brampton will eventually be rezoned to conform with the land use designations in the

OP2006-107







Official Plan and Secondary Plans, Council may intentionally retain existing zoning for a lower order of use than designated in the Official Plan, until appropriate standards and adequate services can be assured.

5.8.3 Detailed Zoning By-laws incorporating specific plans and conditions agreed to by the City and a developer of medium and high density residential or non-residential uses may be adopted as an adjunct to Subdivision Agreements, Rezoning Agreements or Site Plan Agreements to achieve superior standards of development and to help realize the policy intent of this Plan.

#### 5.9 HOLDING BY-LAWS

The City may enact zoning by-laws incorporating holding provisions which specify the use to which lands, buildings or structures may be put until such time when the holding designation is removed by amendment to the zoning by-law. The City may use such methods for any number of appropriate instances, including, for example, reserved place of worship sites and the phasing of development. Such holding provisions will be identified by the symbol (H) following the applicable zone category (i.e. RIA (H)).

### Objective

To utilize, where appropriate, holding provisions within a Zoning By-law to control the timing of development.

### **Policies**

- 5.9.1 The City, where appropriate, will utilize a holding provision in a Zoning By-law, pursuant to Section 36 of the *Planning Act, 1990*, to specify the ultimate use of lands which are contemplated for eventual development or redevelopment, but which are not suitable for immediate development until certain services are provided or certain matters appropriately resolved. Such holding provisions shall assist Council in achieving its specific planning objectives, and ensure that development or redevelopment proceeds in accordance with the policies and criteria of this Plan. The holding provision will be identified by the symbol "H" in the zoning by-law, and may be used under one or more of the following circumstances, but not limited thereto:
  - (i) When development or redevelopment is anticipated in accordance with the provisions of this Plan, but where the details of such development have not been determined;
  - (ii) When land assembly is required to permit orderly development or redevelopment;
  - (iii) If the level of physical or community services and infrastructure is not adequate to support the ultimate use, but such services

OP2006-044

## Implementation



OP2006-009

- will be provided in accordance with the relevant provisions of this Plan;
- (iv) Where environmental constraints currently preclude development or redevelopment without appropriate mitigative measures; and
- (v) Where regulatory approvals are required from another level of government, as provided for in the policies of this Official Plan.

5.9.2 The zoning by-law incorporating holding provisions shall specify the interim land uses to be permitted, the conditions for removal of the holding provision, and any regulations applying to the lands during the time the holding provision is in place. The City may enact a by-law to remove the holding symbol when all the conditions set out in the holding provision have been satisfied, permitting development or redevelopment in accordance with the zoning category assigned.

#### 5.10 TEMPORARY USE BY-LAWS

Temporary use by-laws are zoning by-laws which permit the use of land, buildings or structures for a limited period of time.

### Objective

Where appropriate, the City shall use temporary use provisions in a zoning by-law to recognize short term uses of land, buildings or structures.

### **Policies**

- 5.10.1 The City may enact temporary use by-laws for renewable periods of not more than 3 years, permitting the use of land, buildings or structures on a temporary basis. The provisions of Section 39 of the *Planning Act, 1990*, regarding the enactment and subsequent extensions to such by-laws shall apply.
- 5.10.2 The City shall, in considering the enactment of a temporary use by-law, be satisfied that:
  - The proposed temporary use does not create or aggravate any situation detrimental to adjacent complying uses;
  - (ii) The temporary use does not adversely affect surrounding uses in terms of air pollution, odour, noise, light or traffic generation;
  - (iii) The temporary use does not interfere with the development of adjacent areas that are developing in accordance with this Plan;



Implementation
City of Brampton Official Plan 2006

September 2020 Consolidation



- (iv) Adequate provision will be made for off-street parking and loading facilities; and,
- (v) The temporary use does not create a service demand that the City and other relevant public authorities cannot fulfill.
- 5.10.3 Temporary Use by-laws may be passed without the necessity of amending this Plan provided the use is a temporary one which utilizes largely existing or temporary buildings and structures and does not require the extensive construction of permanent buildings or structures or, the significant alteration of the land to accommodate the temporary use.
- 5.10.4 Upon the expiry of the time period(s) authorized by a temporary use bylaw, the use of land, buildings or structures that were permitted under such a by-law shall cease to exist and shall not be considered nonconforming within the context of the *Planning Act* or this Plan.

#### 5.11 INTERIM CONTROL BY-LAWS

An interim control by-law is a mechanism by which certain uses may be prohibited for a limited time period to permit the completion of planning studies relating to general or specific issues.

### Objective

To enact, when appropriate, interim control by-laws which provide a reasonable opportunity to conduct planning policy studies.

### **Policies**

5.11.1 The City, when Council has directed by resolution the need for a planning policy study, may effect an interim control by-law prohibiting the use of land, buildings or structures within the City or certain areas thereof. The provisions of Section 38 of the *Planning Act, 1990*, regarding the enactment and extension of interim control by-laws shall apply.

#### 5.12 DENSITY BONUS BY-LAW or DENSITY TRANSFERS

The *Planning Act* permits municipalities to authorize density bonuses on specific sites in exchange for such facilities, services or matters as are set out in a zoning by-law. The use of density bonusing is subject to the Official Plan containing provisions relating to this regulatory mechanism.

### Objective

To authorize, when appropriate, the selected implementation of density bonus provisions for the increased height and density of development otherwise permitted in the applicable zoning by-law for the purpose of securing amenities, features or infrastructure for public benefit.





#### **Policies**

- 5.12.1 Pursuant to Section 37 of the *Planning Act, 1990*, the City may enact a zoning by-law authorizing increases in height and density of development otherwise permitted in the by-law in exchange for such facilities, services or matters as set out in such a by-law.
- 5.12.2 Authorized increases in height and density shall not result in a scale or intensity of development which is inappropriate for the host neighbourhood or which would exceed the capacity of available community and physical services within the area subject to density bonuses.
- 5.12.3 In considering any application for height and density bonusing, the following facilities, services and other matters, among other items, may be exchanged for density bonusing provisions:
  - (i) Road network, traffic or transit improvements;
  - (ii) Superior architectural design;
  - (iii) Streetscape improvements and gateway enhancements;
  - (iv) Daycare facilities;
  - (v) Recreation and other community service or open space facilities;
  - (vi) Preservation of environmental features; and,
  - (vii) Heritage conservation.
- 5.12.4 Any facilities, services or matters obtained through density bonusing provisions shall be logically applied to areas impacted by bonusing provisions so that the impacted community realizes benefits obtained through density bonusing.
- 5.12.5 Bonusing provisions shall not be applied for any facilities, services or matters to which the City is entitled to obtain through the City of Brampton Official Plan, the *Planning Act* or any other legislative authority.
- 5.12.6 The site specific zoning by-law amendment passed pursuant to Section 34 of the *Planning Act* which permits the increased height and density for any particular development shall describe the facilities, services or matters which are being exchanged for the authorized increases in height and density.
- 5.12.7 The proponent or landowner will be required to enter into an agreement with the City, pursuant to Section 37 of the *Planning Act* which will address the implementation of the density bonusing provisions. Such







agreement shall be registered against the title of the lands to which it applies.

5.12.8 The City may develop bonusing policies on a City wide, area specific or site specific basis. Bonusing policies developed for specific sites or areas of the City shall be included in relevant Secondary Plans in accordance with the policies of this Plan, and shall specify the amount of additional height and density to be permitted in return for public benefit received.

### 5.13 COMMUNITY IMPROVEMENT

- 5.13.1 Pursuant to Section 28 of the *Planning Act*, 1990, the City may designate, by by-law, a Community Improvement Project Area and adopt a Community Improvement Plan for the planning, replanning, design, redesign, resubdivision, clearance, development, reconstruction and rehabilitation, or any of them, of selected areas of the City.
- 5.13.2 In designating a Community Improvement Project Area, the following shall be taken into consideration:
  - (i) Whether, in the opinion of Council, the community improvement of the proposed project area is desirable because of age, dilapidation, overcrowding, faulty arrangement, unsuitability of buildings or any other environmental, social or community economic development reason;
  - (ii) The importance of the proposed area to the overall social and economic health and integrity of the City;
  - (iii) The degree of intervention or assistance required to stimulate rehabilitation and redevelopment to establish and maintain the health of the proposed area; and,
  - (iv) The likelihood that such intervention or assistance will achieve the desired result.
- 5.13.3 In preparing a Community Improvement Plan, Council may:
  - (i) Provide guidelines for the expenditure of public funds in the form of grants or loans for community improvement activities including clearance, development or redevelopment;
  - (ii) Support efforts and provide guidance for the rehabilitation and redevelopment of existing buildings and structures;
  - (iii) Upgrade the existing level of municipal services for the purpose of stimulating private investment;









- (iv) Acquire, hold, clear, grade or prepare land for community improvement;
- (v) Construct, repair, rehabilitate or improve buildings on municipal land in the community improvement project area in conformity with the community improvement plan and sell, lease or dispose of such buildings;
- (vi) Sell, lease or dispose of municipal land in the community improvement project area for use in conformity with the community improvement plan; and,
- (vii) Provide grants, loans or tax assistance to owners, tenants and their assignees of lands and buildings within the community improvement project area to pay for the cost of rehabilitating lands and buildings in accordance with Section 28(7) of the *Planning Act* and Section 365.1 of the *Municipal Act*, 2001.
- 5.13.4 Where Council is satisfied that a Community Improvement Plan has been carried out, it may, by by-law, dissolve the Community Improvement Project Area.

#### 5.14 MINIMUM MAINTENANCE AND OCCUPANCY BY-LAW

Pursuant to Section 15.1 of the *Building Code Act, 1992*, the City may enact a by-law for prescribing maintenance and occupancy standards for property within the City. The by-law may also require the repair and maintenance of a property to conform to the standards of the by-law. This by-law is administered by the City's Corporate Services.

#### Objective

To enact and enforce a maintenance and occupancy by-law which ensures a minimum level of property standards within the municipality.

### **Policies**

- 5.14.1 The City shall retain and revise its Minimum Maintenance By-law which prescribes standards for the maintenance and occupancy of properties within the City.
- 5.14.2 The City may require that properties which do not conform to the Minimum Maintenance By-law be repaired and maintained to standard or shall prohibit occupancy of such property or order the site to be cleared of all structures and debris and left in a graded and levelled condition. In accordance with the *Building Code Act, 1992*, the City may demolish or repair the offending property without compensation to the owner or occupant.





5.14.3 In accordance with the provisions of Section 32 of the *Planning Act*, the City may extend grants or loans to the owners of property not in compliance with the Minimum Maintenance By-law to facilitate the repair of the property. Loans are repayable in accordance with the *Planning Act*.

### 5.15 COMMITTEE OF ADJUSTMENT

Pursuant to Section 44 of the *Planning Act, 1990*, the City may appoint a Committee of Adjustment. The role of this Committee is to authorize minor variances to the provisions of a Section 34 (Zoning) by-law or a Section 38 (Interim Control) by-law. The Committee of Adjustment may also authorize the extension or enlargement of legal non-conforming uses and interpret the permitted use provisions of a zoning by-law. Operating procedures of the Committee of Adjustment are governed by the provisions of Section 45 of the *Planning Act*.

### Objective

Appoint and empower a Committee of Adjustment to evaluate and rule on zoning matters pursuant to their legislative authority under Section 45 of the *Planning Act*.

### **Policy**

5.15.1 The Committee shall be guided by the provisions of the *Planning Act* and by the policies of this Plan when deliberating on applications.

#### 5.16 LAND DIVISION

In accordance with Section 56 of the *Planning Act, 1990*, the City appoints a Committee of Adjustment to administer the authority to grant consents within the City of Brampton. The subdivision of land by consent is typically used for the creation of single lots within rural areas or for infilling situations within the urban area. Sections 50 and 53 of the *Planning Act* set out the framework in which the procedure of subdividing land by consent is administered. In considering applications for consent, the Committee of Adjustment must have regard for the matter to be given consideration in the evaluation of draft plans of subdivision, as set out in Section 51(4) of the *Planning Act*.

#### Objective

To provide for the orderly creation of a limited number of lots in appropriate locations by the Committee of Adjustment, in accordance with the severance policies of the Official Plan.

### **Policy**





5.16.1 In the consideration of consent applications, the Committee of Adjustment shall be guided by the policies of this Plan, the provisions of the *Planning Act* and any other relevant matters.

#### 5.17 CONSENT POLICY

#### **General Policies**

- 5.17.1 Consents will only be considered when it is clearly not necessary in the public interest that a plan of subdivision be registered.
- 5.17.2 Consents must comply with any relevant provisions of this Plan.
- 5.17.3 In the case of a non-conformity with the approved Zoning By-law, it is advisable that a zoning amendment application or variance application be filed with the City of Brampton concurrently with a consent application with the Committee of Adjustment.
- 5.17.4 The proposed size, shape and use of the severed land must be compatible with the present and potential parcels and uses in adjacent areas.
- 5.17.5 Consents must be serviced by public water and sanitary sewers or evidence must be provided of other sanitary waste treatment facility, as approved by the Medical Officer of Health and of other adequate potable water supply, except where the consent is acquired by a Conservation Authority for conservation purposes, or the consent is for the purpose of a public or private utility installation. Areas serviced by the South Peel Water and Sewer Scheme shall utilize these services when consents are considered.
- 5.17.6 The Ministry of Natural Resources or the Conservation Authority and the Ministry of Agriculture, Food and Rural Affairs shall be consulted with respect to applications in areas covered by their jurisdictions.

#### General Conditions and Criteria

5.17.7 If a septic tank is required, evidence must be produced from the Building Division of Planning, Design and Development Department before the consent is granted, that the parcel resulting from the consent is of adequate size and the soil conditions are suitable for the successful construction and operation of the septic tank system. If a well is required, the applicant must provide evidence to the Ministry of the Environment that the parcel resulting from the consent is adequate for the proposed use. Finalization of the consent is subject to approval by the Ministry of the Environment.





- 5.17.8 The size of any parcel created by a consent should be appropriate to the use proposed.
- 5.17.9 Where a parcel of land resulting from a consent is to be used for residential purposes, the frontage shall be equal to approximately one-half the depth.
- 5.17.10 A parcel created by consent should have similar lot depth and shape as adjoining lots, where appropriate.
- 5.17.11 The permitted structure should be subject to an appropriate setback from the boundary of a public road, to minimize the impact of traffic upon the privacy areas.
- 5.17.12 The comments of the City of Brampton, the Region of Peel, or the Ministry of Transportation, where applicable, should be obtained as to the adequacy of site lines in the vicinity of the application and as to whether or not road widening are required.
- 5.17.13 Each new lot created is to front on an existing public highway or street, except where the consent is acquired by a Conservation Authority for conservation purposes, or the consent is for the purpose of a public or private utility installation.
- 5.17.14 The creation of new lots located totally in flood susceptible areas will not be permitted.
- 5.17.15 Despite Sections 5.17.4, 5.17.8 and 5.17.10 of this plan, consent-to-sever applications shall be discouraged within the Central Area Mixed -Use and Medium and Medium-High/High Density designations of the Downtown Brampton and Queen Street Corridor Secondary Plans except to facilitate land assembly.

#### Specific Provisions for Urban Use Designations

- 5.17.16 Consent applications in respect of land within the urban use area and designated for urban use, as shown on Schedule "A" and situated within or adjacent to developed urban areas shall be considered and may only be granted:
  - (i) In light of the policies of this Plan and the preceding general consent policies;
  - (ii) Only when it is clearly not necessary in the public interest that a plan of subdivision be registered according to the criteria in subsection 5.17.17 following; and,





- (iii) If the general conditions and criteria of this section are complied with.
- 5.17.17 A plan of subdivision will not be considered necessary if the following conditions and criteria are satisfied:
  - (i) The consent is for the purpose of infilling within the developed urban area and would not extend the urban use area as shown on Schedule "A";
  - (ii) No major extension or expansion of physical services will be required;
  - (iii) The lands front on an existing public highway or street;
  - (iv) The ultimate development of the entire holding will not require the creation of a new public highway or street;
  - (v) The creation of new building lots will not have an adverse effect on the character of the surrounding area or on traffic circulation;
  - (vi) Only three (3) or less new lots, in addition to the residual parcel, will be created, unless necessary for the proper and orderly development of the municipality; and,
  - (vii) No consent will be granted until the City is satisfied that approval of the application will not adversely affect the ultimate development pattern of the entire holding.
- 5.17.18 Consent applications in respect of land designated for urban use which is not yet developed or developing for urban uses shall be considered and may only be granted:
  - (i) In light of the policies of this Plan and the general consent policies of this subsection;
  - (ii) Only when it is clearly not necessary in the public interest that plan of subdivision be registered, according to the criteria in subsection 5.16.17;
  - (iii) If the general conditions and criteria of this subsection are complied with; and,
  - (iv) The following conditions and criteria are satisfied:
    - A parcel created by consent shall be so located relative to the agricultural remainder such that it does not interfere with the agricultural use;
    - b) The resulting parcel from a residential consent should generally be not more than 0.8 hectares (2 acres) in size;





- c) Where a conveyance is approved on a Provincial Highway, Regional Road or Local Road, access to it may be limited by a 0.3 metre reserve along the road frontage;
- d) No more than two consent per 40.5 hectare (100 acre) original farm half lot shall be permitted even if the proposed consent complies with all of the preceding policies and criteria. Past and future conveyances for public purposes and for private utility installations shall not be considered in determining the number of conveyances permitted per each 40.5 hectare (100 acre) original farm lot;
- e) There shall be no transfer of the number of consents permitted from one 40.5 hectare (100 acre) half lot to another 40.5 hectare (100 acre) half lot; and,
- f) Notwithstanding paragraphs (i) and (iv) above, when two or more farms are amalgamated and an existing house, other than a mobile home, becomes surplus to the needs of the farmer owning the newly amalgamated farm, the land upon which this house is located may be considered for severance.
- 5.17.19 For provisions relating to lands located within Estate Residential or Village Residential areas, refer to the policies of the Residential section of this Plan.

#### 5.18 LEGAL NON-CONFORMING USES

Non-conforming uses are continued or established in a fashion which do not comply with the provisions and policies of the applicable Comprehensive Zoning By-law. Legal non-conforming uses are legally established prior to and continue beyond the enactment or adoption of the Zoning By-law to which the use is in contravention of.

#### Objective

To provide for the continued operation of legal non-conforming uses which in the long term will be discontinued or relocated to permit such lands to be used in conformity with the applicable land use documents.

#### **Policies**

- 5.18.1 Uses which are not in conformity with the Zoning By-law shall be encouraged to relocate or redevelop so that the subject land may be used in conformity with the provisions of the Comprehensive Zoning By-law 2004.
- 5.18.2 Applications for the extension or enlargement of a non-conforming use in specific situations to avoid undue hardship will be considered by the





Committee of Adjustment in accordance with Section 45 of the *Planning Act*, R.S.O., 1990, c.P. 13,as amended.

- 5.18.3 When commenting on an application for the extension or enlargement of a non-conforming use by the Committee of Adjustment, the City may consider the desirability and feasibility of acquiring the property concerned, and of holding, selling, leasing, or redeveloping it in accordance with the provisions of the *Planning Act*. Consideration will also be given to the possibility of re-establishing the use in a location consistent with the policies of this Plan.
- 5.18.4 When commenting to the Committee of Adjustment, the City shall be reasonably satisfied that the following requirements will be addressed prior to recommending approval of an application for the extension or enlargement of a non-conforming use:
  - (i) The proposed extension or enlargement will not unduly aggravate the situation created by the existence of the use;
  - (ii) The proposed extension or enlargement represents a reasonable increase in the size of the non-conforming use;
  - (iii) The characteristics of the existing non-conforming use and the proposed extension or enlargement will be examined with regard to impacts from noise, vibration, fumes, smoke, dust, odour, lighting, and traffic generation;
  - (iv) The host neighbourhood and adjacent uses will be afforded reasonable protection by the provision of landscaping, buffering or screening; appropriate setbacks for buildings and structures; and devices and measures for reducing nuisances;
  - (v) Adequate provisions will be made for off-street parking and loading facilities;
  - (vi) All municipal services such as water, sewage and roads are and will continue to be adequate, and,
  - (vii) The application is referred to municipal departments and other appropriate agencies which may be concerned or affected for information reports on relevant considerations before making a decision.
- 5.18.5 In certain instances, uses have been established for many years in conformity with longstanding plans or zoning by-laws which have only recently been altered, and extensive development has been permitted on the basis of specific site plan by-laws which no longer conform, in all aspects, to the Official Plan or a Secondary Plan. In cases such as these, it may be desirable for Council to pass by-laws for such purposes, provided that the following matters are given due consideration:



Implementation
City of Brampton Official Plan 2006
September 2020 Consolidation



- (i) the proposed zoning is considered in relation to the economic life of the use;
- (ii) the proposed zoning will not aggravate the situation caused by the existence of the use in regard to the general principals and policies of this Plan; and,
- (iii) the proposed zoning will not create or cause an increase of nuisance factors such as noise, vibration, fumes, smoke, dust, odours, lighting, or traffic so as to result in the incompatibility of the use with the host neighbourhood.

#### 5.19 DEMOLITION CONTROL

5.19.1 The City may enact a by-law creating an area or areas of demolition control as authorized by Section 33 of the *Planning Act* if and when it appears that premature demolition of residential buildings may occur.

#### 5.20 CENTRAL AREA REVITALIZATION

The City has taken efforts to promote and facilitate revitalisation initiatives in the Central Area. Formal documentation dates back to the Four Corners Revitalization Study of 1981 and includes the designation of the City core as a Community Improvement Area in 1984, the implementing Brampton Central Secondary Plan (1985) and related documentation, the C.A.U.S.E. report of 1986 and more recently, the initiation of the Brampton Central Area Plan Review.

The Brampton Central Area contains three transit supportive precincts including the Downtown Core, the Queen Street Corridor between Kennedy and Bramalea Road and the Bramalea City Centre in the east. The general objective for the Central Area is to allow for the intensification and redevelopment of the area for residential, office, restaurant, community, entertainment and institutional activities.

#### **Policies**

- 5.20.1 The City may make use of the following, and any other applicable legislation or programs, to implement objectives and policies for Central Area redevelopment and revitalization:
  - (i) The Downtown Business Improvement Area established pursuant to Section 361 of the *Municipal Act*;
  - (ii) The Downtown Brampton Development Corporation established pursuant to Ontario Regulation 168/03 as amended;
  - (iii) The Ontario Heritage Act, and,





- The Demolition Control provisions of Section 33 of the Planning Act.
- 5.20.2 The City may establish Development Permit System Areas within all or part of the Central Area pursuant to Section 70.2 of the Planning Act. The overall intent of establishing such Development Permit System Areas is:
  - to shorten review times, add flexibility to and simplify the regulatory environment where possible
  - establish a comprehensive planning policy basis for the future development and redevelopment and protection of lands within the Central Area of the City of Brampton

Detailed policies regarding the establishment of Development Permit System Areas shall be contained within the applicable Secondary Plan in

the Central Area.

#### 5.21 PARKLAND DEDICATION

#### Objective

To acquire, through the development process and other methods as appropriate, an inventory of parkland to satisfy the active and passive recreational and leisure needs of all Brampton residents.

#### **Policies**

- 5.21.1 Pursuant to Sections 42, 51.1 and 53 of the Planning Act, R.S.O. 1990, c. P. 13 as amended, the City, as a condition of development or redevelopment or subdivision approval or consent, shall require the conveyance of parkland, or cash in lieu thereof, at the rate of:
  - For residential purposes: 5% of the land being developed or 1 hectare per 300 dwelling units, which ever is greater;
  - For commercial or industrial purposes: 2% of the land being developed; and,
  - For all other purposes: 5% of the land being developed.
  - As a condition of approval, Council may from time to time, offer reductions to these rates to encourage economic development within defined areas of the City or to meet other objectives. The policies relating to these reductions are detailed in Section 5.22.

PL121100 December 4, 2015

OP2006-094





• If cash in lieu is required where the conveyance of parkland has been calculated at the rate of 1 hectare per 300 Dwelling Units, then the cash in lieu payable shall be calculated using a rate of 1 hectare per 500 Dwelling Units, unless a payment in lieu has been made or arrangements that are satisfactory to the City have been made prior to July 1, 2016, in which case the rate of 1 hectare per 300 Dwelling Units shall be used.

5.21.2 Land required for park purposes in accordance with the policies of this Plan will be acquired by use of:

#### OP2006-094

- (i) Parkland dedications as a condition of subdivision approval or as a condition of development or redevelopment;
- (ii) Funds allocated in the City budget from general revenue or development charges capital contributions;
- (iii) Money received for park purposes as a condition of approval of consents or in lieu of required land dedications;
- (iv) Lands bequeathed to the City for park purposes by corporations, agencies or individuals; and,
- (v) Leases and agreements to use certain lands for park purposes.
- 5.21.3 The City shall enact and administer a by law pursuant to Sections 42, 51.1 and 53 of the *Planning Act, R.S.O. 1990*, c. P. 13 as amended to require a parkland dedication, or cash-in-lieu equivalent.
- 5.21.4 The City will not necessarily obtain parkland or develop recreation facilities in the vicinity of a development associated with a specific cashin-lieu parkland dedication, but may use such funds for any purpose permitted under Sections 42 (15) and 51.1(5) of the *Planning Act*.
- 5.21.5 Land required for drainage purposes, within valley and watercourse corridors, and associated setbacks and/or conservation buffer, and other lands unsuitable for development will not be accepted as part of the parkland dedications referred to in the preceding policies, and development of lands adjacent to such areas will be considered premature unless and until such areas have come into public ownership.

### 5.22 PERMITTED EXEMPTIONS AND REDUCTIONS

- 5.22.1 Notwithstanding the word "shall" in section 5.21.1, Council may exempt from the requirement to pay cash in lieu of parkland any development or redevelopment of land, buildings or structures owned by and used for the purposes of a Board of Education.
- 5.22.2 Notwithstanding the word "shall" in section 5.21. 1, Council may reduce the cash in lieu of parkland requirements for the

OP2006-094

### Implementation





development or redevelopment of land, buildings or structures for residential purposes solely in accordance with the following:

- (i) For any Residential development or redevelopment of Detached Dwelling(s), Semi Detached Dwelling(s), or Rowhouse(s) for which the payment of cash in lieu of parkland has not been required as a condition of subdivision approval or consent, the City may elect to require the payment of cash in lieu parkland at either the rate of 5% of the land being developed or one hectare per 300 dwellings, prior to building permit issuance;
- (ii) For any Residential development or redevelopment of Rowhouse(s) or Apartment(s) for which an approval is required pursuant to Section 41 of the Act, the City may reduce the amount of cash in lieu of parkland required by imposing a cap on the amount payable expressed as a percentage of the overall value of the land being developed or redeveloped, but in no event shall such a reduction result in a rate that is less than \$3,500.00 per residential unit, indexed in accordance with the Statistics Canada Monthly New Housing Price Index, Land Only, Toronto and Oshawa, Ontario with the base value being that in effect on February 1st, 2013.
- (iii) Where a by-law is amended or a new by-law is enacted for the purposes of implementing these Parkland Dedication Policies, the City may reduce the amount of cash in lieu of parkland otherwise required, for a period of one year from enactment of said amendment or new by-law, to allow for transition from existing cash in lieu of parkland rates to such higher rates as may be proposed under the amended or new by-law.
- (iv) Exemption from the requirement of the conveyance of parkland, or cash in lieu thereof, may be permitted in respect of the redevelopment of a residential dwelling unit provided that the Dwelling Unit continues to function as the principal residence of the owner of the lands at the time of redevelopment.

OP2006-094





OP2006-094 Adds new section 5.23 for the purposes of Parkland Dedication only

#### 5.23

- 5.23. 1 For the purposes of Section 5.21 Parkland Dedication only, the following words shall have the meaning ascribed to them:
  - 5.23.2 "Single-Detached Dwelling" shall mean a detached Residential building containing only one (1) Dwelling Unit.
  - 5.23.3 "Semi-Detached Dwelling" shall mean a Residential building divided into only two (2) separate Dwelling Units.
  - 5.23.4 "Rowhouse" shall mean a Residential building that is divided into three (3) or more Dwelling Units, but shall not include an Apartment.
  - 5.23.5 "Apartment' shall mean a Residential building containing six (6) or more Dwelling Units which have a common entrance from the street level, and the occupants of which have the right to use common elements.
  - 5.23.6 "Dwelling Unit' shall mean any property that is used or designed for use as a single domestic establishment in which one or more persons may sleep and prepare and serve meals, in addition to which may be included not more than one (1) second unit, but does not include a housekeeping hotel suite or a housekeeping suite in a long term care facility.

### 5.24 DEVELOPMENT CHARGES BY-LAW

Pursuant to the *Development Charges Act*, the City may pass a by-law to impose charges on development within the City which would increase the need for physical and other services.

#### Objective

To enact a Development Charges By-law.

#### **Policy**

5.24.1 The City shall enact and administer a Development Charges By-law in accordance with the provisions of the *Development Charges Act*.

### Implementation







#### 5.25 CONSERVATION AUTHORITIES

Conservation Authorities have been delegated the provincial responsibility for the regulation of floodplains for defined watercourses (riverine systems) and the Great Lakes shoreline. To address this delegation, Conservation Authorities have prepared flood and fill regulations and mapping, delineating areas subject to Regulatory Storm flooding and associated lands to be protected from the hazards of flooding, erosion and slope stability. The Regulatory Map generally includes all valley and watercourse corridors, wetlands and the Lake Ontario shoreline. The Conservation Authority Regulations were approved by the Minister of Natural Resources in 2006.

Through their regulations, Conservation Authorities assist municipalities in the protection and conservation of valley and watercourse corridors, wetlands and fish habitat. Conservation Authority provide technical services to assist the regional and local municipalities in the conservation of other natural heritage features including woodlands, wildlife habitat, groundwater recharge/discharge areas, etc.

Conservation Authorities prepare watershed plans and watershed level strategies; participate in the preparation and implementation of subwatershed and environmental studies, and provide comments/conditions of approval for municipal consideration for planning applications including plans of subdivision, zoning by-laws amendments, site plans, etc.

Conservation Authorities have developed greenlands securement strategies and terrestrial/natural heritage system models that will assist municipalities, the Province and landowners to secure and/or manage lands for conservation purposes. Conservation Authorities do own and manage conservation areas, which contribute to the municipalities open space system.

Within the City of Brampton, the Credit Valley Conservation Authority has regulations for the Credit River, Fletcher's, Levi and Mullet Creek Watersheds. The Toronto and Region Conservation Authority has regulations for the West Humber River, Mimico Creek and Etobicoke Creek watersheds.

#### Objective

To consult and cooperate with the Conservation Authorities on matters and concerns of mutual interest.

#### **Policies**

5.25.1 The regulations and policies of the Credit Valley Conservation Authority and the Toronto and Region Conservation Authority shall be considered when evaluating development proposals. Policies and regulations of the Ministry of Natural Resources and other conservation bodies will also be considered.





- 5.25.2 The City shall consult and cooperate with the Conservation Authorities, the Ministry of Natural Resources and other conservation bodies to, among other concerns:
  - (i) Define the physical limits of valleylands and watercourse corridors including associated natural hazards of flooding, erosion, meander belt width and slope stability and to plan for their protection, conservation and enhancement;
  - (ii) Establish criteria for the identification, delineation and management of natural heritage features, functions and linkages including natural hazards;
  - (iii) Participate in the preparation and implementation of watershed, subwatershed and environmental studies; and,
  - (iv) Support the development and implementation of projects to protect, conserve, restore and enhance the natural heritage system features, functions and linkages as appropriate.
- 5.25.3 The City shall encourage the Conservation Authorities to participate in the management and acquisition of lands for conservation and recreation purposes as part of an overall natural heritage and recreational open space system within the City.
- 5.25.4 The City shall support the Conservation Authorities to develop watershed strategies and plans that define the state of the natural heritage system and provide management recommendations to ensure the long term health and biodiversity for a self-sustaining natural heritage system.

#### 5.26 OTHER LEGISLATION

5.26.1 The City shall review and monitor existing and future legislation contained in the *Planning Act*, the *Municipal Act* and other relevant Provincial statutes which apply to areas of municipal jurisdiction and where appropriate, amend existing by-laws or pass new by-laws to ensure such uses are properly regulated in accordance with the relevant legislation and associated regulations and in accordance with the policies of this Plan.

#### 5.27 OTHER LEVELS OF GOVERNMENT

5.27.1 The City recognizes that the implementation of many of the policies of this Plan is partly or wholly dependent on the actions of other levels of government and accordingly resolves to encourage these governments to take such actions as appropriate.



#### 5.28 PRIVATE SECTOR

5.28.1 The City shall encourage private groups, stakeholders and individuals to take positive action to help achieve the objectives and implement the policies of this Plan.

#### 5.29 PUBLIC PARTICIPATION

#### Objective

To promote public awareness of City affairs and services and provide opportunities for the community to participate in municipal planning and decision making.

#### **Policies**

- 5.29.1 The City shall endeavour to maintain an effective public information and communication program to increase the public's knowledge of City affairs and services and provide opportunities for public consultation in City decision-making.
- 5.29.2 The City shall make available to the public, at reasonable cost, meeting agendas, official studies, documents and reports concerning the policies and programs of the City as appropriate.

#### 5.30 PUBLIC MEETINGS

### Objective

To provide the community with adequate notice of development applications and statutory public meetings as required by the *Planning Act*.

### **Policies**

5.30.1 Planning, Design and Development Committee shall, on behalf of the City, before passing an official plan, secondary plan, community improvement plan, proposed draft plan of subdivision or zoning by-law, or amendments thereto, ensure that adequate information is made available to the public, and for this purpose shall hold at least one public meeting, at which any person in attendance shall be afforded the opportunity to make representations in respect of the proposed official plan, secondary plan, community improvement plan, development permit system area or zoning by-law, or amendment thereto.

5.30.2 The City may forego notification of and meetings for the public in connection with official plan and zoning by-law amendments if such

OP2006-012

PL121100 December 4, 2015

Implementation





amendments will not affect the substance of the document to be amended. Such amendments may include the following:

- (i) Deletion of obsolete provisions;
- (ii) Changes or corrections to format, wording or reference errors; and,
- (iii) Alteration in the numbering and arrangement of any provisions.

To provide ample opportunity for the public to review and discuss the proposed plans or amendments and to prepare their comments, notice of any statutory public meeting shall be given at least 20 days prior to the date of the meeting; and copies of the pertinent draft documents will be made available for public examination at least 7 days prior to the date of the public meeting.

5.30.4 Notice of a public meeting shall contain the following information:

- (i) The date, time and location of the meeting;
- A key plan showing the location of the subject site, or a description of the subject site;
- A description of the proposal; and,
- A statement advising that a recommendation report will be prepared by staff and presented to Planning, Design and Development Committee with respect to the proposal will be forwarded to the Council of Brampton for a decision. The Council of the City of Brampton will not adopt the proposed amendment or plan of subdivision until at least 30 days after the date of the Public Meeting.

Notice of a public meeting shall be given by the Clerk, using one or both of the following methods:

- Publication in a newspaper that is, in the Clerk's opinion, of sufficiently general circulation in the area to which the proposed amendment would apply to give the public reasonable notice of the meeting;
- Prepaid first class mail or personal service to every person assessed within 240 metres of lands to which the proposal applies, as shown on the last revised assessment roll of the City, at the address shown on the roll except that if the Clerk has received written notice of a change of ownership or occupancy of land, notice shall be given only to the new owner or occupant, as the case by may be at the address set out in the written notice.

OP2006-012

5.30.5

5.30.3

OP2006-012

OP2006-102

### **Implementation**



- 5.30.6 Notice of a public meeting shall also be given by the Clerk, by prepaid first class mail or personal service, to every person or agency that has given the Clerk a specific request to receive notice, if such request shows the person's or agency's address.
- 5.30.7 The City shall require the applicant or the proponent of a proposed amendment to post a sign on the lands to which the proposed amendment applies, clearly visible and legible from a public highway or other place to which the public has access. The sign will contain text and/or a coloured concept site plan or draft plan of subdivision that indicates the general nature of the proposal and the telephone number of the Planning, Design and Development Department, or, where the posting of the property is impractical, at a nearby location chosen by the City.
- 5.30.8 Where a change is made in a proposal <u>after</u> the holding of the statutory public meeting, Council shall determine whether or not the extent of the change requires that further notice be given in respect of the proposal and whether or not a further public meeting must be held.

#### 5.31 BUDGETING AND DEVELOPMENT PHASING

- 5.31.1 Substantial sums of money will be required over a long period of time to implement the policies of this Plan. Short and longer term capital and operating programs and budgets which are consistent with the objectives and policies of this Plan will be adopted and annually revised by the City to determine the source of funds and to establish priorities.
- 5.31.2 The criteria listed in the Financial and Phasing Section of this Plan will be collectively used as the basis for the selecting of those individual properties, subdivisions, or groups of properties or subdivisions which ought to be given development priority.
- 5.31.3 It is recognized that development or servicing sequencing priorities may have to be set at various times and the maintenance of a sound financial position for the City and the effective provision or management of essential services may necessitate the implementation of a phasing program. Any such program shall be formulated and implemented in accordance with the objectives and policies of the Financial and Phasing Section of this Plan.



PL121100

PL121100

December 4, 2015

December 4, 2015

5.32.1

5.32.2

5.32.3



OP2006-011 All of 5.32 5.32 PRE-CONSULTATION AND COMPLETE SUBMISSION REQUIREMENTS

Consultation with the Commissioner of Planning, Design and Development (the "Commissioner"), prior to the submission of an application requiring Planning Act approval, shall be required for applications for Official Plan amendments, zoning by-law amendments, draft plans of subdivision, draft plans of condominium, site plans and development permit applications. The Region of Peel is encouraged to participate in the City's pre-consultation process. Other affected agencies, such as conservation authorities, are encouraged to participate, where appropriate.

Concept site plans, mapping, drawings, reports and technical studies shall be required to support any application requiring Planning Act approval. The supporting information and material required shall be determined by the Commissioner in consultation with the Region of Peel, other appropriate agencies and the applicant prior to the submission of the application as part of the pre-consultation process.

Unless an exemption is granted by the Commissioner under policy 5.31.6, the following information and material shall be required to be submitted as part of any application for an Official Plan amendment, zoning by-law amendment, draft plan of subdivision, draft plan of condominium and development permit application and shall be requested as applicable for other applications:

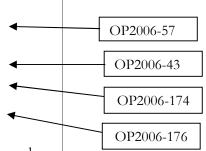
- Environmental Implementation Report or Master Environmental Servicing Plan as appropriate
- Functional Servicing Report
- Noise/Vibration Study
- Traffic Impact Study
- Urban/Civic Design Brief
- Archaeological Study
- Grading and Drainage Plan
- Sediment/Erosion Control Plan
- Concept Site Plan
- Planning Justification Report
- Tree Inventory and Preservation Study
- Hydrogeological Report
- Market Impact/ Planned Function Study
- Financial Impact Study
- Top of Bank demarcation
- Shadow Study
- Facility Fit Plan

### Implementation





- Phase I Environmental Site Assessment
- Phase II Environmental Site Assessment Record of Site Condition
- Heritage Impact Assessment
- Environmental Impact Report/Environmental Impact Study including sustainable design
- Heritage Building Protection Plan
- A Community Infrastructure Impact Study
- Health Impact Study
- Tertiary Plan
- Sustainability Score
- Sustainability Summary



- 5.32.4 In addition to the requirement of policy 5.31.3, the applicant may be required to submit any other supporting information and material that may be identified by the Commissioner during the pre-consultation process involving the applicant as being relevant and necessary to the evaluation of the particular application.
- 5.32.5 The Commissioner is authorized to:
  - (i) Conduct pre-consultations
  - (ii) Identify the information and materials relevant and necessary to the processing of each application
  - a) At the time of the initial submission as items necessary for the application to be considered
  - b) During the processing of applications in cases where such information and material cannot reasonably be provided at the time of the initial submission.
- 5.32.6 Exemptions to any of the requirements of policy 5.31.3 and any additional requirements pursuant to policy 5.31.4 shall be determined and specified in writing by the Commissioner during the preconsultation process.
- 5.32.7 The Commissioner may require that the following information and material may be submitted as part of any application for consent:
  - Environmental site screening checklist
  - Tree inventory and preservation study
  - Servicing drawing showing existing and proposed watermain, stormwater and sanitary sewer services.
- 5.32.8 For site plan and development permit approval, the Commissioner may require drawings showing plan elevations and cross-section views

PL121100 December 4, 2015

**Implementation**City of Brampton Official Plan 2006

September 2020 Consolidation

FLOWER CITY



for each building to be erected, in accordance with the Planning Act and Section 4.11 of this Plan, which drawings are sufficient to display:

- Matters relating to exterior design, including the character, (i) scale, appearance, materials, roof top treatment and design features of buildings and their sustainable design; and
- The sustainable design elements on any adjoining highway (ii)under the City's jurisdiction including without limitation trees, shrubs, hedges, plantings or other ground cover, permeable paving materials, street furniture, curb ramps, waste and recycling containers and bicycle parking facilities.
- 5.32.9 In determining the scale, scope and timing of any required reports and technical studies, the Commissioner shall consider the nature of the proposal, its relationship to adjacent land uses, the types of planning approval required and the policies of this Plan.
- 5.32.10 All required reports and technical studies shall be prepared in accordance with any standards or specifications applicable within the City by qualified professional consultants retained by and at the expense of the applicant. The Commissioner will review all reports and studies and may also require a peer review by an appropriate public agency retained by the City at the applicant's expense.

An application for an Official Plan amendment, zoning by-law amendment, draft plan of subdivision, draft plan of condominium and development permit shall be considered complete under the Planning Act when all of the following have been provided to the City:

- (i) A fully complete application form which contains all of the requested information;
- (ii) The prescribed application fees;
- (iii) Any supporting information and material deemed necessary by the Commissioner of Planning, Design and Development required to be provided and identified in the pre-consultation process; and
- (iv) Any information identified as required by the Commissioner in accordance with policies 5.31.3 and 5.31.4.
- 5.32.12 The Commissioner may delegate any of his authority under this section to a Director or Manager in the Planning, Design and Development Department.

5.32.11

PL121100 December 4, 2015

**Implementation** 



#### 5.33 IMPACT STUDIES

#### Objective

To require, as appropriate, impact studies in conjunction with development related applications to the City, in order to properly assess such proposals.

#### **Policies**

- 5.33.1 The City may require one or more impact studies in conjunction with the application and/or approval of a development-related application such as, but not limited to:
  - (i) An official plan amendment;
  - (ii) A secondary plan amendment;
  - (iii) A zoning by-law amendment;
  - (iv) A plan of subdivision;
  - (v) A site plan control submission;
  - (vi) A Committee of Adjustment application; and,
  - (vii) A land division application.
- 5.33.2 An impact study may relate to, but is not limited to, an assessment of one or more of the following matters: any physical, social, economic or environmental consideration such as transportation network, environmental function, sun shadowing, wind, micro and/or macroclimate, noise, recreation opportunities, heritage resources, services or infrastructure, public health impacts and financial considerations.

OP2006-43

#### 5.34 DEVELOPMENT PERMIT SYSTEM AREAS

The Development Permit System (DPS) is a planning process set out under the <u>Planning Act</u> that is intended to provides a municipality with a greater degree of flexibility and scope in establishing a planning framework and regulations for a given area. It enables site plan and minor variance processes into one application and approval process. It can also be used to help streamline processes in those situations where this would be beneficial to the overall development/redevelopment of an area.

#### **Objective:**

To implement Development Permit System Areas, where appropriate, to facilitate desired high quality development and redevelopment or protection of areas and streamline the applicable approval processes.

Implementation

PL121100

December 5, 2015

WER CITY



**Policies** 

5.34.1 The City of Brampton may establish a Development Permit System pursuant to Section 70.2 of the <u>Planning Act</u> for selected areas of the City, as and when it is deemed appropriate to achieve the objectives and policies of the Official Plan.

#### Implementing a Development Permit System Area

- 5.34.2 Implementation of a Development Permit System Area shall be undertaken by way of a supporting background study, outlining the desired land use planning objectives for the specified area, any potential changes to the policy framework, and establishing the appropriate development permit regulations and approval processes.
- 5.34.3 In addition to the other requirements of Section 5.29, Council shall ensure that at least one open house is held for the purpose of giving the public an opportunity to review and ask questions about any proposed Development Permit System Official Plan or By-law Amendment to be established in accordance with Section 70.2 of the Planning Act. Such an open house shall be held no later than seven days before the public meeting otherwise required by the Planning Act for an Amendment to the Official Plan or By-law for a proposed Development Permit System Area. In addition, Council shall also ensure that a public meeting is held under the Planning Act for the purposes of giving the public an opportunity to make representations about any proposed Official Plan Amendment and Development Permit By-law that is intended to establish and implement a Development Permit System Area.

#### Delegation of Approval Authority

As part of a Development Permit System in the City of Brampton where a Development Permit By-law has been enacted, Council may delegate its authority with respect to *Planning Act* regulation 608/06 subsection 10(8) respecting Development Permit applications and paragraph 7 of subsection 4(5) respecting the entering of Development Permit agreements to a Director in the Planning and Infrastructure Services Department. Council's authority supersedes any delegated authority pursuant to this section and Council may exercise its Development Permit authority authorized by the *Planning Act* as Council deems appropriate.

#### Complete Submission Requirements and Application Processing

5.34.5 In addition to the submission requirements under Section 5.31 (Pre-Consultation and Complete Submission Requirements) Part I of the

PL121100 December 5, 2015

### Implementation





Official Plan, the following requirements apply with regard to the submission of plans and depiction of any proposed works.

- a) The City may require drawings showing plan, elevations and crosssection views for each building to be erected, which drawings are sufficient to display:
  - i) Matters relating to exterior design, including the character, scale, appearance, materials, colours, rooftop treatment, matters related to accessibility for persons with disabilities and design features of buildings and their sustainable design; and,
  - ii) The sustainable design elements on any adjoining highway under the City's jurisdiction, including without limitation: trees, shrubs, hedges, plantings or other ground cover, permeable paving materials, street furniture, curb ramps, waste and recycling containers and bicycle parking facilities.
- 5.34.6 To further streamline processes, the City will establish review procedures for Development Permit applications that set out levels of review and procedures, application fees and submission requirements that correspond to the complexity, nature and extent of a proposal. The review process requirements shall be set out in the development permit by-law.

#### Development Requires A Permit

5.34.7 Where a Development Permit System Area is in place, no development or use shall occur unless in accordance with the policies of the Official Plan and the criteria set out in the Development Permit By-law. All identified types or classes of development as generally set out in the policies of the Official Plan and specifically set out in a Development Permit System Area shall be subject to the approval of a Development Permit. No building or other permit shall be issued for types of development subject to a Development Permit unless such approval is issued. In addition to the policies of the Official Plan, the Development Permit By-law shall set out the permit System area. Site plan and minor variance approvals may be replaced by the Development Permit regulations as set out in the Official Plan and any site specific Development Permit By-law.

PL121100 December 5, 2015





OP2006-174 Section 5.35

#### 5.35 TERTIARY PLANS

#### **Objectives**

Tertiary Plans may be required by the City where appropriate, in accordance with this policy. Tertiary Plans do not serve as substitutes for any other submissions/documents, such as site plans. The main objectives of Tertiary Plans are to ensure new developments contribute to/enhance the character of the community, prevent greenfield and developable parcels from being landlocked or otherwise undevelopable, complement and improve the community urban structure, assess functional site servicing, and reduce/mitigate any adverse impacts on the surrounding areas.

#### **Policies**

- 5.35.1 A Tertiary Plan may be required as part of a complete application to support the following proposals:
  - 1) Official Plan Amendments, which includes Secondary Plan and Block Plan Amendments;
  - 2) Zoning By-law Amendments;
  - 3) Plans of Subdivisions;
  - 4) Site Plan Applications; and,
  - 5) Consent to Sever Applications.
- 5.35.2 The City may require the applicant to prepare a proposed Tertiary Plan in the event that one or more of the following criteria are met:
  - 1) A Tertiary Plan requirement is explicitly identified for a particular area within the Official Plan or Secondary Plan;
  - 2) A site has multiple landowners;
  - 3) A new public right-of-way or shared private right-of-way, public park, or other publicly owned facility is proposed;
  - 4) Vehicular or pedestrian accessibility for neighbouring sites is affected by the proposal;
  - 5) The proposal affects the development potential of neighbouring sites;
  - 6) A new higher order transit station is proposed or the site is adjacent to an existing higher order transit station; or,
  - 7) The proposal has the potential to prohibit future comprehensive re-development of an area.
- 5.35.3 Subject to any applicable Secondary Plan policies to the contrary, Staff are authorized to endorse Tertiary Plans for inclusion as non-statutory appendices to the applicable Secondary Plan prior to the approval of development applications. These appendices will serve as guidelines for both current application(s) as well as future planning applications in a given area, and could be subject to additional refinement. This







additional refinement does not require Council approval, unless otherwise stated in the applicable Secondary Plan.

- 5.35.4 Tertiary Plans need not include the same level of detail as a Site Plan, but must be to scale and include the following items:
  - Standard information including date, address, and north arrow;
  - Location boundaries based on legal surveys;
  - Identification of surrounding land uses;
  - A written vision for the area;
  - A written explanation of how the development proposal and tertiary plan proposal is consistent with the City of Brampton Development Design Guidelines;
  - Identification of which landowners commissioned the Tertiary Plan and which landowners are non-participating;
  - Building Envelopes, including proposed height, step-backs, typology, land use and size of buildings in square metres and square footage;
  - Illustrated density in heights, with a particular focus on the built form relationship between proposed buildings and surrounding lands. Spacing dimensions between buildings must also be included;
  - Clear differentiation between private common elements and public space;
  - Proposed transportation infrastructure which includes public and private vehicular connections (rights-of-way);
  - Proposed non-vehicular connections including sidewalks, cycling and walking trails;
  - Location of Parking;
  - The location of key natural elements including mature trees and vegetation;
  - Proposed strategies to protect key natural elements;
  - Location of Stormwater Management Facilities and/or green infrastructure;
  - Identification of proposed site phasing; and,
  - Any other requirements deemed appropriate by City staff.
- 5.35.5 When a Tertiary Plan is identified as a submission requirement, the following studies may be requested and must be prepared comprehensively for all properties within the Tertiary Plan area to the satisfaction of the City and other reviewing agencies:
  - Urban Design Brief with an Open Space component;
  - Environmental Implementation Report;
  - Functional Servicing Report;
  - Storm Water Management Plan;
  - Traffic Impact Study;





- Parking Study;
- Planning Justification Report, which would include a proposed approach to Cost Sharing for participating and non-participating owners;
- Market Impact / Planned Function Study;
- Shadow Study;
- Phasing Plan; and,
- Heritage Impact Assessment.
- 5.35.6 In addition to the requirement of Section 5.35.5, the applicant may be required to submit any other supporting information and material that may be identified by the Commissioner of Planning & Development Services during the Pre-Consultation process.
- 5.35.7 Whenever a Tertiary Plan is identified as a requirement of a development application, prior to initiating the tertiary planning process, the City shall circulate a notice via registered mail to all landowners within the Tertiary Plan area inviting them to participate in the Tertiary Plan process. Should the City not receive a response within 30 days, the invited landowner will be deemed a non-participating landowner and will be notified accordingly. In such cases, the non-participating land, similar to the participating land, would be planned based on good planning principles.
- 5.35.8 The City will evaluate the proposed tertiary plan based on good planning principles. Through the Pre-Consultation process, staff will provide comments to the applicant and identify the most pertinent development principles that are to be achieved through the Tertiary Plan process, to the satisfaction of the Commissioner of Planning & Development Services.

Upon submission of the draft Tertiary Plan, staff will ensure consistency with the City's Terms of Reference for Tertiary Plan submissions. If the submission is deemed consistent with the Terms of Reference, staff will determine if the principles identified in the Pre-Consultation process have been successfully achieved, which would enable staff to deem the Tertiary Plan submission complete and proceed with the development application, subject to Policy 5.32. Should a submitted Tertiary Plan not be consistent with the Terms of Reference or the development principles, staff reserve the right to refuse submission of the application under Section 5.35.1 in whole until such time that the deficiencies are corrected.

The recommendation report for the original development application (and all subsequent development applications involved in this tertiary plan) will include a condition of approval stating that the proposed development will be consistent with the endorsed Tertiary Plan.