

## THE CORPORATION OF THE CITY OF BRAMPTON

## **BY-LAW**

Numbe	er14	4-86		
An	interim	control	by-law	appli-

An interim control by-law applicable to part of the area subject to By-law 200-82 (Central Area)

WHEREAS, in a resolution passed at its meeting on 9 June 1986, the council of The Corporation of the City of Brampton has directed that a review and study be undertaken in respect of the parking requirements applicable to the Central Area.

NOW THEREFORE the council of The Corporation of the City of Brampton ENACTS as follows:

- 1. The lands shown outlined on Schedule A to this bylaw, being also the lands defined as the Central Area on Schedule B-2 to By-law 200-82, shall not be used for any commercial purposes including, but not limited to, the commercial purposes set out in sections 21.1; 21.2; 21.3; 22.0; 23.0; 24.1 and 24.2 of By-law 200-82.
- Section 1 of this by-law shall not apply to prevent the use of:
  - the part of Lot 6, Concession 1, W.H.S., in the former Town of Brampton, designated as Parts 1 and 3 on reference plan 43R-10417, identified as the subject lands on Schedule B to this by-law, for any of the purposes permitted by section 22.0 of By-law 200-82, as amended; and,
  - (ii) the part of Lot 6, Concession 1, W.H.S., in the former Town of Brampton, designated as part of Lots 1, 2 and 3, Block 1, Plan BR-4, identified on Schedule C to this by-law, for any of the purposes permitted by section 22.0 of By-law 200-82, as amended.
- 3. This by-law shall be in effect from 9 June 1986 to 9 December 1986.

READ a FIRST, SECOND and THIRD TIME and PASSED, in OPEN COUNCIL,

this 9th

day of

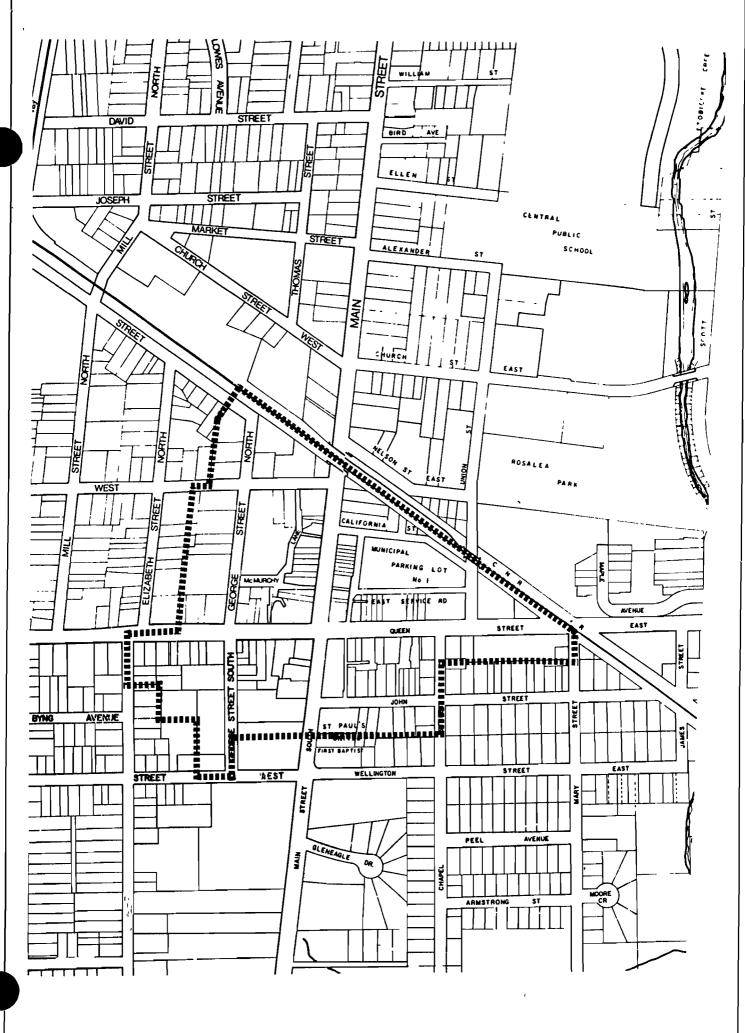
June

, 1986.

KENNETH G. WHILLANS - MAYOR

LEONARD J. MIKULICH - CLERK

APPROVED AS TO FORM LAW DEPAL BRAMPTOD



..... SUBJECT LANDS

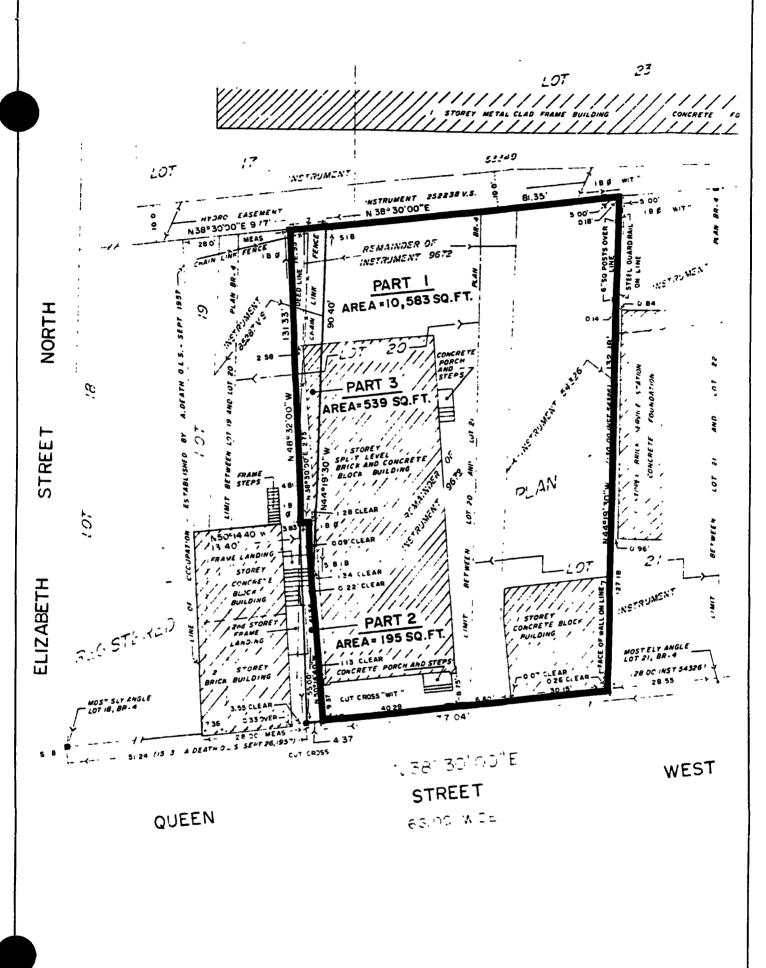
Schedule A
By-Law 144-86



## **CITY OF BRAMPTON**

Planning and Development

Date: 86 05 28 Drawn by: K L.
File no. P II.I Map no. 42 – 87A



SUBJECT LANDS

PART LOT 6, CONCESSION I W.H.S.

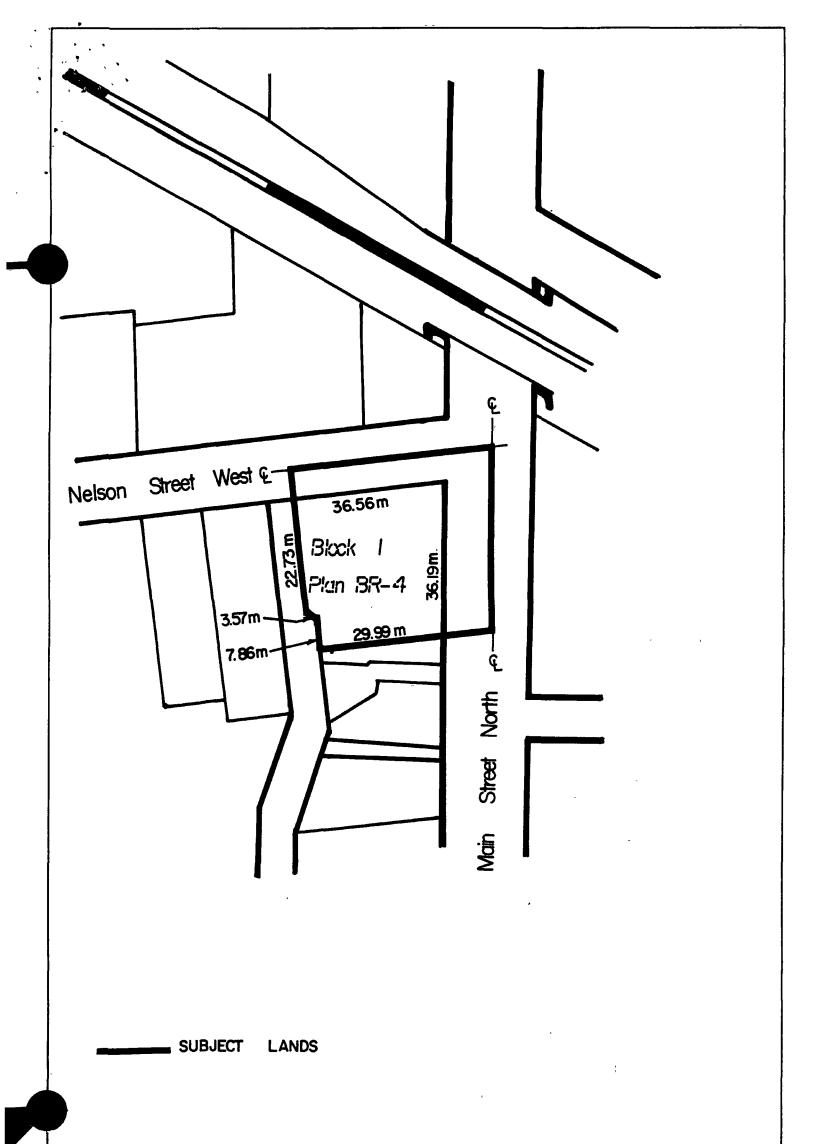
## **CITY OF BRAMPTON**

Planning and Development

Date: 86 06 04 Drawn by: RB
File no. Pll.1 Map no. 42 - 87C

By-Law\_ 144-86 Schedule B

1:1000



PART LOT 6, CONCESSION I W.H.S.

144-86

By-Law\_

Schedule

C



**CITY OF BRAMPTON**Planning and Development

Date: 86 06 04 Drawn by: RB
File no. PII. I Map no. 42-87B