Heritage Conservation District Property Information Sheets

DECEMBER 2017

E 13 A

## **REFERENCE LIST OF PROPERTIES**

West Side	Contributing Building	Architecture	Association	Contributing Landscape	Siting	Mature Tree(s)	Greenery	Topography	Creek Infrastructure	East Side	Contributing Building	Architecture	Association	Contributing Landscape	Siting	Mature Tree(s)	Softscaping	Topography	Creek Infrastructure
7 Wellington St.	~			~						52 Main St S	~			~					
Gage Park (45 MSS)	×			~						56 Main St S	~			~					
47 Main St S	~			~						58 Main St S	~			~					
40 Elizabeth St	~			~						62 Main St S	×			~					
59 Main St S	~			~						66A Main St S	~			~					
61 Main St S	~			$\checkmark$						68 Main St S	~			$\overline{}$					
63 Main St S	~			~						70 Main St S	×			~					
65 Main St S	×			~						72 Main St S	~			~					
67 Main St S	~			~						74 Main St S	×			~					
71 Main St S	×			~						76 Main St S	~			~					
73 Main St S	~			~						78 Main St S	~			~					
75 Main St S	~			~						82 Main St S	~			~					
77 Main St S	~			~						84 Main St S	~			~					
79 Main St S	×			~						86 Main St S	~			~					
83 Main St S	~			~						88 Main St S	×			~					
89 Main St S	×			$\checkmark$						90 Main St S	×			~					
93 Main St S	~			$\checkmark$						96 Main St S	~			~					
97 Main St S	×			$\checkmark$						98 Main St S	×			~					
105 Main St S	~			$\checkmark$						102 Main St S	~			~					
107 Main St S	~			~						108 Main St S	~			~					
115 Main St S	×			~						13 Clarence St	×			~					
117 Main St S				~						114 Main St S	~			~					
119 Main St S	$\sim$			~						116 Main St S	×			~					
127 Main St S	~			~						118 Main St S	<b>~</b>			>					
133 Main St S	~			~						6 Etobicoke Dr	~			~					
133A Main St S	X			~						122 Main St S	X			~					
										130 Main St S	X			~					
										132 Main St S	X			~					
										136 Main St S	×			~					
																			-

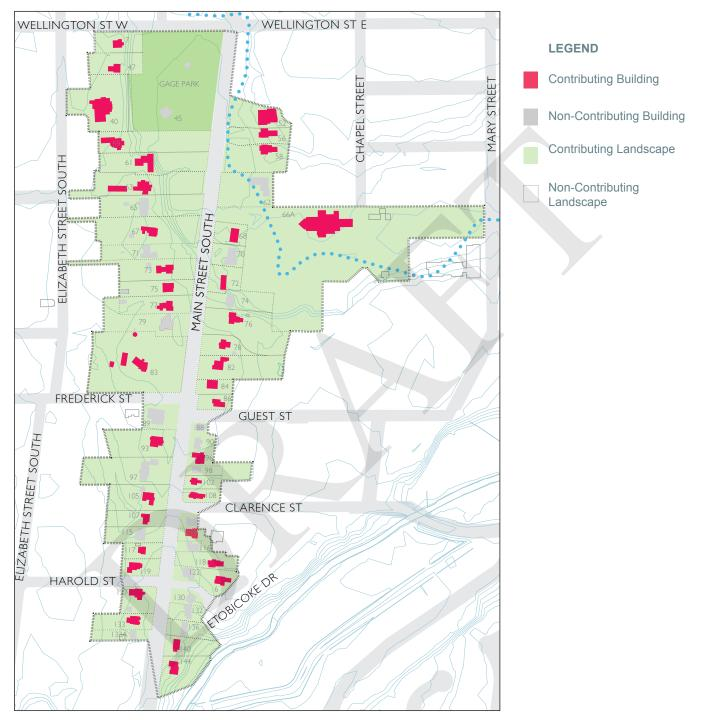
EBA

140 Main St S

144 Main St S

#### **REFERENCE MAP OF PROPERTIES**



Map of Contributing Properties. (Source: ERA)

E B A

# WEST SIDE OF MAIN STREET SOUTH


THIS INFO SHEETS IN THIS SECTION PRESENT A HIGH-LEVEL OVERVIEW OF THE EACH PROPERTY IN THE DISTRICT. THEY DO NOT CONSTITUTE A COMPREHENSIVE OUTLINE OF THE HISTORICAL BACKGROUND AND FEATURES OF EACH ADDRESS.

## 45 MAIN STREET SOUTH (GAGE PARK)



DESIGNATION STA		
Part IV		<u>&gt;</u> .
Part V	Yes (Main Street South HCD)	
CONTRIBUTING B	UILDING	х
ARCHITECTURE		х
Date Established	1903	
Style	(City Park)	
Estimated Alterations	n/a	
ASSOCIATION		х
Historic Owners/ Occupants, Other Associations	(see Siting)	
CONTRIBUTING L	ANDSCAPE	~
SITING		~
Initial Settlement/ Subdivision Plan	Settlement around Etobicoke Creek.	
Current Siting	Estate gardens originally owned by Kenneth Chisholm fami positioned in front of estate house Alderlea (40 Elizabeth S Estate gardens donated as parkland by Sir William J. Gage	t.).
GREEN PROCESS	ION LANDSCAPING	
Mature Tree(s)	Mature trees are plentiful throughout the park.	~
Greenery	Grassy lawns, terracing and formal planted beds are visible throughout the park from the street.	~
EVIDENCE OF ET	DBICOKE CREEK	
Topography	Site topography reflects the historic plateau above the creek bed.	~
Infrastructure	n/a	х



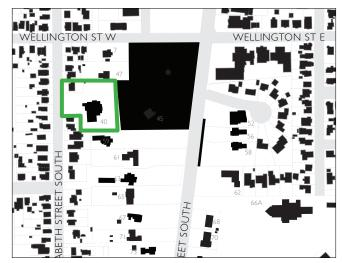


## 40 ELIZABETH STREET (ALDERLEA)



DESIGNATION STATUS	
Part IV Yes (By-law #281-2001)	
Part V Yes (Main Street South HCD)	
CONTRIBUTING BUILDING	~
ARCHITECTURE	~
Build Date 1867	
Style Italianate	
Estimated Alterations Modern addition at rear (west façade).	
ASSOCIATION	~
Historic Owners/ Occupants, Other Associations Kenneth Chisholm, businessman, MPP. Thomas B. Coombs, Salvation Army/Roya Canadian Legion Commissioner. Architect believed to be William Kaufman	
CONTRIBUTING LANDSCAPE	~
SITING	~
Initial Settlement/ Subdivision Plan Settlement around Etobicoke Creek	
Current Siting Deep setback from street on an elevation Gage Park.	behind
GREEN PROCESSION LANDSCAPING	
Mature Tree(s) n/a	x
Greenery Building surrounded by concrete parking	lot. x
EVIDENCE OF ETOBICOKE CREEK	
Cita tapagraphy reflects the historic plate	au
Topography Site topography reflects the historic plate: above the creek bed.	







DESIGNATION STA	ATUS	
Part IV		
Part V	Yes (Main Street South HCD)	
CONTRIBUTING B	UILDING	~
ARCHITECTURE		~
Build Date	1876	
Style	Revival (Tudor)	
Estimated Alterations	Altered in 1904.	
ASSOCIATION		x
Historic Owners/ Occupants, Other Associations	n/a	
CONTRIBUTING LA	ANDSCAPE	
SITING		~
Initial Settlement/ Subdivision Plan	Settlement around Etobicoke Creek	
Current Siting	Deep setback from street.	
GREEN PROCESS	ION LANDSCAPING	
Mature Tree(s)	Several mature trees halfway up lawn and beyond which obscure views of the residence.	~
Greenery	Large open grassy lawn with long straight driveway.	~
EVIDENCE OF ETC	DBICOKE CREEK	
Topography	Site topography reflects the historic plateau above the creek bed.	~
Infrastructure	n/a	х

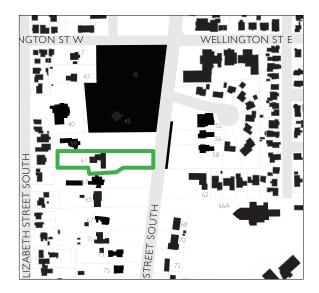






	~	
DESIGNATION ST	ATUS	
Part IV		
Part V	Yes (Main Street South HCD)	
CONTRIBUTING B	UILDING	1
ARCHITECTURE		
Build Date	1950	
Style	Ranch	
Estimated Alterations		
ASSOCIATION		х
Historic Owners/ Occupants, Other Associations	n/a	
CONTRIBUTING L	ANDSCAPE	~
SITING		~
Initial Settlement/ Subdivision Plan	Settlement around Etobicoke Creek	
Current Siting	Deep setback from street. Building integrated into the landscape, responding to change in topography (as per mid-century styles).	er
GREEN PROCESS	ION LANDSCAPING	
Mature Tree(s)	Several mature trees at property line and throughout lawn which obscure views of the residence.	~
Greenery	Large open grassy lawn with long driveway (shared with #63).	~
EVIDENCE OF ET	DBICOKE CREEK	
Topography	Site topography reflects the historic plateau above the creek bed.	~
Infrastructure	n/a	х



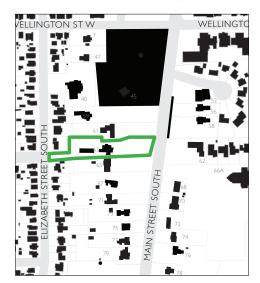




DESIGNATION STA	ATUS	
Part IV		
Part V	Yes (Main Street South HCD)	
CONTRIBUTING B	UILDING	
ARCHITECTURE		~
Build Date	1901-1926	
Style	Revival (Jacobethan)	
Estimated Alterations		
ASSOCIATION		x
Historic Owners/ Occupants, Other Associations	n/a	
CONTRIBUTING L	ANDSCAPE	~
SITING		~
Initial Settlement/ Subdivision Plan	Settlement around Etobicoke Creek	
Current Siting	Deep setback from street.	
GREEN PROCESS	ION LANDSCAPING	
Mature Tree(s)	Property characterized by mature trees obstructing views of residence.	~
Greenery	Large grassy lawn with one long driveway (shared with #61) and another (curving southward in front of #65, 67, 71).	~
EVIDENCE OF ET	DBICOKE CREEK	
Topography	Site topography reflects the historic plateau above the creek bed.	~
Infrastructure	n/a	х



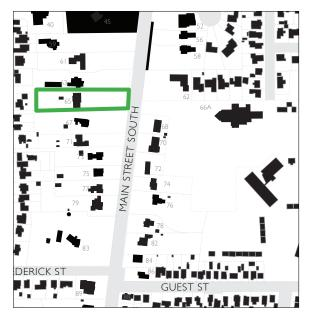
Source: PAMA





DESIGNATION STA	ATUS	
Part IV		
Part V	Yes (Main Street South HCD)	
CONTRIBUTING B	UILDING	x
ARCHITECTURE		x
Build Date	1950-1980	
Style	Ranch	
Estimated Alterations		
ASSOCIATION		x
Historic Owners/ Occupants, Other Associations	n/a	
CONTRIBUTING LA	ANDSCAPE	~
SITING		~
Initial Settlement/ Subdivision Plan	Settlement around Etobicoke Creek	
Current Siting	Deep setback from street.	
GREEN PROCESS	ION LANDSCAPING	
Mature Tree(s)	Lawn characterized by mature tree canopy.	~
Greenery	Large grassy lawn and shrubbery, with a long driveway. Access to 63 Main St. S. driveway as well.	~
EVIDENCE OF ETC	DBICOKE CREEK	
Topography	Site topography reflects the historic plateau above the creek bed.	~
Infrastructure	n/a	х







DSC_0011 DESIGN	NATION STATUS	
Part IV	Yes (By-law #176-1986)	
Part V	Yes (Main Street South HCD)	
CONTRIBUTING B	UILDING	-
ARCHITECTURE		
Build Date	1871	
Style	Gothic Revival	
Estimated Alterations		
ASSOCIATION		~
Historic Owners/ Occupants, Other Associations	George Green, first Crown Attorney for Peel County (1867-1879). John Smith, MPP (1892-1908). James F Fallis, MPP (1913-1914). Consistent in massing and style with 73 Main Street South.	₹.
CONTRIBUTING LA	ANDSCAPE	~
SITING		~
Initial Settlement/ Subdivision Plan	Settlement around Etobicoke Creek	
Current Siting	Deep setback from street.	
GREEN PROCESS	ION LANDSCAPING	
Mature Tree(s)	Mature tree canopy obscuring views of residence.	~
Greenery	Large grassy lawn below tree canopy. Meandering driveway shared with adjacent properties.	~
EVIDENCE OF ET	DBICOKE CREEK	
Topography	Site topography reflects the historic plateau above the creek bed.	~
Infrastructure	n/a	х



Source: Dr. Bruce Camero





DESIGNATION STA	ATUS	
Part IV		
Part V	Yes (Main Street South HCD)	
CONTRIBUTING B	UILDING	x
ARCHITECTURE		х
Build Date		
Style	New Traditional	
Estimated Alterations		
ASSOCIATION		x
Historic Owners/ Occupants, Other Associations	n/a	
CONTRIBUTING L	ANDSCAPE	
SITING		~
Initial Settlement/ Subdivision Plan	Settlement around Etobicoke Creek	
Current Siting	Deep setback from street.	
GREEN PROCESS	ION LANDSCAPING	
Mature Tree(s)	Several mature trees present on lawn.	~
Greenery	Large hardscaped parking pad, obstructed by large grassy lawn peppered with formal plant- ings. Access to 63 Main St. S. driveway.	~
EVIDENCE OF ET	DBICOKE CREEK	
Topography	Site topography reflects the historic plateau above the creek bed.	~
Infrastructure	n/a	х







DESIGNATION STA	TUS	
Part IV	Yes (By-law #05-2016)	
Part V	Yes (Main Street South HCD)	
CONTRIBUTING B	UILDING	
ARCHITECTURE		~
Build Date	1860	
Style	Gothic Revival	
Estimated Alterations		
ASSOCIATION		~
Historic Owners/ Occupants, Other Associations	Heggie family, known for medical practice. Consistent in massing and style with 67 Main St.	S.
CONTRIBUTING LA	ANDSCAPE	~
SITING		~
Initial Settlement/ Subdivision Plan	Settlement around Etobicoke Creek	
Current Siting	Large setback from street.	
GREEN PROCESS	ION LANDSCAPING	
Mature Tree(s)	Mature trees present on lawn.	~
Greenery	Large open grassy lawn enclosed by modern retaining wall. Long driveway lined with shrubs.	~
EVIDENCE OF ETC	DBICOKE CREEK	
Topography	n/a	х
Infrastructure	n/a	x

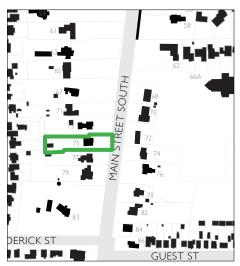






DESIGNATION STATUS		
Part IV		
Part V	Yes (Main Street South HCD)	
CONTRIBUTING BUILDING		~
ARCHITECTURE		~
Build Date	1900	
Style	Vernacular Victorian	
Estimated Alterations		
ASSOCIATION		х
Historic Owners/Occupants, Other Associations	Consistent in massing with the properties at 67 and 73 M St. S.	ain
CONTRIBUTING LANDSCAP	E	
SITING		~
Initial Settlement/ Subdivision Plan	Settlement around Etobicoke Creek	
Current Siting	Large setback from street.	
GREEN PROCESSION LANE	OSCAPING	
Mature Tree(s)	Mature trees present in island within hardscaped yard.	~
Greenery	Some grassy lawn by property line, overshadowed by large paved driveway and parking pad.	~
EVIDENCE OF ETOBICOKE	CREEK	
Topography	n/a	х
Infrastructure	n/a	х







DESIGNATION STA	ATUS	
Part IV	Yes (By-law #70-2010)	
Part V	Yes (Main Street South HCD)	
CONTRIBUTING B	UILDING	~
ARCHITECTURE		~
Build Date	1877	
Style	Italianate	
Estimated Alterations	Porch built between 2009-12 (possibly restor tion of original).	a-
ASSOCIATION		~
Historic Owners/ Occupants, Other Associations	James A. Austin, first County Clerk. James Golding, former Brampton Councillor, then Mayor.	
CONTRIBUTING LA	ANDSCAPE	~
SITING		<
Initial Settlement/ Subdivision Plan	Settlement around Etobicoke Creek	
Current Siting	Large setback from street.	
0	Large setback from street. ION LANDSCAPING	
0		>
GREEN PROCESS	ION LANDSCAPING Mature trees at edges of largely paved	> >
GREEN PROCESS Mature Tree(s)	ION LANDSCAPING Mature trees at edges of largely paved front yard. Some grassy lawn enclosed by domi- nant modern retaining wall at property line. Some manicured landscaping by resi- dence. Dominant paved circular driveway.	>
GREEN PROCESS Mature Tree(s) Greenery	ION LANDSCAPING Mature trees at edges of largely paved front yard. Some grassy lawn enclosed by domi- nant modern retaining wall at property line. Some manicured landscaping by resi- dence. Dominant paved circular driveway.	> > x







DESIGNATION STATU	S	
Part IV		
Part V	Yes (Main Street South HCD)	
CONTRIBUTING BUIL	DING	x
ARCHITECTURE		x
Build Date	1890	
Style	New Traditional (formerly Shingle style)	
Estimated Alterations	Modified extensively in 2012.	
ASSOCIATION		x
Historic Owners/ Occupants, Other Associations	Thomas Duggan, prominent local resident. He later move the adjacent property. The building has been modified to the point where it is n longer recognizable as an 1890s estate house belonging a prominent resident.	0
CONTRIBUTING LAN	DSCAPE	
SITING		
Initial Settlement/ Subdivision Plan	Settlement around Etobicoke Creek	
Current Siting	Large setback from street.	
GREEN PROCESSION	I LANDSCAPING	
Mature Tree(s)	Several mature trees halfway up lawn and beyond obscure views of the residence.	~
Greenery	Historic meandering driveway replaced with a large paved curvilinear driveway. Grassy lawn enclosed by driveway and large retaining wall at property line.	~
EVIDENCE OF ETOBI	COKE CREEK	
Topography	n/a	x
Infrastructure	n/a	x

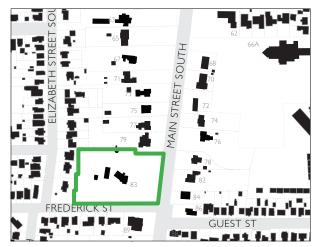






DESIGNATION STATU	JS	
Part IV		
Part V	Yes (Main Street South HCD)	
CONTRIBUTING BUIL	DING	~
ARCHITECTURE		~
Build Date	1920	
Style	Arts & Crafts	
Estimated Alterations	Porte cochere/balcony may be a later addition.	
ASSOCIATION		~
Historic Owners/ Occupants, Other Associations	Thomas Duggan, prominent local resident. Dugga formerly lived at the adjacent property at 79 Main St. S. Designed by Toronto architect Mackenzie Waters Known as "Monaghan Villa".	
CONTRIBUTING LANDSCAPE		~
SITING		~
Initial Settlement/ Subdivision Plan		
Current Siting	Current Siting Deep setback from street on a corner lot, larger that those adjacent. Front elevation does not face street (as per Arts & Crafts style).	
GREEN PROCESSION	NLANDSCAPING	
Mature Tree(s)	Residence fully screened by mature trees.	~
Greenery	Large grassy lawn, with long meandering driveway connecting to Main and Frederick Sts.	~
Greenery	driveway connecting to main and i redence oto.	
EVIDENCE OF ETOBI		
-		x







DESIGNATION STATU	S	
Part IV		
Part V	Yes (Main Street South HCD)	
CONTRIBUTING BUIL	DING	х
ARCHITECTURE		х
Build Date	c. 1980s	
Style	New Traditional	
Estimated Alterations		
ASSOCIATION		х
Historic Owners/ Occupants, Other Associations		
CONTRIBUTING LAN	DSCAPE	~
SITING		~
Initial Settlement/ Subdivision Plan Settlement around Etobicoke Creek		
Current Siting	Current Siting Corner lot, set back from street.	
GREEN PROCESSION	N LANDSCAPING	
Mature Tree(s)	Mature trees present within lawn, obscuring views of residence.	~
Greenery	Grassy lawn and landscaped shrub- bery at corner of lot mitigates large paved driveway and parking pad south of corner.	~
EVIDENCE OF ETOBICOKE CREEK		
Topography	n/a	х
Infrastructure	n/a	х







DESIGNATION STATU	S	
Part IV		
Part V	Yes (Main Street South HCD)	
CONTRIBUTING BUIL	DING	
ARCHITECTURE		
Build Date	1874	
Style	Italianate	
Estimated Alterations Windows and doors, stucco cladding and porticos may not be original.		os
ASSOCIATION		~
Historic Owners/ Occupants, Other Associations	Other veteran, became Postmaster of Brampton in 1932,	
CONTRIBUTING LANE	DSCAPE	
SITING		~
Initial Settlement/ Subdivision Plan		
Current Siting Set back from street.		
GREEN PROCESSION	LANDSCAPING	
Mature Tree(s)	Mature trees present within lawn.	~
Greenery	Circular driveway enclosing large grassy lawn. Beds of planted shrubbery along front façade.	~
EVIDENCE OF ETOBICOKE CREEK		
Topography	n/a	х
Infrastructure	n/a	х







DESIGNATION STATU	S	
Part IV		
Part V	Yes (Main Street South HCD)	
CONTRIBUTING BUIL	DING	х
ARCHITECTURE		х
Build Date		
Style	New Traditional	
Estimated Alterations		
ASSOCIATION		х
Historic Owners/ Occupants, Other Associations		
CONTRIBUTING LANE	DSCAPE	~
SITING		х
Initial Settlement/ Subdivision Plan	1873 Joness Plan.	
Current Siting	Large setback from street, inconsistent with those of adjace properties in the 1873 Joness subdivision.	ent
GREEN PROCESSION	LANDSCAPING	
Mature Tree(s)	Mature trees fully screen residence.	~
Greenery	Curvilinear driveway leads to a dominant paved parking pad in front yard, surrounded by some grassy lawn.	×
EVIDENCE OF ETOB	COKE CREEK	
Topography	n/a	х
Infrastructure	n/a	х







DESIGNATION STATUS		
Part IV		
Part V	Yes (Main Street South HCD)	
CONTRIBUTING BUIL	DING	~
ARCHITECTURE		~
Build Date		
Style	Vernacular Victorian	
Estimated Alterations Full south side addition, likely in the 1980s. Building has been reclad.		80s.
ASSOCIATION		х
Historic Owners/ Occupants, Other Associations		
CONTRIBUTING LANDSCAPE		
SITING		~
Initial Settlement/ Subdivision Plan 1873 Joness Plan.		
Current Siting	Set back from street.	
GREEN PROCESSION	N LANDSCAPING	
Mature Tree(s)	Mature and semi-mature trees partially obstruct views of the residence.	~
Greenery	Large open grassy lawn. Hardscaped driveway curves off original long driveway for parking within front yard.	~
EVIDENCE OF ETOBICOKE CREEK		
Topography	n/a	х
Infrastructure	n/a	х









DESIGNATION STATU	S	
Part IV		
Part V	Yes (Main Street South HCD)	
CONTRIBUTING BUIL	DING	~
ARCHITECTURE		~
Build Date	1950-1960	
Style	Wartime Housing	
Estimated Alterations		
ASSOCIATION		x
Historic Owners/ Occupants, Other Associations		
CONTRIBUTING LAN	DSCAPE	~
SITING		~
Initial Settlement/ Subdivision Plan	1873 Joness Plan.	
Current Siting	Set back from street.	
GREEN PROCESSION	I LANDSCAPING	
Mature Tree(s)	Mature tree present within the side yard.	~
Greenery	Open grassy lawn peppered with some planted shrub- bery. Paved driveway at edge of property with a mean- dering parking pad.	~
EVIDENCE OF ETOBI	COKE CREEK	
Topography	n/a	х
Infrastructure	n/a	х







DESIGNATION STATUS		
Part IV		
Part V	Yes (Main Street South HCD)	
CONTRIBUTING BUIL	DING	х
ARCHITECTURE		х
Build Date	1960-1980	
Style	Ranch (Split Level)	
Estimated Alterations		
ASSOCIATION		х
Historic Owners/ Occupants, Other Associations		
CONTRIBUTING LANDSCAPE		~
SITING		~
Initial Settlement/ Subdivision Plan	1873 Joness Plan.	
Current Siting	Set back from street.	
GREEN PROCESSION	N LANDSCAPING	
Mature Tree(s)	Mature trees partially obscure residence near the front property line.	~
Greenery	Small circular driveway, and longer driveway at edge of property, both dominated by a large grassy lawn with planted shrubbery.	~
EVIDENCE OF ETOBICOKE CREEK		
Topography	n/a	х
Infrastructure	n/a	х







DESIGNATION STATUS		
Part IV		
Part V	Yes (Main Street South HCD)	
CONTRIBUTING BUILDIN	NG	~
ARCHITECTURE		~
Build Date	1941-1980	
Style	Revival (Dutch Colonial)	
Estimated Alterations	Portico added between 2012-14.	
ASSOCIATION		x
Historic Owners/ Occupants, Other Associations	n/a	
CONTRIBUTING LANDS	CAPE	~
SITING		~
Initial Settlement/ Subdivision Plan	1873 Jonoss Dian	
Current Siting	Set back from street.	
GREEN PROCESSION L	ANDSCAPING	
Mature Tree(s)	Mature trees present throughout lawn.	~
Greenery	Open grassy lawn peppered with formal planting sections and trees. Partially curvilinear pathway leads to front of house, and connects to a small driveway at the property edge.	~
EVIDENCE OF ETOBICOKE CREEK		
Topography	n/a	х
Infrastructure	n/a	х







DESIGNATION STATUS			
Part IV			
Part V	Yes (Main Street South HCD)		
CONTRIBUTING BUILDING		~	
ARCHITECTURE		1	
Build Date	1900		
Style	Vernacular Victorian		
Estimated Alterations	Estimated Alterations Front porch enclosed likely in 1960-70s. Rea addition may have occurred concurrently.		
ASSOCIATION		х	
Historic Owners/Occupants, Other Associations	. n/a		
CONTRIBUTING LANDSCAPE	CONTRIBUTING LANDSCAPE		
SITING		~	
Initial Settlement/Subdivision Plan 1873 Joness Plan.			
Current Siting Corner lot, set back from street.			
GREEN PROCESSION LANDSCAP	NG		
Mature Tree(s)	Mature trees line both street frontages, obstructing views of the residence.	~	
Greenery	Shrubbery planted along all property lines and in front of the residence. Large open grassy lawn peppered with trees and a small footpath to the front door.	~	
EVIDENCE OF ETOBICOKE CREEK			
Topography	n/a	х	
Infrastructure	n/a	х	







DESIGNATION STATUS				
Part IV				
Part V	Yes (Main Street South HCD)	Ţ.		
CONTRIBUTING BUILDING		~		
ARCHITECTURE		~		
Build Date	1920			
Style	Edwardian (Foursquare)			
Estimated Alterations	Estimated Alterations South-side sunporch is a later addition. May have bee added concurrently with the rear attached garage.			
ASSOCIATION		x		
Historic Owners/Occupants, Other Associations	n/a			
CONTRIBUTING LANDSCAPE				
SITING		~		
Initial Settlement/Subdivision Plan	1873 Joness Plan.			
Current Siting	Current Siting Corner lot, set back from street.			
GREEN PROCESSION LANDSCAP	NG			
Mature Tree(s)	Mature trees present throughout the lawn and along the south property line.	~		
Greenery	Very large open grassy lawn peppered with land- scaped beds and trees. Lawn partially bordered with a small retaining wall at the street edge.	~		
EVIDENCE OF ETOBICOKE CREEK				
Topography	n/a	х		
Infrastructure	n/a	х		







DESIGNATION STATUS		
Part IV	Yes (By-law #33-2006)	
Part V	Yes (Main Street South HCD)	
CONTRIBUTING B	UILDING	
ARCHITECTURE		~
Build Date	1870-1880	
Style	Gothic Revival	
Estimated Alterations	Large front portico and upper balcony are alterations.	
ASSOCIATION		~
Historic Owners/ Occupants, Other Associations	David Kirkwood and family. Known as the Kirkwood House.	
CONTRIBUTING LANDSCAPE		~
SITING		~
Initial Settlement/ Subdivision Plan		
Current Siting	Set back from street.	
GREEN PROCESS	SION LANDSCAPING	
Mature Tree(s)	Mature trees present throughout lawn.	~
Greenery	Large grassy lawn enclosed by prominent modern retaining wall. Landscaped beds planted throughout. Shrubs line pedes- trian approach to front entrance. Driveway at property edge with a paved parking pad encroaching into front yard.	~
EVIDENCE OF ETOBICOKE CREEK		
Topography	n/a	х
Infrastructure	n/a	х







DESIGNATION STA	TUS	>>
Part IV		
Part V	Yes (Main Street South HCD)	
CONTRIBUTING BI	JILDING	x
ARCHITECTURE		x
Build Date	1950-1980	
Style	Ranch	
Estimated Alterations		
ASSOCIATION		x
Historic Owners/ Occupants, Other Associations	n/a	
CONTRIBUTING LA	ANDSCAPE	~
SITING		~
Initial Settlement/ Subdivision Plan	1873 Joness Plan.	
Current Siting	Set back from street.	
GREEN PROCESS	ION LANDSCAPING	
Mature Tree(s)	Mature trees partially screen residence.	~
Greenery	Set within an open, grassy lawn within a minor modern retaining wall. Long straight driveway at edge of property.	~
EVIDENCE OF ETOBICOKE CREEK		
Topography	n/a	x
Infrastructure	n/a	х





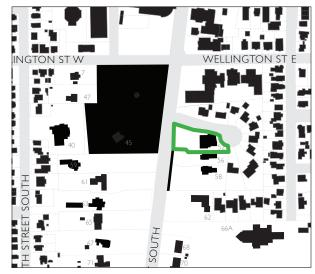
# EAST SIDE OF MAIN STREET SOUTH

THIS INFO SHEETS IN THIS SECTION PRESENT A HIGH-LEVEL OVERVIEW OF THE EACH PROPERTY IN THE DISTRICT. THEY DO NOT CONSTITUTE A COMPREHENSIVE OUTLINE OF THE HISTORICAL BACKGROUND AND FEATURES OF EACH ADDRESS.



DESIGNATION ST	ATUS	
Part IV		
Part V	Yes (Main Street South HCD)	
ARCHITECTURE		$\overline{}$
Build Date	1850-1870	
Style	Italianate	
Estimated Alterations	Porch support alterations, alterations to exterior clac ding, addition of a full-width balcony above veranda	
ASSOCIATION		~
Historic Owners/ Occupants, Other Associations	Christopher Stork, businessman. The Bull family.	
CONTRIBUTING LANDSCAPE		
SITING		~
Initial Settlement/ Subdivision Plan		
Current Siting	Corner lot, deep setback from street.	
GREEN PROCESS	SION LANDSCAPING	
Mature Tree(s)	Some mature trees present close to the front of the building, far from street.	х
Greenery	Hedges, formal gardens and planted beds present closer to front of building, but setback is domi- nated by a large paved parking lot.	x
EVIDENCE OF ETOBICOKE CREEK		
Topography	n/a	х
	n/a	

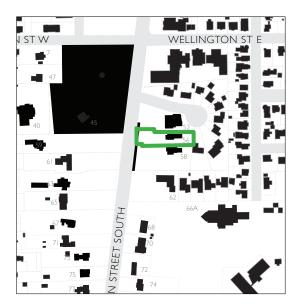






DESIGNATION STATUS			
Part IV			
Part V	Yes (Main Street South HCD)		
CONTRIBUTING BUILDING		~	
ARCHITECTURE		~	
Build Date	1880		
Style	Italianate		
Estimated Alterations			
ASSOCIATION		~	
Historic Owners/Occupants, Other Associations	The Stork family and the Hewetson family.		
CONTRIBUTING LANDSCAF	PE	~	
SITING		~	
Initial Settlement/ Subdivision Plan	Settlement around Etobicoke Creek		
Current Siting	Deep setback from street.		
GREEN PROCESSION LAND	DSCAPING		
Mature Tree(s)	Mature trees present throughout lawn.	~	
Greenery	Very large open grassy lawn. Long meandering gravel driveway shared with 58 Main St. S.	~	
EVIDENCE OF ETOBICOKE CREEK			
Topography	Small incline reflects the historic river valley.	~	
Infrastructure	Posts of historic bridge over Etobicoke Creek connecting 56 and 58 Main St. S. to the street remain at the edges of their shared driveway. Creek retaining wall remains near property line.	~	

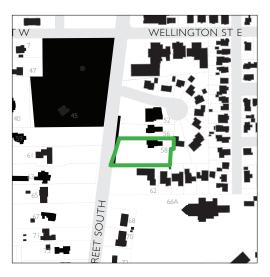






DESIGNATION STATUS		
Part IV		
Part V	Yes (Main Street South HCD)	
CONTRIBUTING BUILDING		
ARCHITECTURE		~
Build Date	1881	
Style	Italianate	
Estimated Alterations	Porch supports appear to have been altered.	
ASSOCIATION		~
Historic Owners/Occupants, Other Associations	The Stork family and the Robinson family, both promin in business in Brampton over the 19 <sup>th</sup> and 20 <sup>th</sup> centurie	
CONTRIBUTING LANDSCAF	ΡE	
SITING		~
Initial Settlement/ Subdivision Plan	Settlement around Etobicoke Creek	
Current Siting		
GREEN PROCESSION LAN	DSCAPING	
Mature Tree(s)	Mature trees present on lawn, and lining the street edge, obscuring views of the residence.	~
Greenery	Very large open grassy lawn. Long meandering gravel driveway shared with 56 Main St. S.	~
EVIDENCE OF ETOBICOKE	CREEK	
Topography	Small incline reflects the historic river valley.	~
Infrastructure	Posts of historic bridge over Etobicoke Creek connecting 56 and 58 Main St. S. to the street remain at the edges of their shared driveway. Creek retaining wall remains near property line.	~








DESIGNATION STATUS		
Part IV		
Part V	Yes (Main Street South HCD)	
CONTRIBUTING BUILDING		x
ARCHITECTURE		x
Build Date	1950-1970	
Style	Ranch	
Estimated Alterations		
ASSOCIATION		x
Historic Owners/Occupants, Other Associations	n/a	
CONTRIBUTING LANDSCAF	Έ	~
SITING		x
Initial Settlement/ Subdivision Plan	Settlement around Etobicoke Creek	
Current Siting	Corner lot. Set back from Main Street South. Set back not in line with adjacc original residences around Etobicoke Creek.	
GREEN PROCESSION LANE	DSCAPING	
Mature Tree(s)	Mature and semi-mature trees present throughout lawn, partially obscuring views of residence.	~
Greenery	Large open grassy lawn peppered with trees. Long meandering gravel driveway connecting to both Main St. S. and Woodbrook Dr.	~
EVIDENCE OF ETOBICOKE	CREEK	
Topography	n/a	х
Infrastructure	n/a	х



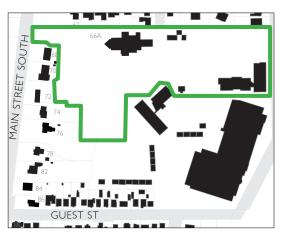


## 66A MAIN STREET SOUTH (ST. MARY'S CHURCH)



Yes (Main Street South HCD)	
	1
	~
1960	
Mid-Century Modern (Ecclesiastical)	
	х
n/a	
E	~
	~
Settlement around Etobicoke Creek	
Set far back from street due to the former curve the Etobicoke Creek through the lot.	of
DSCAPING	
Mature willow tree obscures the building from the street.	~
Street frontage dominated by paved driveway.	х
CREEK	
n/a	х
n/a	х
	1960         Mid-Century Modern (Ecclesiastical)         n/a         E         Settlement around Etobicoke Creek         Set far back from street due to the former curve the Etobicoke Creek through the lot.         DSCAPING         Mature willow tree obscures the building from the street.         Street frontage dominated by paved driveway.         CREEK         n/a







DESIGNATION STATUS			
Part IV			
Part V	Yes (Main Street South HCD)		
CONTRIBUTING BUILDING		~	
ARCHITECTURE		~	
Build Date	1956-1970		
Style	Ranch		
Estimated Alterations			
ASSOCIATION		x	
Historic Owners/Occupants, Other Associations	n/a		
CONTRIBUTING LANDSCAF	CONTRIBUTING LANDSCAPE		
SITING		х	
Initial Settlement/ Subdivision Plan	Settlement around Etobicoke Creek		
Current Siting	Built within the former Etobicoke Creek floodplain development would historically have been unlikely		
GREEN PROCESSION LAND	DSCAPING		
Mature Tree(s)	Mature trees within front lawn and lining side property lines.	~	
Greenery	Large grassy lawn with gravel circular driveway, bordered and obscured from view by hedges.	~	
EVIDENCE OF ETOBICOKE CREEK			
Topography	The property's slight slope away from the street reflects the historic Etobicoke Creek route behind the existing residence.	~	
Infrastructure	n/a	х	

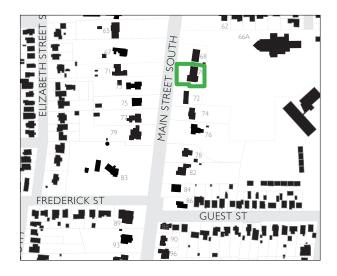






DESIGNATION STATUS		
Part IV		
Part V	Yes (Main Street South HCD)	
CONTRIBUTING BUILDING		x
ARCHITECTURE		x
Build Date	1950-1980	
Style	Ranch	
Estimated Alterations		
ASSOCIATION		x
Historic Owners/Occupants, Other Associations	n/a	
CONTRIBUTING LANDSCAF	ΡĒ	~
SITING		х
Initial Settlement/ Subdivision Plan	Settlement around Etobicoke Creek	
Current Siting	Built within the former Etobicoke Creek floodplain, development would historicall have been unlikely.	у
GREEN PROCESSION LAND	DSCAPING	
Mature Tree(s)	Mature and semi-mature trees partially obscure views of residence.	~
Greenery	Large grassy lawn with gravel circular driveway by the street, and secondary gravel driveway sloping down to inte- grated garages.	~
EVIDENCE OF ETOBICOKE CREEK		
Topography	The property's slope away from the street reflects the historic Etobicoke Creek route behind the residence.	~
Infrastructure	n/a	х







DESIGNATION STATUS		
Part IV		
Part V	Yes (Main Street South HCD)	
CONTRIBUTING BUILDING		~
ARCHITECTURE		~
Build Date	1957	
Style	Mid-Century Modern	
Estimated Alterations		
ASSOCIATION		x
Historic Owners/Occupants, Other Associations	n/a	
CONTRIBUTING LANDSCAPE		~
SITING		x
Initial Settlement/Subdivision Plan	Settlement around Etobicoke Creek	
Current Siting	Current Siting Built within the former Etobicoke Creek flood- plain, development would historically have bee unlikely.	
GREEN PROCESSION LANDSCAF	PING	
Mature Tree(s)	Mature trees present within lawn.	~
Greenery	Large open grassy lawn, with a large gravel parking pad at the north edge of the prop- erty. Shrubbery and planted landscaped beds throughout the lawn.	~
EVIDENCE OF ETOBICOKE CREE	к	
Topography	The property's slope away from the street reflects the historic Etobicoke Creek route behind the residence.	~
Infrastructure		х

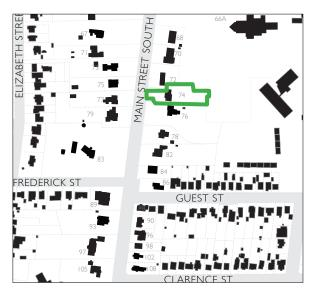






DESIGNATION STAT	eu	
Part IV		
Part V	Yes (Main Street South HCD)	
CONTRIBUTING BUI	LDING	x
ARCHITECTURE		x
Build Date	1965-1980	
Style	New Traditional	
Estimated Alterations		
ASSOCIATION		х
Historic Owners/ Occupants, Other Associations	n/a	
CONTRIBUTING LAN	IDSCAPE	~
SITING		х
Initial Settlement/ Subdivision Plan	Settlement around Etobicoke Creek	
Current Siting	Set on the edge of the historic Etobicoke Creek flo plain, where development would historically have been unlikely.	od-
GREEN PROCESSIO	N LANDSCAPING	
Mature Tree(s)	Mature trees present on lawn.	~
Greenery	Large open grassy lawn and a paved circular driveway, with a straight paved extension toward the garages at the north edge of the property.	~
EVIDENCE OF ETOB	ICOKE CREEK	
Topography	n/a	х
Infrastructure	n/a	х







DESIGNATION STA	TUS	
Part IV		
Part V	Yes (Main Street South HCD)	
CONTRIBUTING BU	JILDING	~
ARCHITECTURE		~
Build Date	1875	
Style	Vernacular Victorian	
Estimated Alterations		
ASSOCIATION		~
Historic Owners/ Occupants, Other	The Clark family, the Austin family and the Jackson family.	
Associations	Former Brampton Mayor F. W. Wegenast.	
CONTRIBUTING LANDSCAPE		~
SITING		~
Initial Settlement/ Subdivision Plan	Settlement around Etobicoke Creek	
Current Siting Set back from the street.		
GREEN PROCESS	GREEN PROCESSION LANDSCAPING	
Mature Tree(s)	Mature trees present at the street edge and along the driveway.	~
Greenery	Very large open grassy lawn with small straight driveway at the south property edge.	<
EVIDENCE OF ETOBICOKE CREEK		
Topography	n/a	х
Infrastructure	n/a	х







DESIGNATION STATUS		
Part IV		
Part V	Yes (Main Street South HCD)	
CONTRIBUTING BUILDING		~
ARCHITECTURE		~
Build Date	1920-1940	
Style	Edwardian	
Estimated Alterations		
ASSOCIATION		x
Historic Owners/Occupants, Other Associations	n/a	
CONTRIBUTING LANDSCAF	PE	
SITING		~
Initial Settlement/ Subdivision Plan	Settlement around Etobicoke Creek	
Current Siting	Set back from the street.	
GREEN PROCESSION LAN	DSCAPING	
Mature Tree(s)	Mature trees present throughout lawn.	~
Greenery	Formally manicured gardens with wrought-iron fencing, hedge-lined curvilinear paths and landscaped beds/planters by the street. Driveway at the south property edge curves into a parking pad screened with hedges by the residence.	~
EVIDENCE OF ETOBICOKE	CREEK	
Topography	n/a	х
	n/a	x

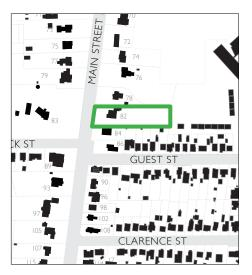






DESIGNATION STATUS		
Part IV		
Part V	Yes (Main Street South HCD)	
CONTRIBUTING BUILDING		~
ARCHITECTURE		~
Build Date	1920-1940	
Style	Revival (Tudor)	
Estimated Alterations	Windows have been replaced, and quoining is not origina Current stucco and stone cladding is likely not original.	I.
ASSOCIATION		x
Historic Owners/Occupants, Other Associations	n/a	
CONTRIBUTING LANDSCAF	PE	
SITING		~
Initial Settlement/ Subdivision Plan	Settlement around Etobicoke Creek	
Current Siting	Set slightly back from the street.	
GREEN PROCESSION LANE	DSCAPING	
Mature Tree(s)	Mature trees present throughout lawn.	~
Greenery	Paved circular driveway with grassy lawn on each side.	~
EVIDENCE OF ETOBICOKE	CREEK	
Topography	n/a	x
Infrastructure	n/a	х







DESIGNATION STATUS		
Part IV		
Part V	Yes (Main Street South HCD)	
CONTRIBUTING BUILDING		
ARCHITECTURE		~
Build Date	1860	
Style	Ontario Farmhouse	
Estimated Alterations	Three gable dormers are later additions Building original exhibited Gothic Reviv Ontario Farmhouse style, but alteration over time introduced a Georgian influer	al/ s
ASSOCIATION		х
Historic Owners/Occupants, Other Associations	n/a	
CONTRIBUTING LANDSCAF	PE	~
CONTRIBUTING LANDSCAF	PE	<ul> <li></li> <li></li> </ul>
	PE Settlement around Etobicoke Creek	<ul> <li></li> <li></li> </ul>
SITING Initial Settlement/		<ul> <li>✓</li> <li>✓</li> </ul>
SITING Initial Settlement/ Subdivision Plan	Settlement around Etobicoke Creek Set slightly back from the street.	✓ ✓
SITING Initial Settlement/ Subdivision Plan Current Siting	Settlement around Etobicoke Creek Set slightly back from the street.	✓ ✓ ✓
SITING Initial Settlement/ Subdivision Plan Current Siting GREEN PROCESSION LAND	Settlement around Etobicoke Creek Set slightly back from the street. DSCAPING Mature trees present in front and	->
SITING Initial Settlement/ Subdivision Plan Current Siting GREEN PROCESSION LAND Mature Tree(s)	Settlement around Etobicoke Creek Set slightly back from the street. DSCAPING Mature trees present in front and side yard. Open grassy lawn. Small straight paved driveway at south edge.	<ul> <li>✓</li> <li>✓&lt;</li></ul>
SITING Initial Settlement/ Subdivision Plan Current Siting GREEN PROCESSION LANI Mature Tree(s) Greenery	Settlement around Etobicoke Creek Set slightly back from the street. DSCAPING Mature trees present in front and side yard. Open grassy lawn. Small straight paved driveway at south edge.	✓ ✓ ✓ ✓ ×







DESIGNATION STATUS		
Part IV		
Part V	Yes (Main Street South HCD)	
CONTRIBUTING BUILDING		~
ARCHITECTURE		~
Build Date	1900	
Style	Edwardian	
Estimated Alterations		
ASSOCIATION		х
Historic Owners/Occupants, Other Associations	n/a	
CONTRIBUTING LANDSCAF	PE	~
SITING		~
Initial Settlement/ Subdivision Plan	Settlement around Etobicoke Creek	
Current Siting	Corner lot, set back from the street.	
GREEN PROCESSION LAND	DSCAPING	
Mature Tree(s)	Many mature trees present throughout lawn.	~
Greenery	Very large open grassy lawn. Small long paved pedestrian path to house.	~
EVIDENCE OF ETOBICOKE CREEK		
Topography	n/a	х
Infrastructure	n/a	х







DESIGNATION STATUS		
Part IV		
Part V	Yes (Main Street South HCD)	
CONTRIBUTING BUILDING		x
ARCHITECTURE		x
Build Date	1945-1980	
Style	Ranch	
Estimated Alterations		
ASSOCIATION		x
Historic Owners/Occupants, Other Associations	n/a	
CONTRIBUTING LANDSCAF	PE	~
SITING		~
Initial Settlement/ Subdivision Plan	1854 Guest Plan	
Current Siting	Corner lot, very limited setback from stre	et.
GREEN PROCESSION LAN	DSCAPING	
Mature Tree(s)	Two semi-mature trees present in yard.	х
Greenery	Small open grassy lawn with some plantings by the house. Small paved parking pads on each side of lawn.	~
EVIDENCE OF ETOBICOKE	CREEK	
Topography	n/a	х
Infrastructure	n/a	х







DESIGNATION STATUS		
Part IV		
Part V	Yes (Main Street South HCD)	
CONTRIBUTING BUILDING		х
ARCHITECTURE		х
Build Date	1940-1955	
Style	Wartime Housing	
Estimated Alterations	Ontario Farmhouse-style centred cross gable may be a later addition. Shed dormer may also be an addition. South-side extension is a later addition (1960-70s	-
ASSOCIATION		х
Historic Owners/Occupants, Other Associations	n/a	
CONTRIBUTING LANDSCAF	PE	~
SITING		~
Initial Settlement/ Subdivision Plan	1854 Guest Plan	
Current Siting	Very limited setback from the street.	
GREEN PROCESSION LAND	DSCAPING	
Mature Tree(s)	n/a	х
Greenery	Full front yard covered with paved parking pad, with very minimal grass at edges.	х
EVIDENCE OF ETOBICOKE CREEK		
Topography	n/a	х
Infrastructure	n/a	х

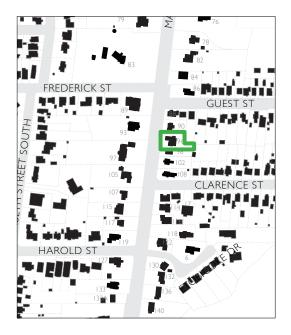






DESIGNATION STATUS		
Part IV		
Part V	Yes (Main Street South HCD)	
CONTRIBUTING BUILDING		~
ARCHITECTURE		~
Build Date	1900-1940	
Style	Vernacular Victorian	
Estimated Alterations	South side extension is a later addition (both the steeply-pitched cross hip and the front-facing garage	je).
	Porch enclosure is not original.	
ASSOCIATION		х
Historic Owners/Occupants, Other Associations	n/a	
CONTRIBUTING LANDSCAF	PE	~
SITING		~
Initial Settlement/ Subdivision Plan	1854 Guest Plan	
Current Siting	Very limited setback from the street.	
GREEN PROCESSION LAN	DSCAPING	
Mature Tree(s)	Trees of varying maturity present throughout lawn.	~
Greenery	Small open grassy lawn, with predominant paved parking pad at south end.	х
EVIDENCE OF ETOBICOKE CREEK		
Topography	n/a	х
Infrastructure	n/a	х







DESIGNATION STATUS		
Part IV		
Part V	Yes (Main Street South HCD)	
CONTRIBUTING BUILDING		x
ARCHITECTURE		x
Build Date	1940-1955	
Style	Wartime Housing	
Estimated Alterations	Cladding and windows altered between 2009 and 2014.	
ASSOCIATION		x
Historic Owners/Occupants, Other Associations	n/a	
CONTRIBUTING LANDSCAF	ΡE	~
SITING		~
Initial Settlement/ Subdivision Plan	1854 Guest Plan	
Current Siting	Very limited setback from the street.	
GREEN PROCESSION LAN	DSCAPING	
Mature Tree(s)	Mature tree present in front yard.	~
Greenery	Lawn dominated by large paved driveway and pathway, with small grassy lawn at north edge of property.	x
EVIDENCE OF ETOBICOKE CREEK		
Topography	n/a	х
Infrastructure	n/a	х







DESIGNATION STATUS		
Part IV		
Part V	Yes (Main Street South HCD)	
CONTRIBUTING BUILDING		~
ARCHITECTURE		~
Build Date	1870-1888	
Style	Ontario Farmhouse	
Estimated Alterations	Bay windows with diamond patterning are likely alteration (perhaps c.1910-20s) Front portico is a later addition. Building has be reclad in vinyl siding.	
ASSOCIATION		х
Historic Owners/Occupants, Other Associations		
CONTRIBUTING LANDSCAP	Έ	~
SITING		~
Initial Settlement/ Subdivision Plan	1854 Guest Plan	
Current Siting	Very limited setback from the street.	
GREEN PROCESSION LANE	SCAPING	
Mature Tree(s)	Trees of varying maturity present in small grassy areas in front yard.	~
Greenery	Very large paved circular driveway. Front yard dominated by paving.	х
EVIDENCE OF ETOBICOKE CREEK		
Topography	n/a	х
Infrastructure	n/a	х








DESIGNATION STATUS		
Part IV		
Part V	Yes (Main Street South HCD)	
CONTRIBUTING BUILDING		~
ARCHITECTURE		~
Build Date	1887	
Style	Italianate	
Estimated Alterations		
ASSOCIATION		х
Historic Owners/Occupants, Other Associations	n/a	
CONTRIBUTING LANDSCAPE		
SITING		~
Initial Settlement/ Subdivision Plan	1854 Guest Plan	
Current Siting	Corner lot, very limited setback from stre	et.
GREEN PROCESSION LAND	DSCAPING	
Mature Tree(s)	Mature trees present at corner of lot.	~
Greenery	Small grassy lawn, but street frontage dominated by large paved parking pad.	x
EVIDENCE OF ETOBICOKE CREEK		
Topography	n/a	х
Infrastructure	n/a	х

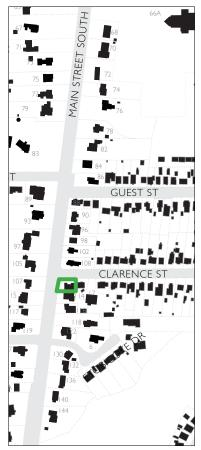




# **13 CLARENCE STREET**



DESIGNATION STATUS		
Part IV		
Part V	Yes (Main Street South HCD)	
CONTRIBUTING BUILDING		x
ARCHITECTURE		х
Build Date	1950-1970	
Style	Ranch	
Estimated Alterations		
ASSOCIATION		x
Historic Owners/Occupants, Other Associations	n/a	
CONTRIBUTING LANDSCAF	PE	~
SITING		~
Initial Settlement/ Subdivision Plan	1873 Joness Plan	
Current Siting	Corner lot, set slightly back from Main Street South (side yard set	back).
GREEN PROCESSION LAND	DSCAPING	
Mature Tree(s)	Semi-mature tree present in side yard. Mature trees and shrub- bery within fence along side yard.	~
Greenery	Partially fenced-in grassy lawn.	~
EVIDENCE OF ETOBICOKE CREEK		
Topography	n/a	x
Infrastructure	n/a	х





DESIGNATION STATUS		
Part IV		
Part V	Yes (Main Street South HCD)	
CONTRIBUTING BUILDING		~
ARCHITECTURE		~
Build Date	1950	
Style	Ranch	
Estimated Alterations		
ASSOCIATION		~
	Built as a centrepiece model home by the Credit Valley Stone Company.	
Historic Owners/Occupants, Other Associations	Some of the stone used came from the Pottsville sandstone quarry, the supplier for Frank Lloyd Wright's "Fallingwater" in Pennsylvania.	
	Believed to be the first post-war Ranch-style home built in Brampton.	
CONTRIBUTING LANDSCAP	PE	$\checkmark$
SITING		~
Initial Settlement/ Subdivision Plan	1873 Joness Plan	
Current Siting	Set slightly back from the street.	
GREEN PROCESSION LAN	DSCAPING	
Mature Tree(s)	Mature trees in yard partially obscure views of the residence.	~
Greenery	Large grassy lawn, with small straight paved driveway at south property edge.	~
EVIDENCE OF ETOBICOKE CREEK		
Topography	n/a	х
Infrastructure	n/a	х







DESIGNATION STATUS		
Part IV		
Part V	Yes (Main Street South HCD)	
CONTRIBUTING BUILDING		х
ARCHITECTURE		x
Build Date	1950-1980	
Style	Mid-Century Modern	
Estimated Alterations		
ASSOCIATION		х
Historic Owners/Occupants, n/a Other Associations		
CONTRIBUTING LANDSCAF	PE	~
SITING		~
Initial Settlement/ Subdivision Plan	1873 Joness Plan	
Current Siting	Set slightly back from the street.	
GREEN PROCESSION LANI	DSCAPING	
Mature Tree(s)	Mature trees present at edges of yard.	~
Greenery	Small grassy lawn and hedge line by the street, but front yard dominated by large parking pad of patterned pavers.	x
EVIDENCE OF ETOBICOKE CREEK		
Topography	n/a	х
Infrastructure	n/a	х





MAIN STREET SOUTH HERITAGE CONSERVATION DISTRICT | PROPERTY INFO SHEETS



DESIGNATION STATUS		
Part IV		
Part V	Yes (Main Street South HCD)	
CONTRIBUTING BUILDING		
ARCHITECTURE		~
Build Date	1890s	
Style	Queen Anne	
Estimated Alterations		
ASSOCIATION		~
Historic Owners/Occupants, Other Associations	The Bull family	
CONTRIBUTING LANDSCAF	PE	
SITING		~
Initial Settlement/ Subdivision Plan	Bull Estate	
Current Siting	Set very far back from the street.	
GREEN PROCESSION LAND	DSCAPING	
Mature Tree(s)	Mature trees present throughout lawn.	~
Greenery	Very large grassy lawn with planted shrubbery by the street and plantings by the residence. Long paved straight driveway with small parking pad by the street.	~
EVIDENCE OF ETOBICOKE CREEK		
Topography	n/a	х
Infrastructure	n/a	х





MAIN STREET SOUTH HERITAGE CONSERVATION DISTRICT | PROPERTY INFO SHEETS

# **6 ETOBICOKE DRIVE**



DESIGNATION ST	ATUS	
Part IV		
Part V	Yes (Main Street South HCD)	
CONTRIBUTING B	UILDING	
ARCHITECTURE		~
Build Date	1880-1890	
Style	Queen Anne	
Estimated Alterations	Front porch and balcony supports and balustrade appear to have been altered (perhaps c. 1910-20s). Mid-century addition to the east.	
ASSOCIATION		~
Historic Owners/ Occupants, Other Associations	Harper Bull, three-time Brampton Mayor, and Justice of the Peace. Original address is 122 Main St. S., although the front elevation is orien toward the south, away from the street. Built in the same style as the ac cent Queen Anne residence at 118 Main St. S.	
CONTRIBUTING L	ANDSCAPE	~
SITING		~
Initial Settlement/ Subdivision Plan	Bull Estate	
Current Siting	Set very far back from the street, with side elevation fronting onto Main S. Now located behind 122 Main St. S.	St.
GREEN PROCESS	SION LANDSCAPING	
Mature Tree(s)	Mature trees present throughout lawn.	~
Greenery	Large open grassy lawn, with small circular drive in front of residence.	~
EVIDENCE OF ET	OBICOKE CREEK	
Topography	n/a	х
Infrastructure	n/a	х







DESIGNATION STATUS			
Part IV			
Part V	Yes (Main Street South HCD)		
CONTRIBUTING BUILDING		x	
ARCHITECTURE		x	
Build Date	1980-2010		
Style	New Traditional		
Estimated Alterations			
ASSOCIATION		x	
Historic Owners/Occupants, Other Associations	n/a		
CONTRIBUTING LANDSCAF	PE	~	
SITING		~	
Initial Settlement/ Subdivision Plan	1873 Joness Plan		
Current Siting	Current Siting Corner lot, set slightly back from the street, consistent with properties subdivided in the Joness Plan, despite being subdivided from the Bull Estate.		
GREEN PROCESSION LANI	DSCAPING		
Mature Tree(s)	Mature trees present throughout lawn.	~	
Greenery	Large open grassy lawn with small pedestrian path.	~	
EVIDENCE OF ETOBICOKE CREEK			
Topography	n/a	х	
Infrastructure	n/a	х	





ERV



DESIGNATION STATUS		
Part IV		
Part V	Yes (Main Street South HCD)	
CONTRIBUTING BUILDING		x
ARCHITECTURE		x
Build Date	1950-1980s	
Style	New Traditional	
Estimated Alterations	Upper storey may be a later addition, but this is unc	lear.
ASSOCIATION		x
Historic Owners/Occupants, Other Associations	n/a	
CONTRIBUTING LANDSCAPE		
SITING		
Initial Settlement/ Subdivision Plan		
Current Siting	Current Siting Corner lot, set slightly back from the street. Orientation partially toward Elizabeth Street marks siting as distinct from the Joness Plan.	
GREEN PROCESSION LAND	DSCAPING	
Mature Tree(s)	n/a	х
Greenery	Large open grassy lawn, with small driveway off the side street. Small hedges line the driveway.	~
EVIDENCE OF ETOBICOKE CREEK		
Topography	Rolling lawn reflects the ridge above the historic Etobicoke Creek ravine behind the property.	~
Infrastructure	n/a	х



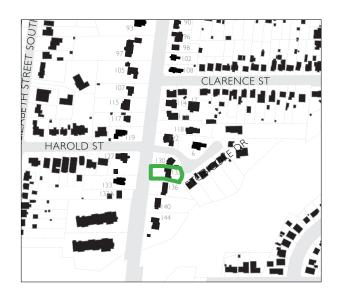


EBA



DESIGNATION STATUS		
Part IV		
Part V	Yes (Main Street South HCD)	
CONTRIBUTING BUILDING		x
ARCHITECTURE		x
Build Date	1950-1970	
Style	Ranch	
Estimated Alterations		
ASSOCIATION		x
Historic Owners/Occupants, Other Associations	n/a	
CONTRIBUTING LANDSCAF	ΡE	~
SITING		~
Initial Settlement/ Subdivision Plan	1873 Joness Plan	
Current Siting	Set slightly back from the street.	
GREEN PROCESSION LAN	DSCAPING	
Mature Tree(s)	Mature trees throughout lawn partially obscure view of residence.	~
Greenery	Large open grassy lawn with straight paved driveway at south edge of prop- erty, with parking pad close to house. Driveway shared with 136 Main St. S.	~
EVIDENCE OF ETOBICOKE CREEK		
Topography	Rolling lawn reflects the ridge above the historic Etobicoke Creek ravine behind the property.	~
Infrastructure	n/a	х

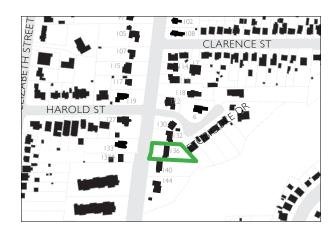






DESIGNATION STATUS		
Part IV		
Part V	Yes (Main Street South HCD)	
CONTRIBUTING BUILDING		x
ARCHITECTURE		x
Build Date	1950-1970	
Style	Ranch	
Estimated Alterations	Two front-gabled dormers may be later additions.	
ASSOCIATION		х
Historic Owners/Occupants, Other Associations	n/a	
CONTRIBUTING LANDSCAF	PE	~
SITING		~
Initial Settlement/ Subdivision Plan	1873 Joness Plan	
Current Siting	Set slightly back from the street.	
GREEN PROCESSION LAND	DSCAPING	
Mature Tree(s)	Two mature trees present on lawn, as well as others of varying maturity.	~
Greenery	Front yard dominated by large paved circular driveway (north access shared with 132 Main St. S.), with very small grassy lawn at street edge.	x
EVIDENCE OF ETOBICOKE CREEK		
Topography	Rolling lawn reflects the ridge above the historic Etobicoke Creek ravine behind the property.	~
Infrastructure	n/a	х

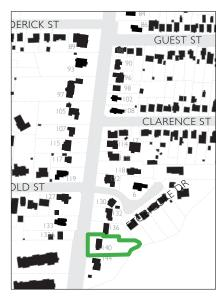






DESIGNATION STA	ATUS	
Part IV		
Part V	Yes (Main Street South HCD)	
CONTRIBUTING B	UILDING	~
ARCHITECTURE		~
Build Date	1900-1940	
Style	Revival (Colonial)	
Estimated Alterations	2015-17 alterations involved recladding the chimney in stone, replacing dormer fanlight/windows and removing the entrance transom and sidelig	
ASSOCIATION		x
Historic Owners/ Occupants, Other Associations	n/a	
CONTRIBUTING LA	ANDSCAPE	~
SITING		~
Initial Settlement/ Subdivision Plan	1873 Joness Plan	
Current Siting	Set slightly back from the street.	
GREEN PROCESS	ION LANDSCAPING	
Mature Tree(s)	Mature trees present throughout lawn.	~
Greenery	Paved circular driveway and grassy lawn on each side. Planted bed at the street edge, and hedges and landscaping at the driveway edges.	~
EVIDENCE OF ETC	DBICOKE CREEK	
Topography	n/a	х
Infrastructure	n/a	x







DESIGNATION STATUS		
Part IV		
Part V	Yes (Main Street South HCD)	
CONTRIBUTING BUILDING		~
ARCHITECTURE		~
Build Date	1880s	
Style	Ontario Farmhouse	
Estimated Alterations	Suspected to have originally been a south-facing Ont Farmhouse, since altered to face the street (west). Significant addition to the south side has altered the massing. Quoining, window hoods and street-facing portico and sunroom are alterations.	ario
ASSOCIATION		х
Historic Owners/Occupants, Other Associations	n/a	
CONTRIBUTING LANDSCAF	PE	~
SITING		х
Initial Settlement/ Subdivision Plan	1873 Joness Plan	
Current Siting	Set slightly back from the street. Orientation estimate have been changed from south-facing to west-facing.	
GREEN PROCESSION LANI	DSCAPING	
Mature Tree(s)	Mature trees present throughout lawn.	$\checkmark$
Greenery	Paved circular driveway and grassy lawn on each side, peppered with landscaped shrubbery.	~
EVIDENCE OF ETOBICOKE CREEK		
Topography	Slope at south edge of the property reflects historic Etobicoke Creek route.	~
Infrastructure	n/a	х



