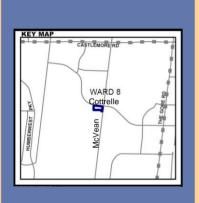


LET'S CONVECT

JINDAL DEVELOPMENTS LTD. - GAGNON WALKER DOMES LTD.

File: C08E08.008

Application to Amend the Official Plan and Zoning By-Law



Public Notice

July 11, 2018



Open House: 6:15 p.m. – 6:45 p.m. 1st floor atrium, City Hall



Public Meeting: 7:00 p.m., Boardroom WT-2C/2D in the West Tower of City Hall



City Hall 2 Wellington St. W. Brampton

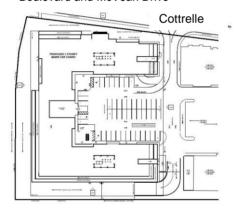
Information is available in an alternative/accessible format upon request.

Purpose and Effect

The purpose of this application is to Amend the Official Plan and Zoning By-law to permit the development of a 3-storey mixed-use building with commercial, retail and office uses at grade. The subject lands are located at the southwest corner of Cottrelle Boulevard and McVean Drive, and are municipally known as 1965 – 1975 Cottrelle Boulevard.

Details of Proposal:

- 3-storey mixed use building
- A total gross floor area of 9,125.4 sq. m.
- 2,953 sq. m. of commercial, retail and office uses on the 1st floor
- 76 apartment units on the 2nd and 3rd floors
- Use of existing access on Cottrelle Boulevard and McVean Drive



If you have received this notice as an owner of a property and the property contains <u>7 or more residential units</u>, the City requests that you post this notice in a location that is visible to all the residents, such as on a notice board in the lobby.

We value your input...

Any person may express their support, opposition or comments to this application.

How can I get involved?

- Attend the Public Meeting. AND/OR
- Send comments to LARYSA DUBICKI, Development Planner (905-874-3882) Larysa.Dubicki@brampton.ca AND/OR
- Mail / Fax comments to:
 Planning and Development Services Dept.
 2 Wellington Street West, 3rd Floor
 Brampton ON L6Y 4R2 or
 Fax: (905) 874-2099
- If you wish to be notified of the decision of the City in respect of a proposed plan of subdivision, on a zoning by-law amendment, adoption of an official plan amendment, or of the refusal of a request to amend the official plan, you must make a written request to the Clerk, City of Brampton, 2 Wellington Street West Brampton, ON L6Y 4R2.

More Information

For more information about this matter, including information about preserving your appeal rights contact the City Planner identified in this notice or visit City Hall, Third Floor, between 9:00 a.m. & 4:00 p.m. during the regular business week. Supporting studies and drawings that have been submitted with the application are available on the City's website under Current Development Applications on the Planning and Development page.

Note: In accordance with Official Plan policy, a recommendation report will be prepared by staff and presented to a future meeting of the Planning and Development Committee and forwarded to City Council for a decision. City Council will not adopt a proposed Official Plan Amendment or enact a proposed Zoning Bylaw or approve in principle a plan of subdivision until at least 30 days after the date of a statutory public meeting.

Important Information about making a submission


If a person or public body does not make oral submissions at a public meeting or make written submissions to the City of Brampton with respect to a proposed plan of subdivision, proposed official plan amendment or proposed zoning by-law amendment before the City gives or refuses to give approval to the draft plan of subdivision, or before a zoning by-law is passed, or before a proposed official plan amendment is adopted:

- (a) The person or public body is not entitled to appeal the decision of the City of Brampton to the Local Planning Appeal Tribunal; and,
- (b) The person or public body may not be added as a party to the hearing of an appeal before the Local Planning Appeal Tribunal unless, in the opinion of the Tribunal, there are reasonable grounds to do so.





APPENDIX 2 KEY MAP CASTLEMORE RD PRINCE-EDWARD-BLVD WARD 8 BERESFORE VALLEYRIDGE COBBLEHILL CALDERSTO M.S. VALLEY CREEK DR COTRELLEBIVO MCVEAN DR COTTRELLEBLVO ISLINGTON DR VINTONRIDGE DR DAYLILLY TERR ADASTRA PL PROPERTY LINE WARDS SUBJECT LAND **SCHOOLS GREENSPACE APPENDIX 2**



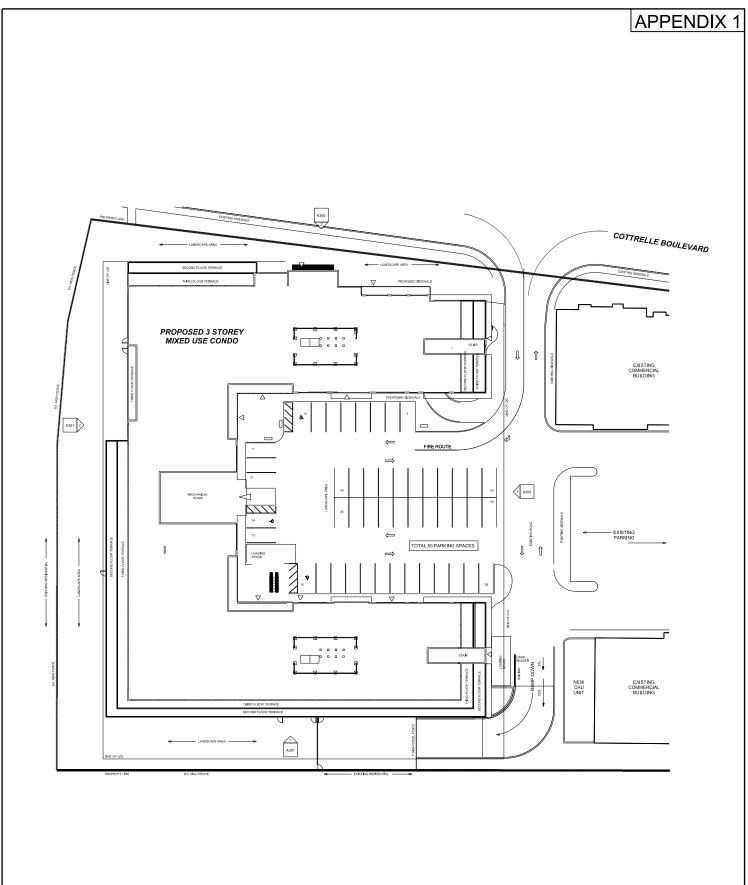
Metres

Date: 2018/03/21

LOCATION MAP

Glen Schnarr & Associates Incorporated - JINDAL DEVELOPMENTS LTD.

CITY FILE: C08E08.008





APPENDIX 1 CONCEPT SITE PLAN Glen Schnarr & Associates Inc. - JINDAL DEVELOPMENTS LTD.

CITY FILE: C08E08.008