

## THE CORPORATION OF THE CITY OF BRAMPTON

## **BY-LAW**

Number	45-87	_
of Lot	By-law 200-82 (part 7, Concession 2, in the geographic	

Township of Chinguacousy)

The council of The Corporation of the City of Brampton ENACTS as follows:

- 1. The zoning designation of the lands shown on Schedule A to this by-law is changed from AGRICULTURAL CLASS 1 (A1), as provided in By-law 861, to RESIDENTIAL SINGLE FAMILY B (R1B), RESIDENTIAL SINGLE FAMILY C (R1C), RESIDENTIAL SINGLE FAMILY D (R1D), RESIDENTIAL STREET TOWNHOUSES SECTION 258 (R3B-SECTION 258), INSTITUTIONAL ONE (I1) and OPEN SPACE (OS), as provided in By-law 200-82, such lands being part of Lot 7, Concession 2, West of Hurontario Street, in the geographic Township of Chinguacousy.
- 2. By-law 200-82, as amended, is hereby further amended:
  - (1) by including, within the land to which By-law 200-82 applies, the lands shown outlined on Schedule A to this by-law.
  - (2) by deleting the Key Map of Schedule A thereto, and substituting therefor Schedule B to this by-law.
  - (3) by adding thereto, as Sheet 38 of Schedule A, Schedule C to this by-law.
  - (4) by adding thereto the following section:
    - "258 The lands designated R3B Section 258 on Sheet 38 of Schedule A to this by-law:
      - 258.1 shall only be used for the purposes permitted in a R3B zone by section 13.2.1.
      - 258.2 shall be subject to the following requirements and restrictions:
        - (1) each dwelling unit shall have direct pedestrian

access from the front yard to the rear yard without having to pass through any habitable room.

- (2) the maximum number of dwelling units which may be attached shall not exceed 8.
- (3) the minimum lot area per dwelling unit shall be:

  Interior Lot 185 square metres

Corner Lot - 275 square metres

(4) the minimum lot width per dwelling unit shall be:

Interior Lot - 6 metres

Corner Lot - 9 metres

258.3 shall also be subject to the requirements and restrictions relating to the R3B zone and all the general provisions of this by-law which are not in conflict with the ones set out in section 258.2."

READ a FIRST, SECOND and THIRD TIME, and PASSED, in OPEN COUNCIL,

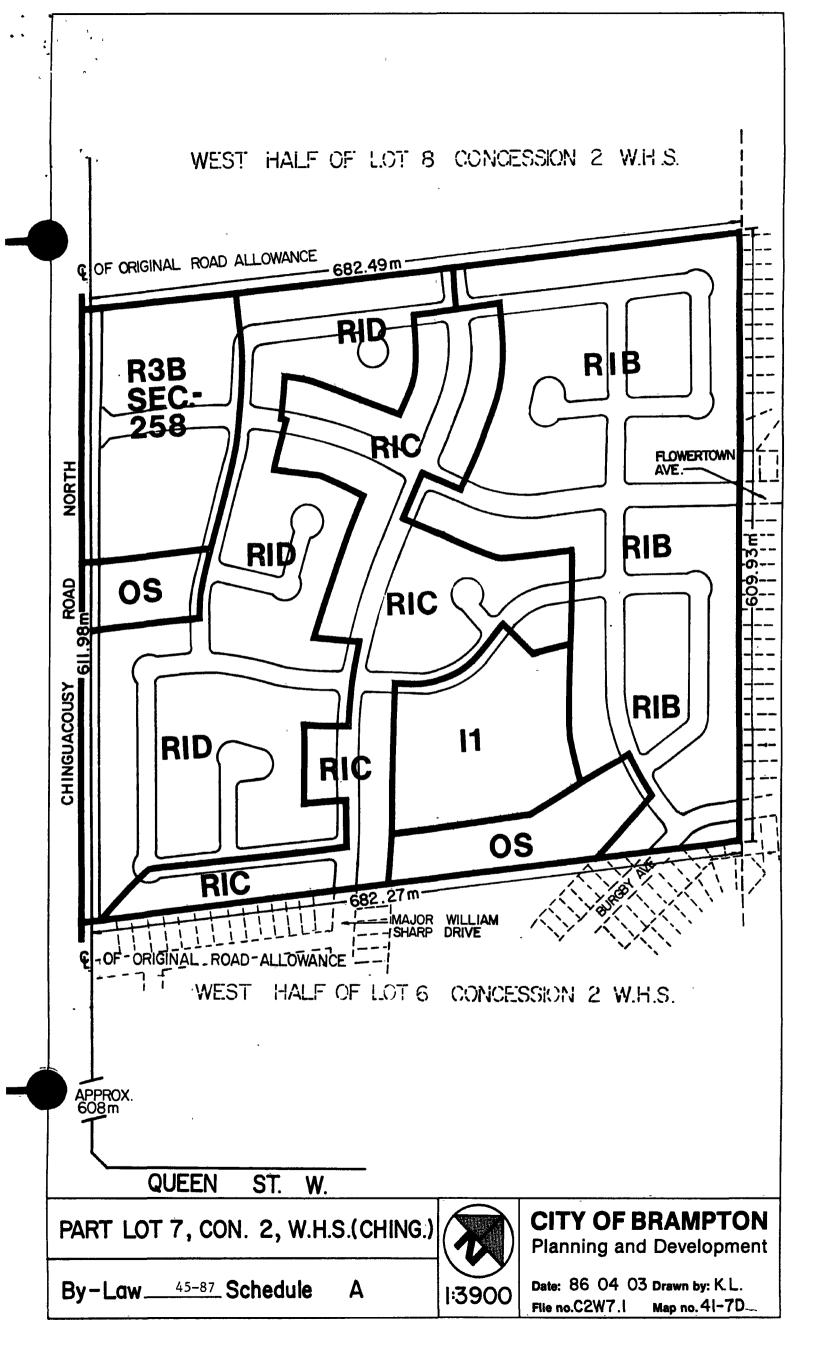
this 23rd day of February

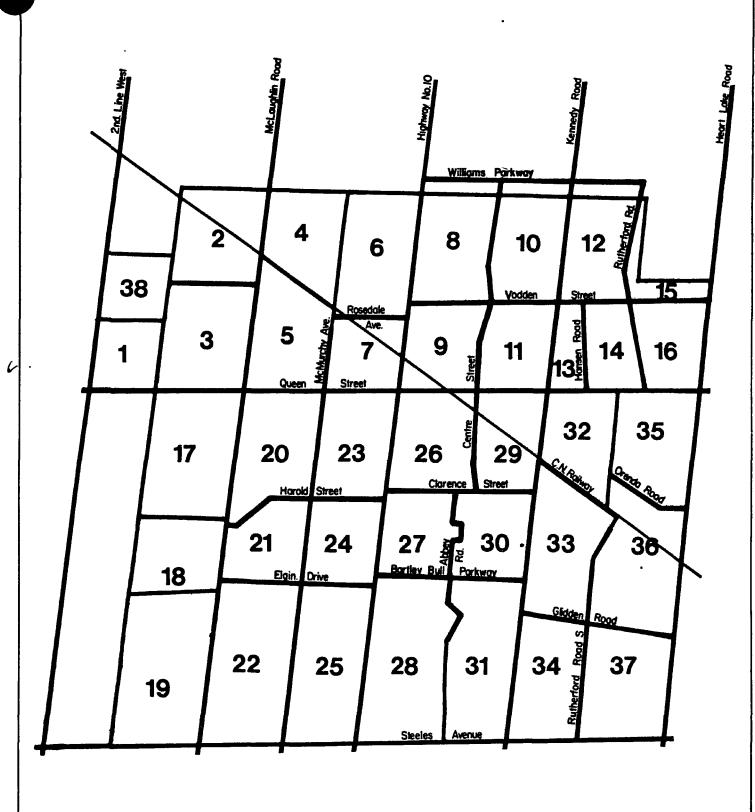
1987.

KENNETH G. WHILLANS - MAYOR

LEONARD J. MIKULIC







Schedule A Key Plan BY-LAW 200-82

By-Law\_45-87\_Schedule

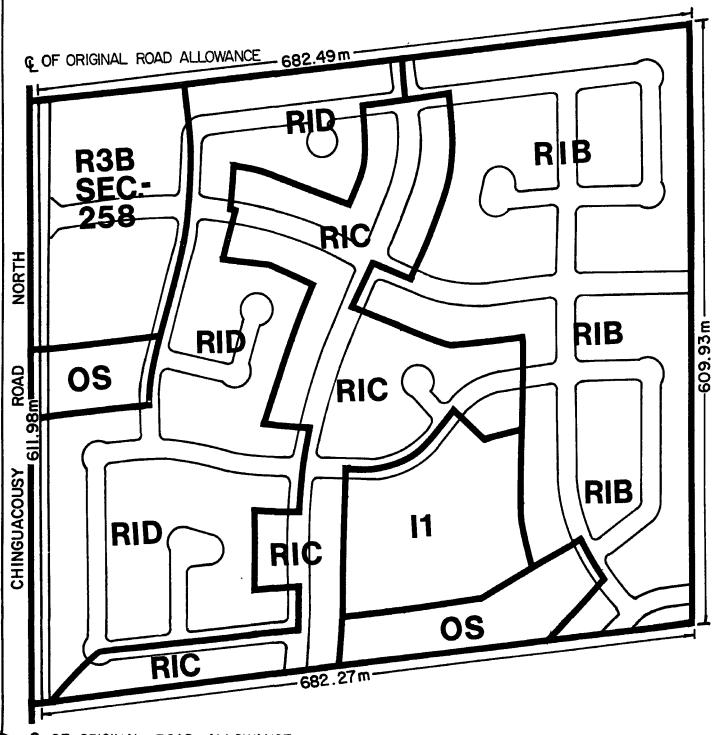


В

## **CITY OF BRAMPTON**

Planning and Development

Date: 86 O4 O3 Drawn by: K.L. File no. C2W7.1 Map no.41-7F



& OF ORIGINAL ROAD ALLOWANCE

Schedule A Sheet 38 BY-LAW 200-82

By-Law\_45-87 Schedule C



**CITY OF BRAMPTON**Planning and Development

Date: 86 04 03 Drawn by: K.L. File no. C2W7.I Map no.41-7E

IN THE MATTER OF the Planning Act, 1983, section 34;

AND IN THE MATTER OF the City of Brampton By-law 45-87.

## DECLARATION

I, LEONARD J. MIKULICH, of the City of Brampton, in the Region of Peel, DO SOLEMNLY DECLARE THAT:

- I am the Clerk of The Corporation of the City of Brampton and as such have knowledge of the matters herein declared.
- 2. By-law 45-87 was passed by the Council of the Corporation of the City of Brampton at its meeting held on February, 23rd, 1987.
- 3. Written notice of By-law 45-87 as required by section 34 (17) of the Planning Act, 1983 was given on March 10th, 1987, in the manner and in the form and to the persons and agencies prescribed by the Planning Act, 1983.
- 4. No notice of appeal under section 34(18) of the <u>Planning Act</u>, 1983 has been filed with me to the date of this declaration.

DECLARED before me at the City of )

Brampton in the Region of Peel

this 31st day of March, 1987

A commissioner, etc.

ROBERT D. TUFTS, Commissioner, etc., Judicial District of Pesl, for The Corporation of the City of Brampton. Expires May 25th, 1988.