











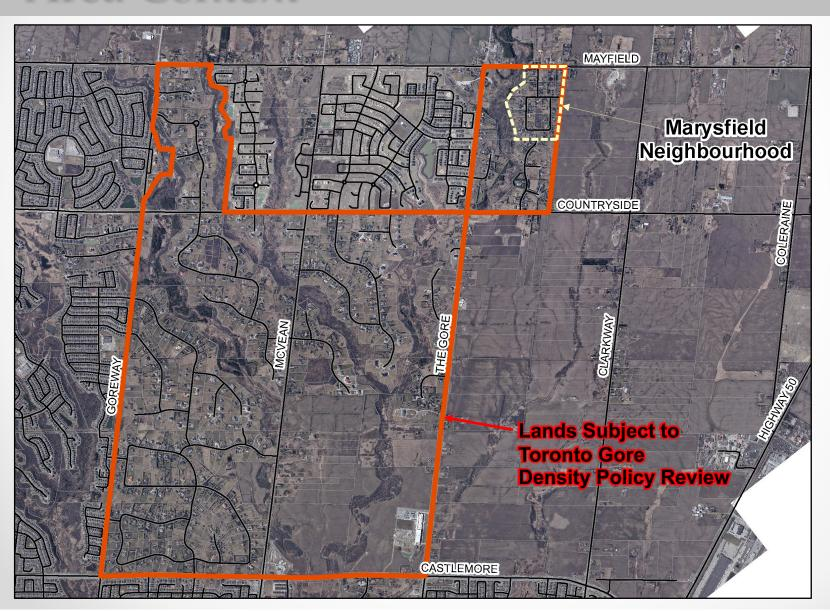
Marysfield Neighbourhood Review

Brampton City Council July 10, 2019





Area Context





Area Context



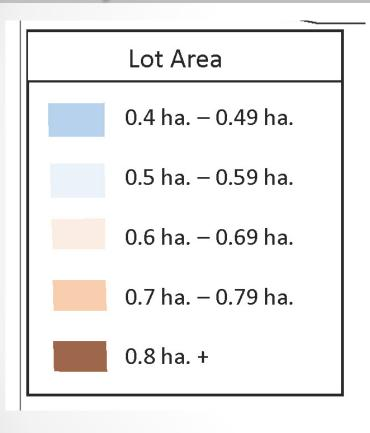


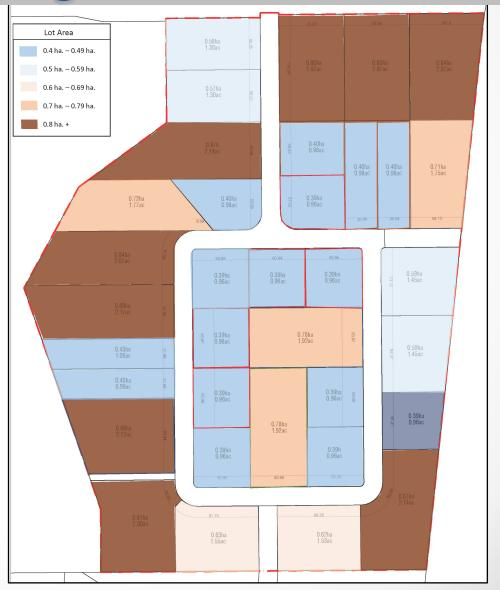
Genesis of Study

- November 2011: City Council directed staff to undertake a policy review with respect to severances in the Estate Residential Area in the Marysfield Neighbourhood.
- As a result, the City initiated a focused review of the Marysfield neighbourhood.
- The purpose of the detailed review of Marysfield is to:
 - examine the character defining elements of the Marysfield community
 - identify how these elements can be protected;
 - recommend a policy framework in the Official Plan; and
 - recommend amendments to the Zoning By-law.



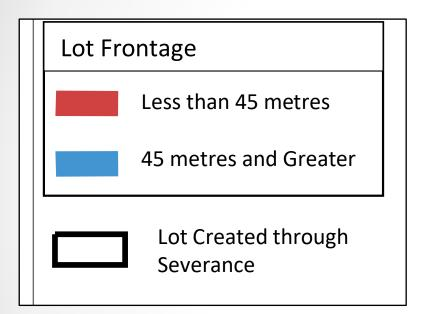
Marysfield – Existing Lot Area

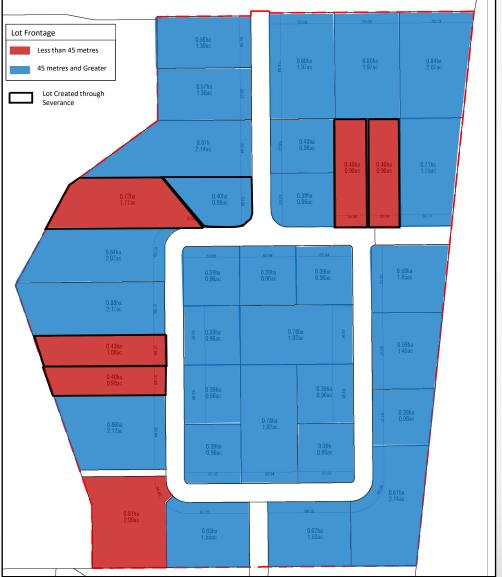






Marysfield – Existing Lot Frontage







Proposed Policy Recommendations

- I. Identify"Residential Character Areas" in Official Plan
 - To recognize unique characteristics
- 2. Identify Marysfield as a "Residential Character Area"
 - Character statement for Marysfield
- 3. Identify Criteria for Severances in Marysfield
 - To permit severances only:
 - 1. If adherence to min. lot size and lot frontage requirements are met; and
 - 2. Where adherence to "Residential Character Area" policies can be achieved
- 4. Require a Future Cultural Heritage Landscape Study





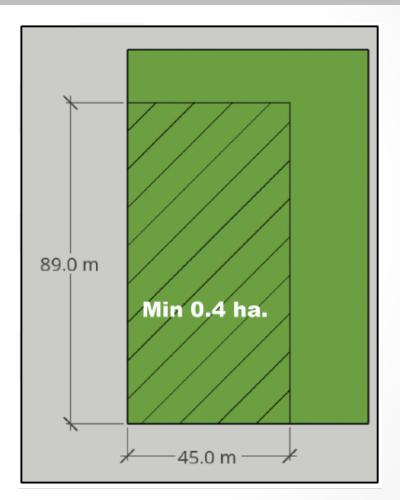
Zoning By-law Requirements and Restrictions	Existing (RE2)	Proposed (RE2 - Special Section)
Minimum Lot Area	0.8 hectares (2.0 acres)	0.4 hectares (1.0 acre)
Minimum Lot Width	45.0 metres	45.0 metres
Minimum Lot Depth	No requirement	No requirement
Minimum Front Yard Depth	12 meters	12 metres
Maximum Front Yard Depth	No requirement	20 metres
Minimum Interior Side Yard Width	7.5 metres	7.5 metres
Minimum Exterior Side Yard Width	7.5 metres	7.5 metres
Minimum Dwelling Separation	No requirement	15 metres
Minimum Rear Yard Depth	15 metres	15 metres
Maximum Building Height	10.6 metres	10.6 metres
Minimum Ground Floor Area for Main Building	One storey: 170 m ² More than one storey: 115 m ²	One storey: 170 m² More than one storey: 115 m²
Maximum Lot Coverage	No requirement	10%, excluding accessory structures
Minimum Landscaped Open Space	70% of the front yard	70% of the front yard, of which 75% must be permeable
Driveway Width	Min 3 metres; Max 50% of lot width (as long as min. landscaping requirements are met).	Min 3 metres; Max 50% of lot width (as long as min. landscaping requirements are met). Max 6 metres from the street edge to a point 10 metres from the street edge.





Minimum Lot Area

Identify a minimum lot area of **0.4 hectares (1.0 acre)** for new lots






Maximum Lot Coverage

Maximum 10% of a lot may be occupied by a dwelling.

This represents the footprint of a dwelling a property (i.e. the first floor of a house)

Permitted accessory buildings (garage, shed) are excluded from this requirement.

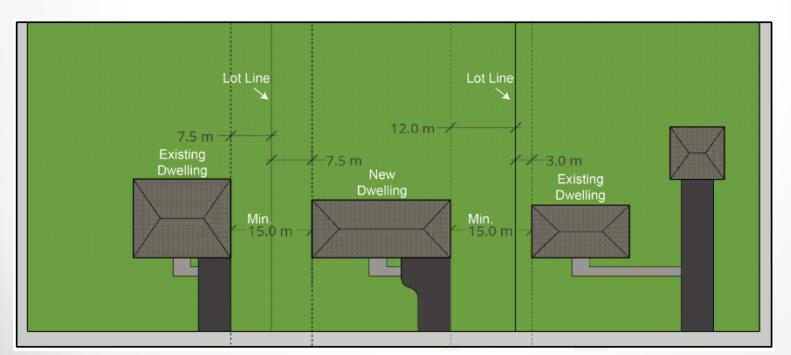






Minimum Dwelling Separation

Minimum separation distance between dwellings of 15 metres (49.2 feet)

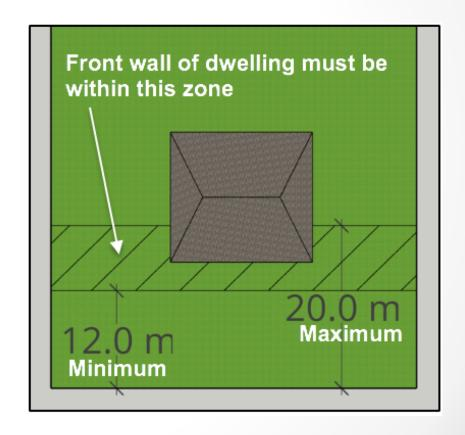






Maximum Front Yard Depth

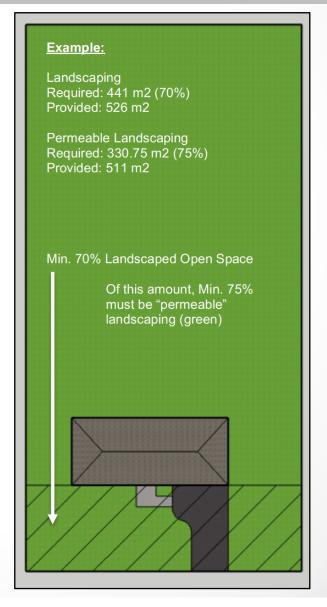
Identify a maximum required front yard depth of **20 metres (65.6 feet)** to ensure compatibility between dwellings





Minimum Front Yard Landscaping

Identify a minimum amount of "permeable" landscaping in the front yard (75% of minimum required landscaping)







Driveway Width

Maximum driveway width of 6 metres (20 feet) from the street edge to a point 10 metres from the street edge

